# U.S. DEPARTMENT OF HOMELAND SECURITY Federal Emergency Management Agency National Flood Insurance Program

OMB No. 1660-0008 Expiration Date: November 30, 2018

# **ELEVATION CERTIFICATE**

Important: Follow the instructions on pages 1-9.

Copy all pages of this Elevation Certificate and all attachments for (1) community official, (2) insurance agent/company, and (3) building owner.

SECTION A – PROPERTY INFO	FOR INSUF	RANCE COMPANY USE				
A1. Building Owner's Name CHRISTOPHER JAMES MCCORMICK AND ELIZABETH M	Policy Num	ber:				
A2. Building Street Address (including Apt., Unit, Suite, and Box No. #669 HALYARD LN	Company N	AIC Number:				
City State			ZIP Code			
LONGBOAT KEY	Florida		34228			
A3. Property Description (Lot and Block Numbers, Tax Parcel Number, Legal Description, etc.)  LOT 1, BLOCK "B", COUNTRY CLUB SHORES, UNIT 4						
A4. Building Use (e.g., Residential, Non-Residential, Addition, Accessory, etc.) RESIDENTIAL						
A5. Latitude/Longitude: Lat. 27.347530 Lon	g82.597372	Horizont	al Datum: NAD 1	927 X NAD 1983		
A6. Attach at least 2 photographs of the building if the Cert	ificate is being u	sed to obtain floor	d insurance.			
A7. Building Diagram Number 1B						
A8. For a building with a crawlspace or enclosure(s):						
a) Square footage of crawlspace or enclosure(s)	189	sq ft				
b) Number of permanent flood openings in the crawlspa	ace or enclosure	(s) within 1.0 foot	above adjacent gra	ade <b>2</b>		
c) Total net area of flood openings in A8.b	<b>400</b> sq in					
d) Engineered flood openings?  Yes No						
A9. For a building with an attached garage:						
a) Square footage of attached garage	943 sq ft			4		
b) Number of permanent flood openings in the attached	d garage within 1	.0 foot above adja	acent grade 5			
c) Total net area of flood openings in A9.b 1000 sq in						
d) Engineered flood openings?   X Yes   No						
a) Engineered mood openinger [2] 165						
SECTION B - FLOOD INSURANCE RATE MAP (FIRM) INFORMATION						
B1. NFIP Community Name & Community Number LONGBOAT KEY-125126	B2. County N	Name		B3. State		
Number Date E	FIRM Panel Effective/	B8. Flood Zone(s)	B9. Base Flood E (Zone AO, use	levation(s) e Base Flood Depth)		
I	Revised Date 4-2016	AE	10'	~ ~		
B10. Indicate the source of the Base Flood Elevation (BFE) data or base flood depth entered in Item B9:						
☐ FIS Profile ☒ FIRM ☐ Community Determined ☐ Other/Source:						
B11. Indicate elevation datum used for BFE in Item B9: NGVD 1929 NAVD 1988 Other/Source:						
B12. Is the building located in a Coastal Barrier Resources System (CBRS) area or Otherwise Protected Area (OPA)? Yes X No						
Designation Date: CBRS OPA						
RECEIVED						

### **ELEVATION CERTIFICATE**

OMB No. 1660-0008 Expiration Date: November 30, 2018

IMPORTANT: In these spaces, copy the correspondi	ng information from	Section A.	FOR INSURAN	CE COMPANY USE	
Building Street Address (including Apt., Unit, Suite, and/or Bldg. No.) or P.O. Route and Box No. #669 HALYARD LN			Policy Number:		
City State ZIP Code LONGBOAT KEY Florida 34228			Company NAIC Number		
SECTION C - BUILDING I	LEVATION INFORM	IATION (SURVEY R	EQUIRED)		
C1. Building elevations are based on: Construct  *A new Elevation Certificate will be required wher  C2. Elevations – Zones A1–A30, AE, AH, A (with BFE Complete Items C2.a–h below according to the benchmark Utilized: BM 29  Indicate elevation datum used for the elevations i  NGVD 1929 X NAVD 1988 Other Datum used for building elevations must be the second in the construction of the c	construction of the but it.  E), VE, V1–V30, V (with uilding diagram specific vertical Datum items a) through h) ber/Source:	n BFE), AR, AR/A, AR/ ed in Item A7. In Puerl im: NVGD 29 elow.	/AE, AR/A1–A30,	AR/AH, AR/AO. r meters.	
Datum used for building elevations must be the si	anic as that asca for th	o bi L.	and the second s	easurement used.	
<ul> <li>a) Top of bottom floor (including basement, craw</li> </ul>	Ispace, or enclosure flo	oor)	11.10 × feet	meters	
b) Top of the next higher floor		S <del></del>	N/A X feet	meters	
c) Bottom of the lowest horizontal structural men	ber (V Zones only)		N/A ⋉ feet	meters	
d) Attached garage (top of slab)			7.30 <b>⋉</b> feet	meters	
<ul> <li>e) Lowest elevation of machinery or equipment s (Describe type of equipment and location in C</li> </ul>			11.10 X feet	meters	
f) Lowest adjacent (finished) grade next to build	ng (LAG)	Section of the Control of the Contro	7.30 × feet	meters	
g) Highest adjacent (finished) grade next to build	ing (HAG)	-	7.70		
<ul> <li>h) Lowest adjacent grade at lowest elevation of o structural support</li> </ul>	leck or stairs, including		6.50 × feet	meters	
SECTION D - SURVEYO	R, ENGINEER, OR A	RCHITECT CERTIF	ICATION		
This certification is to be signed and sealed by a land surveyor, engineer, or architect authorized by law to certify elevation information. I certify that the information on this Certificate represents my best efforts to interpret the data available. I understand that any false statement may be punishable by fine or imprisonment under 18 U.S. Code, Section 1001.					
Were latitude and longitude in Section A provided by a	licensed land surveyo	r? ∐Yes ⊠No	Check he	re if attachments.	
Certifier's Name	License Number		112	The state of the s	
LELAND E. BEDWELL	PSM 5884		300		
Title REGISTERED SURVEYOR			TO TOPE	SE NUMBER	
Company Name LELAND E. BEDWELL SURVEYING, INC.	<del></del>	,	FATEUR STATES	ONIC AMBOUSED ELEM	
Address 3423 55TH DRIVE EAST			1857	0 1 1 000	
City BRADENTON	State Florida	ZIP Code 34203	04-2	4-2017	
Signature Pelant Dedwell	Date 04-24-2017	Telephone (941) 753-9994	Ext. NA		
Copy all pages of this Elevation Certificate and all attachments for (1) community official, (2) insurance agent/company, and (3) building owner.					
Comments (including type of equipment and location,	per C2(e), if applicable				
LATITUDE LONGITUDE WAS PROVIDED BY GOOGLE EARTH ADDRESS LOCATOR NOTE; THE GARAGE FORMULA WOULD BE 943/200= MINIMUM 4.71 VENTS, THERE ARE DESIGNED 5 SMART VENTS = 1000 SQ. IN., OF BUILDING COVERAGE/ THE FOYER FORMULA WOULD BE 189 /200= MINIMUM 0.94 VENTS, THERE ARE DESIGNED 2 SMART VENTS = 400 SQ. IN., OF BUILDING COVERAGE/ EQUIPMENT SERVICING THE BUILDING BEING A A/C SEE ATTACHED PHOTOS, FOYER = 8.6' CONTRACTOR TO PROVIDE TWO COPIES OF THE ICC-ES EVALUATION REPORT FOR THE SMART VENTS [SEE PHOTOS] ROOF PEAK ELEVATION = 41.9 FEET					
		MA	Y 0 3 2017		

### **ELEVATION CERTIFICATE**

OMB No. 1660-0008 Expiration Date: November 30, 2018

IMPORTANT: In these spaces, copy the corresponding	FOR INSURANCE COMPANY USE				
Building Street Address (including Apt., Unit, Suite, and/ #669 HALYARD LN	or Bldg. No.) or P.O. Ro	ute and Box No.	Policy Number:		
	tate ZIF lorida 342	Code 228	Company NAIC Number		
SECTION E – BUILDING ELEVATION INFORMATION (SURVEY NOT REQUIRED) FOR ZONE AO AND ZONE A (WITHOUT BFE)					
For Zones AO and A (without BFE), complete Items E1–E5. If the Certificate is intended to support a LOMA or LOMR-F request, complete Sections A, B,and C. For Items E1–E4, use natural grade, if available. Check the measurement used. In Puerto Rico only, enter meters.					
E1. Provide elevation information for the following and check the appropriate boxes to show whether the elevation is above or below the highest adjacent grade (HAG) and the lowest adjacent grade (LAG).					
a) Top of bottom floor (including basement, crawlspace, or enclosure) is     b) Top of bottom floor (including basement,	N/A	☐ feet ☐ meter	s above or below the HAG.		
crawlspace, or enclosure) is	N/A	feet meter			
E2. For Building Diagrams 6–9 with permanent flood op the next higher floor (elevation C2.b in	enings provided in Secti N/A				
the diagrams) of the building is  E3. Attached garage (top of slab) is	N/A	☐ feet ☐ meter			
E4. Top of platform of machinery and/or equipment servicing the building is	N/A	☐ feet ☐ meter			
E5. Zone AO only: If no flood depth number is available	, is the top of the bottom	floor elevated in ac			
SECTION F - PROPERTY OWN	ER (OR OWNER'S REP	RESENTATIVE) CE	RTIFICATION		
The property owner or owner's authorized representative community-issued BFE) or Zone AO must sign here. The	e who completes Sections statements in Sections	s A, B, and E for Zo A, B, and E are con	ne A (without a FEMA-issued or rect to the best of my knowledge.		
Property Owner or Owner's Authorized Representative's N/A	Name	-			
Address N/A	City N/A	Sta	ate ZIP Code N/A		
Signature	Date	Te	lephone		
Comments					
		R	ECEIVED		
			MAY 0 3 2017		
			N OF LONGBOAT KEY ing, Zening and Building		
			☐ Check here if attachments.		

## **ELEVATION CERTIFICATE**

OMB No. 1660-0008 Expiration Date: November 30, 2018

IMPORTANT: In these spaces, copy the corre	FOR INSURANCE COMPANY USE				
Building Street Address (including Apt., Unit, St	No. Policy Number:				
#669 HALYARD LN	Company NAIC Number				
City LONGBOAT KEY	State Florida	ZIP Code 34228	Company NAIC Number		
		NFORMATION (OPTIO	ONAL)		
The local official who is authorized by law or ordinance to administer the community's floodplain management ordinance can complete Sections A, B, C (or E), and G of this Elevation Certificate. Complete the applicable item(s) and sign below. Check the measurement used in Items G8–G10. In Puerto Rico only, enter meters.					
G1. The information in Section C was taken from other documentation that has been signed and sealed by a licensed surveyor, engineer, or architect who is authorized by law to certify elevation information. (Indicate the source and date of the elevation data in the Comments area below.)					
G2. A community official completed Section Zone AO.	ion E for a building loca	ated in Zone A (without	t a FEMA-issued or community-issued BFE)		
G3.	-G10) is provided for co	ommunity floodplain ma	anagement purposes.		
G4. Permit Number	G5. Date Permit Iss	ued	G6. Date Certificate of Compliance/Occupancy Issued		
G7. This permit has been issued for:	New Construction	] Substantial Improver	nent		
G8. Elevation of as-built lowest floor (including of the building:	g basement)		☐ feet ☐ meters Datum		
G9. BFE or (in Zone AO) depth of flooding at	the building site:		feet meters Datum		
G10. Community's design flood elevation:			feet meters Datum		
Local Official's Name		Title			
Community Name		Telephone			
Signature		Date			
Comments (including type of equipment and loc	cation, per C2(e), if app	olicable)			
RECEIVED					
MAY 0 3 2017					
TOWN OF LONGBOAT KEY Planning, Zoning and Building					
			☐ Check here if attachments		

#### **BUILDING PHOTOGRAPHS**

See Instructions for Item A6.


OMB No. 1660-0008

**ELEVATION CERTIFICATE** 

Expiration Date: November 30, 2018

IMPORTANT: In these spaces, copy the corresponding information from Section A.			FOR INSURANCE COMPANY USE
Building Street Address (including Apt., Unit, Suite, and/or Bldg. No.) or P.O. Route and Box No. #669 HALYARD LN			Policy Number:
City LONGBOAT KEY	State Florida	ZIP Code 34228	Company NAIC Number

If using the Elevation Certificate to obtain NFIP flood insurance, affix at least 2 building photographs below according to the instructions for Item A6. Identify all photographs with date taken; "Front View" and "Rear View"; and, if required, "Right Side View" and "Left Side View." When applicable, photographs must show the foundation with representative examples of the flood openings or vents, as indicated in Section A8. If submitting more photographs than will fit on this page, use the Continuation Page.






Photo One

Photo One Caption







RECEIVED

MAY 03 2017

Photo Two Caption

Photo Two

Clear Photo Two

#### **BUILDING PHOTOGRAPHS**

#### **ELEVATION CERTIFICATE**

**Continuation Page** 

OMB No. 1660-0008

Expiration Date: November 30, 2018

IMPORTANT: In these spaces, copy the correspondent	FOR INSURANCE COMPANY USE		
Building Street Address (including Apt., Unit, Suite, and/or Bldg. No.) or P.O. Route and Box No. #669 HALYARD LN			Policy Number:
City LONGBOAT KEY	State Florida	ZIP Code 34228	Company NAIC Number

If submitting more photographs than will fit on the preceding page, affix the additional photographs below. Identify all photographs with: date taken; "Front View" and "Rear View"; and, if required, "Right Side View" and "Left Side View." When applicable, photographs must show the foundation with representative examples of the flood openings or vents, as indicated in Section A8.





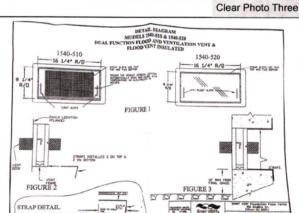




Photo Three

Photo Three Caption





RECEIVED

MAY 0 3 2017

FOWN OF LONGBOAT KEY

**Photo Four Caption** 

Clear Photo Four

Photo Four