## U.S. DEPARTMENT OF HOMELAND SECURITY

## **ELEVATION CERTIFICATE**

OMB No. 1660-0008 Expires February 28, 2009

Federal Emergency Management Agency National Frood Insurance Program

Important: Read the instructions on pages 1-8.

A1 Building Owner's N	Jame William M an		TION A - PROPERT	Y INFORMA	TION	For Insurance Company Use:	
A1. Building Owner's Name William M. and Dolores Fogel						Policy Number	
. Building Street Address (including Apt., Unit, Suite, and/or Bldg. No.) or P.O. Route and Box No. o10 Bowsprit Lane						Company NAIC Number	
City Longboat Key	State FL ZIP Code3	34228				7,87,797	
A3. Property Description Lot 2, Block E, Country			Number, Legal Descripti G,H,J,K & L	on, etc.)			
A5. Latitude/Longitude A6. Attach at least 2 pt A7. Building Diagram N A8. For a building wit a) Square foota b) No. of perma enclosure(s)	E: Lat. 27°20'53.2"N L hotographs of the bui Number_7 th a crawl space or en ge of crawl space or nent flood openings i walls within 1.0 foot a	ong. 82°35'57.8"W Ilding if the Certification closure(s), provide enclosure(s) In the crawl space of above adjacent grade	905 sq ft r de 4	n flood insurar  A9. For a buil  a) Squa  b) No. o  walls with	ding with an attac re footage of attac f permanent flood in 1.0 foot above	ched garage, provide: ched garage N/A sq ft openings in the attached garage adjacent grade N/A	
c) Total net are	a of flood openings in	A8.b	973 sq in	c) Total	net area of flood	openings in A9.b N/A sq in	
	SECT	TION B - FLOOD	INSURANCE RATE	MAP (FIRM)	INFORMATIO	N	
			atomic Company		E HURRES CALL	. derogetif test (1920 tekkir u.f.z.)	
B1. NFIP Community N Town of Longboat		umber	B2. County Name Sarasota County		er me ye	B3. State FL	
B4. Map/Panel Number	B5. Suffix	B6. FIRM Index Date 05-18-92	B7. FIRM P Effective/Revis 08-15-8	ed Date	B8. Flood Zone(s) A13	B9. Base Flood Elevation(s) (Zone AO, use base flood depth)	
310. Indicate the source	of the Base Flood F	levation (REE) data	or hase flood depth ant	orod in Itom P		<u> </u>	
1. Building elevations a	are based on:	☐ Construction Dra	ELEVATION INFORI	Iding Under Co		RED)  Market Construction	
2. Elevations – Zones		with BFE), VE, V1-V	on of the building is com 30, V (with BFE), AR, A		R/A1-A30, AR/AI	H, AR/AO. Complete Items C2.a-g	
	SEE COMMENTS		NGVD 1929				
Conversion/Comme	nts NO CONVERSION	ON ·		01			
					eck the measurer		
<ul><li>b) Top of bottom floor (</li><li>b) Top of the next</li></ul>	including basement,	crawl space, or encl			meters (Puer		
	west horizontal struc	tural member (V Zo	12.0 ones only) N/A.		meters (Puer		
d) Attached garag	e (top of slab)	metros forias	<u>N/A</u>		meters (Puer		
	n of machinery or equor equipment in Comi		ne building 11.9		meters (Puer		
	t (finished) grade (LA		DEGE	⊠ feet	meters (Puer	to Pice colu)	
	nt (finished) grade (H		10.6	⊠ feet	meters (Puer	to Rico only)	
	SECTIO	N D - SURVEYO	R, ENGINEER, OR	BCHITECT	CERTIFICATIO	M	
This certification is to be information. I certify tha I understand that any fact	signed and sealed b	y a land surveyor, e	engineer, or architect au	thorized by lav	v to certify elevati	on .	
	_		Planning,	ro old: oodo,	Occilon 1001.		
	ents are provided on	back of form.				PLACE	
☐ Check here if comm	ents are provided on	back of form.	License	e Number 173	5	Ses Thills	
○ertifier's Name	LEO MILLS		Licensone LEO MILLS & ASSO			LAGE THUIS HERE PLS 1735	
Certifier's Name	LEO MILLS SURVEYOR & MAPI		ne LEO MILLS & ASSO	CIATES, INC.		P.L.S. 1735	

IMPORTANT: In these spaces	conv the company and the last	Man from Cardley A	1894D	
IMPORTANT: In these spaces, of Building Street Address (including Apt 610 Bowsprit Lane			1000000	or Insurance Company Use. blidy Number
City Longboat Key StateFLZIP Code 3	4228		G	ompany NAIC Number
SECTION	N D - SURVEYOR, ENGINEER, O	R ARCHITECT CERTIFICAT	ION (CONTIN	(UED)
Copy both sides of this Elevation Certi				<u></u>
Comments C2: Benchmark used: DNR			- North Colonia - Colonia	D 1929.
NOTE: Lowest level is parking, storage	e, entry and stairs. Elevation = 8.6 feet	t. First Living Level elevation is 1:	2.0 feet,	
Second Living Level elevation is 27.6 f	feet, all NGVD 1929. C2(e) is water he	eater in ground floor parking area	•	
Signature A MI 74		Date 12-18-08		****
SECTION E - BUILDING FLE	VATION INFORMATION (SURVE	Y NOT REQUIRED) FOR 70	ONE AO AND	Check here if attachments
<ul> <li>b) Top of bottom floor (including</li> <li>E2. For Building Diagrams 6-8 with p (elevation C2.b in the diagrams)</li> <li>E3. Attached garage (top of slab) is</li> <li>E4. Top of platform of machinery and</li> <li>E5. Zone AO only: If no flood depth</li> </ul>	grade, if available. Check the measure the following and check the appropriate acent grade (LAG).  basement, crawl space, or enclosure) basement, crawl space, or enclosure) bermanent flood openings provided in of the building is feet meters d/or equipment servicing the building is	ement used. In Puerto Rico only ate boxes to show whether the element is feet  ris feet ris feet reet reet reet reet reet reet reet	evation is above meters ☐ above meters ☐ above page 8 of Instruction below the HAGG.  ers ☐ above once with the company is above on the company	e or below the highest adjacent re or  below the HAG. re or  below the LAG. ctions), the next higher floor ctions
SECTION	F - PROPERTY OWNER (OR O	WHED'S DEDDESENTATIVE	E) OFFICION	701
The property owner or owner's authori:				
or Zone AO must sign here. The state Property Owner's or Owner's Authorize	ments in Sections A, B, and E are con	rect to the best of my knowledge.		
Address		City	State	ZIP Code
Signature		Date	Telephone	
Comments		Date	releptione	
				☐ Check here if attachments
		Y INFORMATION (OPTIONA		
The local official who is authorized by la- and G of this Elevation Certificate. Com	w or ordinance to administer the communities the applicable item(s) and sign t	nunity's floodplain management of pelow. Check the measurement of	ordinance can c used in Items G	omplete Sections A, B, C (or E), 8. and G9.
G1.   The information in Section C v	was taken from other documentation the elevation information. (Indicate the so	nat has been signed and sealed b	by a licensed su	rveyor, engineer, or architect who
	d Section E for a building located in Z			ued BFE) or Zone AO.
G3. The following information (Item G4. Permit Number	ns G4G9.) is provided for community  G5. Date Permit Issued			ce/Occupancy Issued
G4. Permit Number	G5. Date Fermit Issued	Go. Date Certifica	ite Of Compliant	ce/Occupancy issued
G7. This permit has been issued for:		ostantial Improvement		
G8. Elevation of as-built lowest floor (inc G9. BFE or (in Zone AO) depth of floodi				
G9. BFE or (In Zone AO) deptit of floodii	ng at the building site.		Try Datum	_
Local Official's Name		Title		
Community Name		Telephone		
Signature dg		Date		1330
Comments			2 8	
dg				91.
				☐ Check here if attachments


## **Building Photographs (1 of 3)**

If using the Elevation Certificate to obtain NFIP flood insurance, affix at least two building photographs below according to The instructions for Item A6. Identify all photographs with: date taken; "Front View" and "Rear View"; and, if required, "Right Side View" and "Left Side View." If submitting more photographs than will fit on this page, use the Continuation Page, following.

#1 Front view



#2 Rear view



Leo Mills Date 12-18-08 P.L.S. 1735 **Building Photographs (2 of 3)** 

Building Street Address (including Apt., Unit, Suite, and/or Bldg. No.) or P.O. Route and Box No.

City
Longboat Key

Continuation Page

For Insurance Company Use:
Policy Number

Company NAIC Number

Company NAIC Number

If submitting more photographs than will fit on the preceding page, affix the additional photographs below. Identify all photographs With: date taken; "Front View" and "Rear View"; and, if required, "Right Side View" and "Left Side View".

#3 Left View



#4 Right View (Looking from rear to front)



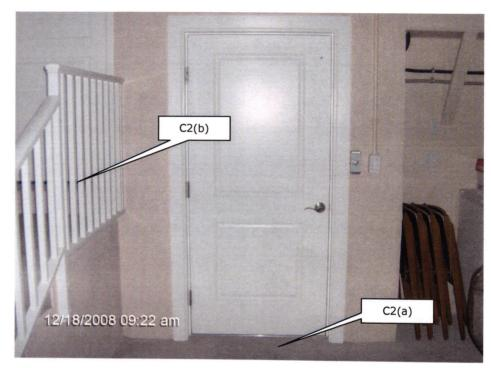
Leo Mills Date 12-18-08
P.L.S. 1735

## **Building Photographs (3 of 3)**

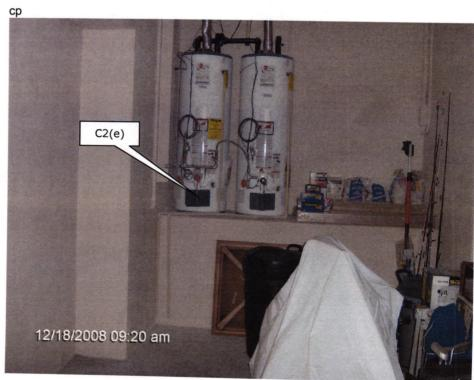
| State | Company NAIC Number | Company NAIC

If submitting more photographs than will fit on the preceding page, affix the additional photographs below. Identify all photographs With: date taken; "Front View" and "Rear View"; and, if required, "Right Side View" and "Left Side View".

#5 View of lower floor entry



#6 View of 2<sup>nd</sup> floor entry



Leo Mills Date 12-18-08 P.L.S. 1735