#### U.S. DEPARTMENT OF HOMELAND SECURITY

#### **ELEVATION CERTIFICATE**

OMB No. 1660-0008 Expires February 28, 2009

Federal Emergency Management Agency

National Flood Insurance Pro	ogram	Important:	Read the i	nstructions on	pages 1-8.		
1070			TION A - PRO	PERTY INFOR	MATION		For Insurance Company Use:
A1. Building Owner's Nam	e Charles Palm	er					Policy Number
A2. Building Street Addres 5871 Gulf of Mexico Drive	s (including Apt.	Unit, Suite, and/or E	Bldg. No.) or P.	O. Route and Box	No.		Company NAIC Number
City Longboat Key Sta	ate FL ZIP Code	34228		Daniel M			
A3. Property Description (I Metes and Bounds in Section			lumber, Legal (	Description, etc.)			Se 2 42
A4. Building Use (e.g., Res A5. Latitude/Longitude: La A6. Attach at least 2 photo A7. Building Diagram Num A8. For a building with a a) Square footage of b) No. of permanent enclosure(s) wall c) Total net area of	t. 27°25'07"N Lo graphs of the bu ber_6 crawl space or e if crawl space or t flood openings s within 1.0 foot flood openings in	ng. 082°39'57"W Hor ilding if the Certificate nclosure(s), provide enclosure(s) in the crawl space or above adjacent grade n A8.b	izontal Datum: e is being used  3553sq ft  e 5 28,492 sq i	A9. For a) b) wall	NAD 192 surance. a building with Square footage No. of permane s within 1.0 foo Total net area	an attach e of attach ent flood of t above a of flood o	ned garage, provide: ned garage N/A sq ft openings in the attached garage adjacent grade N/A penings in A9.b N/A sq in
	SEC	TION B - FLOOD	INSURANCE	RATE MAP (F	RW) INFORM	MATION	No sheka asa a sa
			50.0				
B1. NFIP Community Name Town of Longboat Key		lumber	B2. County Na Manatee and	ame Sarasota Countie	<b>-</b>		33. State FL
B4. Map/Panel Number	B5. Suffix	B6. FIRM Index Date		FIRM Panel	B8. F		B9. Base Flood Elevation(s) (Zone AO, use base flood depth)
125126-0005	D	05-18-92		05-18-92	A-1	13	12
Designation Date		N C - BUILDING I	□ CBRS	□ OPA	(SURVEY R	EQUIR	ED)
below according to the beachmark UtilizedS	cate will be requi A30, AE, AH, A ( ouilding diagram EE COMMENTS	with BFE), VE, V1-V3 specified in Item A7. Vertical Datum _	on of the building 30, V (with BFE	•			☑ Finished Construction , AR/AO. Complete Items C2.a-g
Conversion/Comments	NO CONVERS	<u>ON</u>			Check the m	neasurem	ent used.
d) Attached garage (to	ner floor st horizontal structor op of slab) machinery or ed	ctural member (V Zo	nes only)	<u>19.6</u> ⊠ <u>N/A</u> ⊠ <u>7.3</u> ⊠	feet	rs (Puerto rs (Puerto rs (Puerto	o Rico only) o Rico only) o Rico only)
f) Lowest adjacent (fir	nished) grade (L	AG)			feet  meter		
g) Highest adjacent (fi	nished) grade (H	IAG)		<u>7.1</u> ⊠	feet  meter	rs (Puerto	Rico only)
	SECTIO	ON D - SURVEYO	R, ENGINEE	R, OR ARCHIT	ECT CERTIF	ICATIO	N
This certification is to be signiformation. I certify that the I understand that any false s  Check here if comments	e information on statement may b	this Certificate repres e punishable by fine	sents my best	efforts to interpret	the data availa	able.	PL 3 3513
Certifier's Name	LEO MILLS, JR			License Numbe	r 3513	27	- Alleria
Title PROFESSIONAL SUI	RVEYOR & MAF	PER Company Nan	ne LEO MILLS	& ASSOCIATES	INC.		- EDIMPI
ess 620 8 <sup>TH</sup> AVENU	E WEST	City PALMI	ETTO	State FL	ZIP Code	34221	- 4

Signature

Telephone 941-722-2460

Date 02-11-08


2-11-08

IMPORTANT: In these space	es, copy the corresponding info	ormation from Section A.	For Insurance Company Use:
	g Apt., Unit, Suite, and/or Bldg. No.) or		Policy Number
City Longboat Key StateFLZIP Co	ode 34228		Company NAIC Number
SEC	TION D - SURVEYOR, ENGINEER	R, OR ARCHITECT CERTIFIC	ATION (CONTINUED)
75 A-3144 A 805	Certificate for (1) community official, (2		
			Feet NGVD 1929. Source Benchmark
DNR monument #13 84 B12 bras	s disk in concrete sidewalk. Elevation	= 8.64 feet NGVD 1929 . C2(a) Lo	wer level includes parking
& entrance to stairs & elevator. C	22(e) A/C platform - Elevation = 7.3 fee	et NGVD 1929. Also see 5 Sheets	of photographs.
Signature		Date 02-11-08	☑ Check here if attachments
SECTION E BUILDING	ELEVATION INFORMATION (SU	RVEY NOT REQUIRED) FOR	ZONE AO AND ZONE A (WITHOUT BFE)
and C. For Items E1-E4, use nat E1. Provide elevation informatic grade (HAG) and the lowes a) Top of bottom floor (inclu- b) Top of bottom floor (inclu- E2. For Building Diagrams 6-8 (elevation C2.b in the diagr E3. Attached garage (top of sla E4. Top of platform of machine E5. Zone AO only: If no flood of ordinance?	tural grade, if available. Check the meet on for the following and check the approxit adjacent grade (LAG).  Iding basement, crawl space, or enclose iding basement, crawl space, or enclose with permanent flood openings provide ams) of the building is	asurement used. In Puerto Rico or opriate boxes to show whether the sure) is feet [sure) is feet [sure] feet [sure] had in Section A Items 8 and/or 9 (sure feet [sure] had bove or geters [sure] above or geters [sure] feet [sure] feet [sure] had bottom floor elevated in according to the bottom floor elevated in according to the sure feet [sure] had bottom floor elevated in according to the sure feet [sure] had bottom floor elevated in according to the sure feet [sure] had bottom floor elevated in according to the sure feet [sure] had bottom floor elevated in according to the sure feet [sure] had bottom floor elevated in according to the sure feet [sure] had been sure	meters  above or below the highest adjacent  meters  below the HAG. meters  below the LAG. ee page 8 of Instructions), the next higher floor below the HAG. HAG. meters  below the HAG. HAG. meters  below the HAG. dance with the community's floodplain management ion G.  IVE) CERTIFICATION  (without a FEMA-issued or community-issued BFE)
or Zone AO must sign here. The Property Owner's or Owner's Aut	statements in Sections A, B, and E an horized Representative's Name	e correct to the best of my knowled	lge.
Address		City	State ZIP Code
Signature		Date	Telephone
Comments			
	SECTION G - COMMI	JNITY INFORMATION (OPTIC	☐ Check here if attachments
and G of this Elevation Certificate.  G1.	Complete the applicable item(s) and son C was taken from other documentate ertify elevation information. (Indicate the	sign below. Check the measureme ion that has been signed and seal the source and date of the elevation I in Zone A (without a FEMA-issued	ed by a licensed surveyor, engineer, or architect who a data in the Comments area below.) d or community-issued BFE) or Zone AO.
G4. Permit Number	G5. Date Permit Issued	G6. Date Certif	ficate Of Compliance/Occupancy Issued
G7. This permit has been issued for G8. Elevation of as-built lowest floo G9. BFE or (in Zone AO) depth of f	or (including basement) of the building		s (PR) Datum s (PR) Datum
Local Official's Name		Title	4 =
Community Name		Telephone	in the contraction of
Signature	16	Date	
Comments dg			i i i i i i i i i i i i i i i i i i i
21.3			☐ Check here if attachments
	006		Replaces all previous editions

# **Building Photographs (Page 1 of 4)**

If using the Elevation Certificate to obtain NFIP flood insurance, affix at least two building photographs below according to The instructions for Item A6. Identify all photographs with: date taken; "Front View" and "Rear View"; and, if required, "Right Side View" and "Left Side View." If submitting more photographs than will fit on this page, use the Continuation Page, following.

#1 Front View



#2 Rear View




# **Building Photographs (Page 2 of 4)**

F	b# C-4893	Continuation Page	For Insurance Company Use:		
	Building Street Address (including Apt., Unit, Suite, a 5871 Gulf of Mexico Drive	ding Street Address (including Apt., Unit, Suite, and/or Bldg. No.) or P.O. Route and Box No. I Gulf of Mexico Drive			
	City Longboat Key	State Florida	Zip 34228	Company NAIC Number	

If submitting more photographs than will fit on the preceding page, affix the additional photographs below. Identify all photographs With: date taken; "Front View" and "Rear View"; and, if required, "Right Side View" and "Left Side View".

#3 Left Side View A/C and Pool Equipment



#4

Right Side View

SW CORNER OF HOUSE South Side



## **Building Photographs (Page 4 of 4)**


	Job# C-4893		Continuation Page		For Insurance Company Use:
1	building Street Address 5871 Gulf of Mexico Dr	ing Street Address (including Apt., Unit, Suite, and/or Bldg. No.) or P.O. Route and Box No. Gulf of Mexico Drive			
	City Longboat Key		State Florida	Zip 34228	Company NAIC Number

If submitting more photographs than will fit on the preceding page, affix the additional photographs below. Identify all photographs With: date taken; "Front View" and "Rear View"; and, if required, "Right Side View" and "Left Side View".

#7 Left Side View North Garage North side has two flood openings

C(f)

#8 Rear View of Covered Walkway between Guest House and Main Residence




## **Building Photographs (Page 3 of 4)**

[	pb# C-4893	Continuation Page			For Insurance Company Use:
	Building Street Address (including Apt., Unit, Suite, and/or Bldg. No.) or P.O. Route and Box No. 5871 Gulf of Mexico Drive				Policy Number
	City Longboat Key		State Florida	Zip 34228	Company NAIC Number

If submitting more photographs than will fit on the preceding page, affix the additional photographs below. Identify all photographs With: date taken; "Front View" and "Rear View"; and, if required, "Right Side View" and "Left Side View".

#5 Close up view of ground floor entrance



#6 Ground floor entrance

