U.S. DEPARTMENT OF HOMELAND SECURITY Federal Emergency Management Agency National Flood Insurance Program

OMB No. 1660-0008 Expiration Date: November 30, 2018

ELEVATION CERTIFICATE

Important: Follow the instructions on pages 1-9.

Copy all pages of this Elevation Certificate and all attachments for (1) community official, (2) insurance agent/company, and (3) building owner.

SECTION A - PROPERTY INFORMATION					FOR INSURANCE COMPANY US			
A1. Building Owner's Name 33418 Egypt Crossing LLC By James J. Cardi FN 92080653				Policy Nur				
A2. Building Street Address (including Apt., Suite, and/or Bldg. No.) or P. O. Route or Box No.								
581 Wedge Lane					Company	NAIC Number:		
City	State				ZIP Code			
Longboat Key	Longboat Key FL				34228			
A3. Property Description (Lot and Block Numbers, Tax Parcel Number, Legal Description, etc.) Sarasota PID 0009070027								
A4. Building Use	A4. Building Use (e.g., Residential, Non-Residential, Addition, Accessory, etc.) Residential							
A5. Latitude/Long	A5. Latitude/Longitude: Lat. 27°20′50′26″N . Long. 82°36′08.00″W . Horizontal Datum: NAD 1927 X NAD 1983						283	
A6. Attach at leas	t 2 photograp	ohs of the building if the	Certifi	cate is being used t			A TO TO	700
A7. Building Diagr		18		outs to bothly about	o obtain nood madia	ance.		
A8. For a building	with a crawls	space or enclosure(s):						
		space or enclosure(s)		W/A sq ft				
b) Number of	permanent fl	ood openings in the cray	wispad	(1//	vithin 1.0 foot above	adjacent or	rade ulla	
c) Total net a	ea of flood o	penings in A8.b/	Δ :	sa in		adjacent gr	N/A	
		ngs? Yes No		7. T. C.				
A9. For a building	A9. For a building with an attached garage:							
	a) Square footage of attached garage 510 sq ft							
	b) Number of permanent flood openings in the attached garage within 1.0 foot above adjacent grade c) Total net area of flood openings in A9.b 2.04 sq in ** 565 410.75							
			.04	sqin * SEE	NOTE			
d) Engineered	flood openin	gs? X Yes ☐ No)					
	SE	CTION B - FLOOD IN	SURA	NCE RATE MAP	(FIRM) INFORMA	TION		
B1. NFIP Commun				B2. County Name			B3. State	
Town of Longboat Key 125126			Sarasota			FL	¥	
B4. Map/Panel	B5. Suffix	B6. FIRM Index	B7. FI	RM Panel fective/	B8. Flood Zone(s)	B9. Bas	e Flood Elevation(s)
12115C 0126	F	Date	Re	evised Date			ne AO, use Base ` id Depth	
121130 0120	Г	11/4/2016	11/	04/2016	AE	1.00	10	
B10. Indicate the source of the Base Flood Elevation (BFE) data or base flood depth entered in Item BRECEIVED								
☐ FIS Profile ☐ Community Determined ☐ Other/Source:								
CCD 2 6 2010								
Other/Source:								
B12. Is the building located in a Coastal Barrier Resources System (CBRS) area or Otherwise Protected area (OPA) Pres X No								
Designation Date: CBRS OPA								

ELEVATION CERTIFICATE

OMB No. 1660-0008 Expiration Date: November 30, 2018

	those spaces, copy the	corresponding information from	Section A.	FOR INSURANCE COMPANY USE	
Building Street A 581 Wedge		nit, Suite, and/or Bldg. No.) or P.O. F	Route and Box No.	Policy Number:	
City Longboat Ke	у	State Z FL ▼	ZIP Code 34228	Company NAIC Number	
	SECTION C -	BUILDING ELEVATION INFORM	IATION (SURVEY RI	EQUIRED)	
C1. Building e	elevations are based on:	Construction Drawings*	Building Under Constru	iction*	
Complete	s – Zones A1–A30, AE, Al- Items C2.a–h below acco rk Utilized: <u>FLDEP</u>	H, A (with BFE), VE, V1–V30, V (with rding to the building diagram specific vertical Datu	n BFE), AR, AR/A, AR/ ed in Item A7. In Puert um: <u>NAVD 196</u>	o Rico only, enter meters.	
Indicate el	levation datum used for the	e elevations in items a) through h) be	elow.		
	NGVD 1929 NAVD 19				
Datum use	ed for building elevations r	must be the same as that used for th	e BFE.	Check the measurement used.	
a) Top of	bottom floor (including ba	sement, crawlspace, or enclosure flo	oor)	[X] feet	
b) Top of	the next higher floor		20.8		
	-	tructural member (V Zones only)	NA		
-	ed garage (top of slab)	areataran member (* Zenes emy)	8.93	X feet meters	
e) Lowest		r equipment servicing the building location in Comments)	11.22	X feet meters	
	t adjacent (finished) grade		8.7	X feet meters	
	et adjacent (finished) grade		9.2		
		-, ,	. / .		
	t adjacent grade at lowest ral support	elevation of deck or stairs, including	~/A	X feet meters	
SECTION D – SURVEYOR, ENGINEER, OR ARCHITECT CERTIFICATION					
I certify that the	on is to be signed and sealer information on this Certific	ed by a land surveyor, engineer, or a ficate represents my best efforts to in mprisonment under 18 U.S. Code, S	architect authorized by	law to certify elevation information	
I certify that the statement may Were latitude a	on is to be signed and seal the information on this Certific to be punishable by fine or it and longitude in Section A	ed by a land surveyor, engineer, or a icate represents my best efforts to in mprisonment under 18 U.S. Code, S provided by a licensed land surveyo	architect authorized by sterpret the data availa Section 1001.	law to certify elevation information	
I certify that the statement may Were latitude a	on is to be signed and seal the information on this Certific to be punishable by fine or it and longitude in Section A	ed by a land surveyor, engineer, or a icate represents my best efforts to in mprisonment under 18 U.S. Code, S provided by a licensed land surveyo License Number	architect authorized by sterpret the data availa Section 1001.	law to certify elevation information. ble. I understand that any false	
Vere latitude a Certifier's Name Robert O Drai	on is to be signed and seal the information on this Certific to be punishable by fine or it and longitude in Section A	ed by a land surveyor, engineer, or a icate represents my best efforts to in mprisonment under 18 U.S. Code, S provided by a licensed land surveyo	architect authorized by sterpret the data availa Section 1001.	law to certify elevation information. ble. I understand that any false	
Certify that the statement may Were latitude a Certifier's Name Robert O Drain Title Project Man	on is to be signed and sealed information on this Certification be punishable by fine or it and longitude in Section A leeke	ed by a land surveyor, engineer, or a icate represents my best efforts to in mprisonment under 18 U.S. Code, S provided by a licensed land surveyo License Number	architect authorized by sterpret the data availa Section 1001.	law to certify elevation information. ble. I understand that any false Check here if attachments.	
Vere latitude a Certifier's Name Robert O Dra Title Project Man Company Name	on is to be signed and sealed information on this Certification be punishable by fine or it and longitude in Section A leeke	ed by a land surveyor, engineer, or a icate represents my best efforts to in mprisonment under 18 U.S. Code, S provided by a licensed land surveyo License Number	architect authorized by sterpret the data availa Section 1001.	law to certify elevation information. ble. I understand that any false Check here if attachments.	
Vere latitude a Certifier's Name Robert O Drai Title Project Man Company Name Red Stake Sun	on is to be signed and sealed information on this Certification be punishable by fine or it and longitude in Section A leeke	ed by a land surveyor, engineer, or a icate represents my best efforts to in mprisonment under 18 U.S. Code, S provided by a licensed land surveyo License Number	architect authorized by sterpret the data availa Section 1001.	law to certify elevation information. ble. I understand that any false Check here if attachments.	
Certify that the statement may Were latitude a Certifier's Name Robert O Drail Title Project Man Company Name Red Stake Sun Address 6389 Tower L	on is to be signed and sealed information on this Certification be punishable by fine or its and longitude in Section A leading the	ed by a land surveyor, engineer, or a ficate represents my best efforts to in imprisonment under 18 U.S. Code, S provided by a licensed land surveyo License Number 5965	architect authorized by hterpret the data availa section 1001. r? X Yes No	law to certify elevation information. ble. I understand that any false Check here if attachments.	
Certify that the statement may Were latitude a Certifier's Name Robert O Drain Title Project Man Company Name Red Stake Sun Address	on is to be signed and sealed information on this Certification be punishable by fine or its and longitude in Section A leading the	ed by a land surveyor, engineer, or a ficate represents my best efforts to in imprisonment under 18 U.S. Code, S provided by a licensed land surveyor. License Number 5965	architect authorized by sterpret the data availa Section 1001.	law to certify elevation information. ble. I understand that any false Check here if attachments.	
Certify that the statement may Were latitude a Certifier's Name Robert O Drain Title Project Man Company Name Red Stake Sun Address 6389 Tower Lity Sarasota	on is to be signed and sealed information on this Certification be punishable by fine or its and longitude in Section A leading the	ed by a land surveyor, engineer, or a ficate represents my best efforts to in imprisonment under 18 U.S. Code, S provided by a licensed land surveyor. License Number 5965	architect authorized by sterpret the data availa section 1001. r? Yes No	law to certify elevation information. ble. I understand that any false Check here if attachments.	
Certify that the statement may Were latitude a Certifier's Name Robert O Drain Title Project Man Company Name Red Stake Sun Address 6389 Tower Lity Sarasota Signature	on is to be signed and sealed information on this Certific be punishable by fine or it and longitude in Section A lead to be section A	ed by a land surveyor, engineer, or a ficate represents my best efforts to in imprisonment under 18 U.S. Code, S provided by a licensed land surveyor. License Number 5965 State FL Date Z Z1 19	ZIP Code 34240 Telephone 941-923-9997	law to certify elevation information. ble. I understand that any false Check here if attachments.	
Certify that the statement may Were latitude a Certifier's Name Robert O Drain Title Project Man Company Name Red Stake Sun Address 6389 Tower Lity Sarasota Signature Copy all pages of Comments (incl Section B Flood	on is to be signed and seale information on this Certific be punishable by fine or it and longitude in Section A le la	State FL Date J Z1 1 9 nd all attachments for (1) community of a location, per C2(e), if applicable) information to be verified at local F	ZIP Code ZIP Code 34240 Telephone 941-923-9997 Difficial, (2) insurance age.	law to certify elevation information. ble. I understand that any false Check here if attachments. Place Seal Flere Rent/company, and (3) building owner.	
Certify that the statement may Were latitude a Certifier's Name Robert O Drain Title Project Man Company Name Red Stake Sun Address 6389 Tower Living Sarasota Signature Copy all pages of Comments (incl Section B Flood A5.	on is to be signed and sealed information on this Certific be punishable by fine or it and longitude in Section A leading the section A leading the section A leading type of equipment a linsurance rate map (FIRM INSURED W	State FL Date J Z1 19 nd all attachments for (1) community of the content of t	ZIP Code 34240 Telephone 941-923-9997 SE.M.A. control office	law to certify elevation information. ble. I understand that any false Check here if attachments. Place Seal Flere Seal Flere DECEIVED	
Certify that the statement may Were latitude a Certifier's Name Robert O Drain Title Project Man Company Name Red Stake Sun Address 6389 Tower Living Sarasota Signature Copy all pages of Comments (incl Section B Flood A5.	on is to be signed and sealed information on this Certificate be punishable by fine or in and longitude in Section Are like the sager level of the Elevation Certificate and insurance rate map (FIRM INSURED W.) AIR CONDITIONS	State FL Date J Z1 1 9 nd all attachments for (1) community of a location, per C2(e), if applicable) information to be verified at local F	ZIP Code 34240 Telephone 941-923-9997 official, (2) insurance age E.E.M.A. control office	law to certify elevation information. ble. I understand that any false Check here if attachments. Place Seal Flere Seal Flere DECEIVED	



ELEVATION CERTIFICATE

OMB No. 1660-0008 Expiration Date: November 30, 2018

IMPORTANT: In these spaces, copy the corresponding			FOR INSU	RANCE COMPANY USE
Building Street Address (including Apt., Unit, Suite, and/o 581 Wedge Lane	r Bldg. No.) or P.O. Ro	oute and Box No.	Policy Nun	
City Sta Longboat Key FL		Code 34228		NAIC Number
SECTION E – BUILDING ELEV FOR ZONE A	ATION INFORMATION AND ZONE A (WI	ON (SURVEY NO	T REQUIRE	D)
For Zones AO and A (without BFE), complete Items E1–E complete Sections A, B,and C. For Items E1–E4, use natural enter meters.	ural grade, if available.	Check the measu	rement used. I	n Puerto Rico only,
 E1. Provide elevation information for the following and ch the highest adjacent grade (HAG) and the lowest adjacent a) Top of bottom floor (including basement, 	eck the appropriate bo acent grade (LAG).	xes to show wheth	ner the elevation	on is above or below
crawlspace, or enclosure) is b) Top of bottom floor (including basement,		☐ feet ☐ met	ters 🗌 abov	re or Delow the HAG.
crawlspace, or enclosure) is		feet met		e or Delow the LAG.
E2. For Building Diagrams 6–9 with permanent flood oper the next higher floor (elevation C2.b in the diagrams) of the building is	nings provided in Secti	on A Items 8 and/o		s 1–2 of Instructions), e or below the HAG.
E3. Attached garage (top of slab) is	·	feet met		e or below the HAG.
E4. Top of platform of machinery and/or equipment servicing the building is		☐ feet ☐ met	ers 🗆 abov	e or below the HAG.
E5. Zone AO only: If no flood depth number is available, is floodplain management ordinance? Yes No	s the top of the bottom Unknown. The	floor elevated in a	accordance wit	
SECTION F - PROPERTY OWNER	(OR OWNER'S REP	RESENTATIVE) (ERTIFICATION	ON .
The property owner or owner's authorized representative v community-issued BFE) or Zone AO must sign here. The s	vho completes Section statements in Sections	s A, B, and E for Z A, B, and E are co	one A (withou	t a FEMA-issued or est of my knowledge.
Property Owner or Owner's Authorized Representative's N	ame			
Address	City	S	State	ZIP Code
Signature	Date	T	elephone	Land
Comments				
			Chec	k here if attachments.

ELEVATION CERTIFICATE

OMB No. 1660-0008 Expiration Date: November 30, 2018

IMPORTANT: In these spaces, copy the corre	FOR INSURANCE COMPANY USE			
Building Street Address (including Apt., Unit, Suite, and/or Bldg. No.) or P.O. Route and Box No. 581 Wedge Lane			Policy Number:	
City Longboat Key	State FL ZIP Code 3	4228	Company NAIC Number	
SECTION	ON G - COMMUNITY INFORMATION (OF	TIONAL)		
The local official who is authorized by law or ordinance to administer the community's floodplain management ordinance can complete Sections A, B, C (or E), and G of this Elevation Certificate. Complete the applicable item(s) and sign below. Check the measurement used in Items G8–G10. In Puerto Rico only, enter meters.				
G1. The information in Section C was taken from other documentation that has been signed and sealed by a licensed surveyor, engineer, or architect who is authorized by law to certify elevation information. (Indicate the source and date of the elevation data in the Comments area below.)				
G2. A community official completed Section Zone AO.	on E for a building located in Zone A (with	out a FEMA	A-issued or community-issued BFE)	
G3. The following information (Items G4-	G10) is provided for community floodplain	manageme	ent purposes.	
G4. Permit Number	G5. Date Permit Issued		Pate Certificate of compliance/Occupancy Issued	
G7. This permit has been issued for:	New Construction Substantial Improv	ement		
G8. Elevation of as-built lowest floor (including of the building:	basement)	feet [meters Datum	
G9. BFE or (in Zone AO) depth of flooding at the building site: feet meters Datum				
G10. Community's design flood elevation:				
Local Official's Name	Title			
Community Name	Telephone			
Signature	Date	,		
Comments (including type of equipment and loc	ation, per C2(e), if applicable)			
			RECEIVED	
			FEB 2 6 2019	

BUILDING PHOTOGRAPHS

ELEVATION CERTIFICATE

See Instructions for Item A6.

OMB No. 1660-0008


Expiration Date: November 30, 2018

IMPORTANT: In these spaces, copy the corresponding information from Section A.			FOR INSURANCE COMPANY USE		
Building Street Address (including 581 Wedge Lane	Apt., Unit, Suite, and/or Bldg. No	o.) or P.O. Route and Box No.	Policy Number:		
City Longboat Key	State FL	ZIP Code 34228	Company NAIC Number		

If using the Elevation Certificate to obtain NFIP flood insurance, affix at least 2 building photographs below according to the instructions for Item A6. Identify all photographs with date taken; "Front View" and "Rear View"; and, if required, "Right Side View" and "Left Side View." When applicable, photographs must show the foundation with representative examples of the flood openings or vents, as indicated in Section A8. If submitting more photographs than will fit on this page, use the Continuation Page.



Photo One Caption Front View



BUILDING PHOTOGRAPHS

ELEVATION CERTIFICATE

Continuation Page

OMB No. 1660-0008 Expiration Date: November 30, 2018

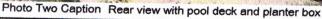
IMPORTANT: In these spaces, copy the corresponding information from Section A. FOR INSURANCE COMPANY USE Building Street Address (including Apt., Unit, Suite, and/or Bldg. No.) or P.O. Route and Box No. Policy Number: 581 Wedge Lane City Longboat Key State ZIP Code Company NAIC Number FL 34228


If submitting more photographs than will fit on the preceding page, affix the additional photographs below. Identify all photographs with: date taken; "Front View" and "Rear View"; and, if required, "Right Side View" and "Left Side View." When applicable, photographs must show the foundation with representative examples of the flood openings or vents, as indicated in Section A8.



Rear view with pool, cage and decking Photo One Caption







Vent Photo