U.S. DEPARTMENT OF HOMELAND SECURITY Federal Emergency Management Agency National Flood Insurance Program

OMB No. 1660-0008 Expiration Date: November 30, 2022

ELEVATION CERTIFICATE

Important: Follow the instructions on pages 1-9.

SEC	TION A - PROPERTY	INFOR	MATION		FOR INSU	JRANCE COMPANY US
A1. Building Owner's Name DEFCO Homes LLC					Policy Nur	nber:
A2. Building Street Address (in Box No. 501 Gunwale Lane	cluding Apt., Unit, Suite	e, and/o	r Bldg. No.) o	r P.O. Route	and Company	NAIC Number:
City			State		ZIP Code	
Longboat Key			Florida		34228	
A3. Property Description (Lot a Sarasota County PID 0010100					. ,	
A4. Building Use (e.g., Resider	ntial, Non-Residential, A	Addition	, Accessory,	etc.) Resid	Jential	
A5. Latitude/Longitude: Lat. 2	7°20'32.35"N	Long. 8	2°35'55.23"W	/ Horiz	ontal Datum: NAD	1927 X NAD 1983
A6. Attach at least 2 photograp		Certific	ate is being u			
A7. Building Diagram Number	•	_	-			
A8. For a building with a crawls						
a) Square footage of crawl				N/A sq ft		
b) Number of permanent flo		wlsnace	e or enclosur		foot above adjacent or	rada N/A
		Wiepas			100t above adjacent gr	ade 14/0
c) Total net area of flood o			N/A sq ir	1		
d) Engineered flood openir	ıgs? ∐Yes ∐Nı	0				
A9. For a building with an attach	ned garage:					
a) Square footage of attach	ed garage		588.00 sq ft			
b) Number of permanent flo	ood openings in the atta	ached g	arage within	1.0 foot above	adjacent grade 3	
c) Total net area of flood op	penings in A9.b	3	600.00 sq	in ha		
d) Engineered flood openin						
	ECTION B - FLOOD IN	NSURA			INFORMATION	
B1. NFIP Community Name & C Town of Longboat Key #125126	,		B2. County Sarasota	Name		B3. State Florida
4. Map/Panel B5. Suffix Number	Date	Effe	RM Panel . ective/ vised Date	B8. Flood Zone(s)	B9. Base Flood B (Zone AO, us	Elevation(s) se Base Flood Depth)
2115C 0128 F	11-04-2016	11-04-2	016	AE	10 & 1	1
310. Indicate the source of the ☐ FIS Profile ※ FIRM					ered in Item B9:	2 3 3 3 2 3 3 3 4
		_			8 Other/Source:	
311. Indicate elevation datum u	sed for BFE in Item B9					
311. Indicate elevation datum u 312. Is the building located in a				area or Other	rwise Protected Area (PA\2 □ Ves ☑ No

ELEVATION CERTIFICATE

OMB No. 1660-0008 Expiration Date: November 30, 2022

IMPORTANT: In these spaces	FOR INSURANCE COMPANY USE			
Building Street Address (includ	ling Apt., Unit, Suite, and/or Bldg. No.) or P.O. Route	and Box No.	Policy Number:	
City	State ZIP C	ode	Company NAIC	Number
Longboat Key	Florida 34228	3		
SEC	CTION C - BUILDING ELEVATION INFORMATION	ON (SURVEY RI	EQUIRED)	
C1. Building elevations are b	pased on: Construction Drawings* Buildi	ng Under Constru	uction* X Fini	shed Construction
*A new Elevation Certific	rate will be required when construction of the building	g is complete.		ADVALL ADVAG
Complete Items C2.a-h	A30, AE, AH, A (with BFE), VE, V1–V30, V (with BFI below according to the building diagram specified in DEP A 715 ELEV= 7.74 Vertical Datum:	itom / tr . iii i doi:	/AE, AR/A1–A30, to Rico only, ente	r meters.
	used for the elevations in items a) through h) below			
☐ NGVD 1929	NAVD 1988 Other/Source:			
Datum used for building	elevations must be the same as that used for the BF	E.	Check the n	neasurement used.
Tax of bottom floor /i	ncluding basement, crawlspace, or enclosure floor)		12.3 × feet	
			N/A ⊠ feet	meters
b) Top of the next higher			N/A ⊠ feet	meters
	horizontal structural member (V Zones only)		7.8 × feet	meters
d) Attached garage (top			12.0 × feet	meters
1	machinery or equipment servicing the building uipment and location in Comments)		6.6 × fee	
1	shed) grade next to building (LAG)		7.4 × fee	
	ished) grade next to building (HAG)		7.1 1.100	
structural support	de at lowest elevation of deck or stairs, including		N/A × fee	t meters
S	ECTION D - SURVEYOR, ENGINEER, OR ARC	HITECT CERTIF	ICATION	
statement may be punishable	ned and sealed by a land surveyor, engineer, or arch on this Certificate represents my best efforts to interp e by fine or imprisonment under 18 U.S. Code, Sect	ion 1001.		
Were latitude and longitude	in Section A provided by a licensed land surveyor?	⊠Yes □ No	☐ Check h	ere if attachments.
Certifier's Name	License Number PSM 4661		100	
Kenneth R. Palmer	F3W 400 I			112
Title Project Manager			3 3 3	JON.
Company Name				
Red Stake Surveyors, Inc.			1/2	teal v
Address			1	Here's
6389 Tower Lane, Level II			1	u
City Sarasota	State Florida	ZIP Code 34240	1	
Signature	Date	Telephone (941) 923-9997	Ext.	
Of well person of this Flouriti	on Certificate and all attachments for (1) community of		e agent/company,	and (3) building owner.
A5). Measured with hand-	f equipment and location, per C2(e), if applicable) -held GPS. t-Side of Entrance). 540-520 (Coverage 200 Sq. Ft.).			
		,		

ELEVATION CERTIFICATE

OMB No. 1660-0008 Expiration Date: November 30, 2022

IMP	ORTANT: In these spaces, copy the corresponding	FOR INSURANCE COMPANY USE						
	ding Street Address (including Apt., Unit, Suite, and/o Gunwale Lane	or Bldg. No.) or P.O. Ro	ute and Box No.	Policy Number:				
City	St	ate ZIP	Code	Company NAIC Number				
		orida 342	28	Annual Communication of the Co				
	SECTION E - BUILDING ELEVATION INFORMATION (SURVEY NOT REQUIRED) FOR ZONE AO AND ZONE A (WITHOUT BFE)							
com	Zones AO and A (without BFE), complete Items E1– aplete Sections A, B,and C. For Items E1–E4, use na er meters.	E5. If the Certificate is ir tural grade, if available.	ntended to support a Check the measure	a LOMA or LOMR-F request, ement used. In Puerto Rico only,				
E1.	Provide elevation information for the following and of the highest adjacent grade (HAG) and the lowest ad a) Top of bottom floor (including basement,		xes to show whethe	er the elevation is above or below				
	crawlspace, or enclosure) is		feet mete	rs above or below the HAG.				
	 Top of bottom floor (including basement, crawlspace, or enclosure) is 		feet mete	rs above or below the LAG.				
E2.	For Building Diagrams 6–9 with permanent flood operation the next higher floor (elevation C2.b in	enings provided in Secti	on A Items 8 and/or	9 (see pages 1–2 of Instructions),				
	the diagrams) of the building is		feet mete	rs above or below the HAG.				
	Attached garage (top of slab) is		feet mete	rs above or below the HAG.				
E4.	Top of platform of machinery and/or equipment servicing the building is	•	☐ feet ☐ mete	rs above or below the HAG.				
E5.	Zone AO only: If no flood depth number is available, floodplain management ordinance? Yes	is the top of the bottom No Unknown. The	floor elevated in ac e local official must	ccordance with the community's certify this information in Section G.				
	SECTION F - PROPERTY OWN	ER (OR OWNER'S REP	RESENTATIVE) CI	ERTIFICATION				
The	property owner or owner's authorized representative imunity-issued BFE) or Zone AO must sign here. The	who completes Section statements in Sections	ns A, B, and E for Zo A, B, and E are co	one A (without a FEMA-issued or rrect to the best of my knowledge.				
Pro	perty Owner or Owner's Authorized Representative's	Name						
Ado	ress	City	St	tate ZIP Code				
Sig	nature	Date	T€	elephone				
Cor	nments		× ***					
				Check here if attachments.				

ELEVATION CERTIFICATE

OMB No. 1660-0008 Expiration Date: November 30, 2022

IMPORTANT: In these spaces, copy the corresponding information from Section A.	FOR INSURANCE COMPANY USE	
Building Street Address (including Apt., Unit, Suite, and/or Bldg. No.) or P.O. Route and Box No.	Policy Number:	
501 Gunwale Lane	ONAIC No	
City State ZIP Code Longboat Key Florida 34228	Company NAIC Number	
Longboat Key Florida 34228 SECTION G – COMMUNITY INFORMATION (OPTIONAL)		
The local official who is authorized by law or ordinance to administer the community's floodplain ma Sections A, B, C (or E), and G of this Elevation Certificate. Complete the applicable item(s) and sign used in Items G8–G10. In Puerto Rico only, enter meters.	n below. Check the measurement	
G1. The information in Section C was taken from other documentation that has been signed a engineer, or architect who is authorized by law to certify elevation information. (Indicate the data in the Comments area below.)	e source and date of the elevation	
G2. A community official completed Section E for a building located in Zone A (without a FEM or Zone AO.	A-issued or community-issued BFE)	
G3. The following information (Items G4–G10) is provided for community floodplain managem	ent purposes.	
G4. Permit Number G5. Date Permit Issued G6.	Date Certificate of Compliance/Occupancy Issued	
G7. This permit has been issued for: New Construction Substantial Improvement		
G8. Elevation of as-built lowest floor (including basement) feet of the building:	meters Datum	
G9. BFE or (in Zone AO) depth of flooding at the building site:	t meters Datum	
G10. Community's design flood elevation:	t meters Datum	
	d Officiar	
(000)	1126 Fx7 3611	
Signature Dourolis \ Date 4/23/21		
Comments (including type of equipment and location, per C2(e), if applicable) A9. C CORRECT to 51 Sq. INCHES of NET FREE	PRED PER	
FLOOD VEHT (51x3=153 Sq. INCHES)		
	Check here if attachments.	

BUILDING PHOTOGRAPHS

ELEVATION CERTIFICATE

See Instructions for Item A6.

OMB No. 1660-0008 Expiration Date: November 30, 2022

IMPORTANT: In these spaces, copy the c	FOR INSURANCE COMPANY USE		
Building Street Address (including Apt., Uni 501 Gunwale Lane	Policy Number:		
City	State	ZIP Code	Company NAIC Number
Longboat Key	Florida	34228	

If using the Elevation Certificate to obtain NFIP flood insurance, affix at least 2 building photographs below according to the instructions for Item A6. Identify all photographs with date taken; "Front View" and "Rear View"; and, if required, "Right Side View" and "Left Side View." When applicable, photographs must show the foundation with representative examples of the flood openings or vents, as indicated in Section A8. If submitting more photographs than will fit on this page, use the Continuation Page.



Photo One

Photo One Caption FINAL FRONT PHOTO TAKEN ON MAY 29, 2020 Clear Photo One



Photo Two

Photo Two Caption FINAL VENT PHOTO TAKEN ON MAY 29, 2020

Clear Photo Two

BUILDING PHOTOGRAPHS

ELEVATION CERTIFICATE

Continuation Page

OMB No. 1660-0008 Expiration Date: November 30, 2022

IMPORTANT: In these spaces, cop	FOR INSURANCE COMPANY USE		
Building Street Address (including Ap 501 Gunwale Lane	Policy Number:		
City	State	ZIP Code	Company NAIC Number
Longboat Key	Florida	34228	

If submitting more photographs than will fit on the preceding page, affix the additional photographs below. Identify all photographs with: date taken; "Front View" and "Rear View"; and, if required, "Right Side View" and "Left Side View." When applicable, photographs must show the foundation with representative examples of the flood openings or vents, as indicated in Section A8.



Photo Three

Photo Three Caption FINAL REAR PHOTO TAKEN ON MAY 29, 2020

Clear Photo Three

Photo Four

Photo Four Caption

Clear Photo Four



Most Widely Accepted and Trusted

ICC-ES Evaluation Report

ICC-ES | (800) 423-6587 | (562) 699-0543 | www.icc-es.org

ESR-2074

Reissued 02/2019
This report is subject to renewal 02/2021.

DIVISION: 08 00 00—OPENINGS

SECTION: 08 95 43—VENTS/FOUNDATION FLOOD VENTS

REPORT HOLDER:

SMART VENT PRODUCTS, INC.

EVALUATION SUBJECT:

SMART VENT® AUTOMATIC FOUNDATION FLOOD VENTS:

MODELS #1540-520 | #1540-521; #1540-510; #1540-511; #1540-570; #1540-574;

#1540-524; #1540-514

FLOOD VENT SEALING KIT #1540-526



"2014 Recipient of Prestigious Western States Seismic Policy Council (WSSPC) Award in Excellence"



ICC-ES Evaluation Reports are not to be construed as representing aesthetics or any other attributes not specifically addressed, nor are they to be construed as an endorsement of the subject of the report or a recommendation for its use. There is no warranty by ICC Evaluation Service, LLC, express or implied, as to any finding or other matter in this report, or as to any product covered by the report.





ICC-ES Evaluation Report

ESR-2074

Reissued February 2019

This report is subject to renewal February 2021.

www.icc-es.org | (800) 423-6587 | (562) 699-0543

A Subsidiary of the International Code Council®

DIVISION: 08 00 00—OPENINGS

Section: 08 95 43-Vents/Foundation Flood Vents

REPORT HOLDER:

SMART VENT PRODUCTS, INC.

EVALUATION SUBJECT:

SMART VENT® AUTOMATIC FOUNDATION FLOOD VENTS: MODELS #1540-520; #1540-521; #1540-510; #1540-511; #1540-570; #1540-574; #1540-524; #1540-514 FLOOD VENT SEALING KIT #1540-526

1.0 EVALUATION SCOPE

Compliance with the following codes:

- 2018, 2015, 2012, 2009 and 2006 International Building Code[®] (IBC)
- 2018, 2015, 2012, 2009 and 2006 International Residential Code® (IRC)
- 2018 International Energy Conservation Code® (IECC)
- 2013 Abu Dhabi International Building Code (ADIBC)[†]

[†]The ADIBC is based on the 2009 IBC. 2009 IBC code sections referenced in this report are the same sections in the ADIBC.

Properties evaluated:

- Physical operation
- Water flow

2.0 USES

The Smart Vent[®] units are engineered mechanically operated flood vents (FVs) employed to equalize hydrostatic pressure on walls of enclosures subject to rising or falling flood waters. Certain models also allow natural ventilation.

3.0 DESCRIPTION

3.1 General:

When subjected to rising water, the Smart Vent® FVs internal floats are activated, then pivot open to allow flow in either direction to equalize water level and hydrostatic pressure from one side of the foundation to the other. The FV pivoting door is normally held in the closed position by a buoyant release device. When subjected to rising water, the buoyant release device causes the unit to unlatch, allowing the door to rotate out of the way and allow flow. The water level stabilizes, equalizing the lateral forces.

Each unit is fabricated from stainless steel. Smart Vent[®] Automatic Foundation Flood Vents are available in various models and sizes as described in Table 1. The SmartVENT[®] Stacking Model #1540-511 and FloodVENT[®] Stacking Model #1540-521 units each contain two vertically arranged openings per unit.

3.2 Engineered Opening:

The FVs comply with the design principle noted in Section 2.7.2.2 and Section 2.7.3 of ASCE/SEI 24-14 [Section 2.6.2.2 of ASCE/SEI 24-05 (2012, 2009, 2006 IBC and IRC)] for a maximum rate of rise and fall of 5.0 feet per hour (0.423 mm/s). In order to comply with the engineered opening requirement of ASCE/SEI 24, Smart Vent FVs must be installed in accordance with Section 4.0.

3.3 Ventilation:

The SmartVENT® Model #1540-510 and SmartVENT® Overhead Door Model #1540-514 both have screen covers with ¹/₄-inch-by-¹/₄-inch (6.35 by 6.35 mm) openings, yielding 51 square inches (32 903 mm²) of net free area to supply natural ventilation. The SmartVENT® Stacking Model #1540-511 consists of two Model #1540-510 units in one assembly, and provides 102 square inches (65 806 mm²) of net free area to supply natural ventilation. Other FVs recognized in this report do not offer natural ventilation.

3.4 Flood Vent Sealing Kit:

The Flood Vent Sealing Kit Model #1540-526 is used with SmartVENT® Model #1540-520. It is a Homasote 440 Sound Barrier® (ESR-1374) insert with 21-2-inch-by-2-inch (51 mm x 51 mm) squares cut in it. See Figure 4.

4.0 DESIGN AND INSTALLATION

4.1 SmartVENT® and FloodVENT®:

SmartVENT® and FloodVENT® are designed to be installed into walls or overhead doors of existing or new construction from the exterior side. Installation of the vents must be in accordance with the manufacturer's instructions, the applicable code and this report. Installation clips allow mounting in masonry and concrete walls of any thickness. In order to comply with the engineered opening design principle noted in Section 2.7.2.2 and 2.7.3 of ASCE/SEI 24-14 [Section 2.6.2.2 of ASCE/SEI 24-05 (2012, 2009, 2006 IBC and IRC)], the Smart Vent® FVs must be installed as follows:

- With a minimum of two openings on different sides of each enclosed area.
- With a minimum of one FV for every 200 square



feet (18.6 m²) of enclosed area, except that the SmartVENT® Stacking Model #1540-511 and FloodVENT® Stacking Model #1540-521 must be installed with a minimum of one FV for every 400 square feet (37.2 m²) of enclosed area.

- Below the base flood elevation.
- With the bottom of the FV located a maximum of 12 inches (305.4 mm) above the higher of the final grade or floor and finished exterior grade immediately under each opening.

4.2 Flood Vent Sealing Kit

The Flood Vent Sealing Kit Model 1540-526 is used in conjunction with FloodVENT® Model #1540-520. When installed and tested in accordance with ASTM E283, the FV and Flood Vent Sealing Kit assembly have an air leakage rate of less than 0.2 cubic feet per minute per lineal foot (18.56 l/min per lineal meter) at a pressure differential of 1 pound per square foot (50 Pa) based on 12.58 lineal feet (3.8 lineal meters) contained by the Flood Vent Sealing Kit.

5.0 CONDITIONS OF USE

The Smart Vent[®] FVs described in this report comply with, or are suitable alternatives to what is specified in, those codes listed in Section 1.0 of this report, subject to the following conditions:

5.1 The Smart Vent[®] FVs must be installed in accordance with this report, the applicable code and the manufacturer's installation instructions. In the event of a conflict, the instructions in this report govern. 5.2 The Smart Vent[®] FVs must not be used in the place of "breakaway walls" in coastal high hazard areas, but are permitted for use in conjunction with breakaway walls in other areas.

6.0 EVIDENCE SUBMITTED

- 6.1 Data in accordance with the ICC-ES Acceptance Criteria for Mechanically Operated Flood Vents (AC364), dated August 2015 (editorially revised October 2017).
- 6.2 Test report on air infiltration in accordance with ASTM E283.

7.0 IDENTIFICATION

- 7.1 The Smart VENT® models and the Flood Vent Sealing Kit recognized in this report must be identified by a label bearing the manufacturer's name (Smartvent Products, Inc.), the model number, and the evaluation report number (ESR-2074).
- 7.2 The report holder's contact information is the following:

SMART VENT PRODUCTS, INC. 430 ANDBRO DRIVE, UNIT 1 PITMAN, NEW JERSEY 08071 (877) 441-8368 www.smartvent.com info@smartvent.com

T	AB	LE	1	M	OD	EL	SI	ZES	S
---	----	----	---	---	----	----	----	-----	---

MODEL NAME	MODEL NUMBER	MODEL SIZE (in.)	COVERAGE (sq. ft.)
FloodVENT®	1540-520	$15^3/_4$ " $\times 7^3/_4$ "	200
SmartVENT [®]	1540-510	$15^3/_4$ " $\times 7^3/_4$ "	200
FloodVENT® Overhead Door	1540-524	$15^3/_4$ " $\times 7^3/_4$ "	200
SmartVENT® Overhead Door	1540-514	$15^{3}/_{4}$ " $\times 7^{3}/_{4}$ "	200
Wood Wall FloodVENT®	1540-570	14" X 8 ³ / ₄ "	200
Wood Wall FloodVENT® Overhead Door	1540-574	14" X 8 ³ / ₄ "	200
SmartVENT [®] Stacker	1540-511	16" X 16"	400
FloodVent [®] Stacker	1540-521	16" X 16"	400

For SI: 1 inch = 25.4 mm; 1 square foot = m^2




FIGURE 1—SMART VENT: MODEL 1540-510




FIGURE 2—SMART VENT MODEL 1540-520




FIGURE 3—SMART VENT: SHOWN WITH FLOOD DOOR PIVOTED OPEN

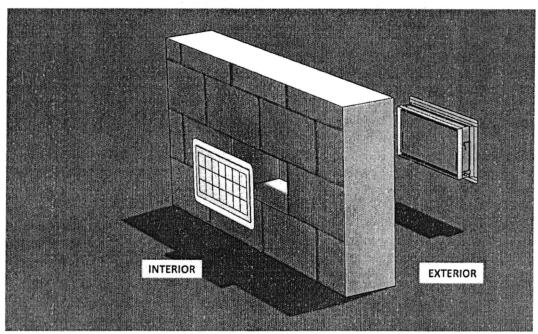


FIGURE 4—FLOOD VENT SEALING KIT



ICC-ES Evaluation Report

ESR-2074 CBC and CRC Supplement

Reissued February 2019

This report is subject to renewal February 2021.

www.icc-es.org | (800) 423-6587 | (562) 699-0543

A Subsidiary of the International Code Council®

DIVISION: 08 00 00—OPENINGS

Section: 08 95 43-Vents/Foundation Flood Vents

REPORT HOLDER:

SMART VENT PRODUCTS, INC.

EVALUATION SUBJECT:

SMART VENT® AUTOMATIC FOUNDATION FLOOD VENTS: MODELS #1540-520; #1540-521; #1540-510; #1540-511; #1540-570; #1540-524; #1540-524; #1540-524 FLOOD VENT SEALING KIT #1540-526

1.0 REPORT PURPOSE AND SCOPE

Purpose:

The purpose of this evaluation report supplement is to indicate that Smart Vent® Automatic Foundation Flood Vents, recognized in ICC-ES master evaluation report ESR-2074, have also been evaluated for compliance with codes noted below.

Applicable code edition:

- 2016 California Building Code (CBC)
- 2016 California Residential Code (CRC)

2.0 CONCLUSIONS

2.1 CBC:

The Smart Vent® Automatic Foundation Flood Vents, described in Sections 2.0 through 7.0 of the master evaluation report ESR-2074, comply with 2016 CBC Chapter 12, provided the design and installation are in accordance with the 2015 International Building Code® (IBC) provisions noted in the master report and the additional requirements of CBC Chapters 12, 16 and 16A, as applicable.

The products recognized in this supplement have not been evaluated under CBC Chapter 7A for use in the exterior design and construction of new buildings located in any Fire Hazard Severity Zone within State Responsibility Areas or any Wildland-Urban Interface Fire Area.

2.2 CRC:

The Smart Vent® Automatic Foundation Flood Vents, described in Sections 2.0 through 7.0 of the master evaluation report ESR-2074, comply with the 2016 CRC, provided the design and installation are in accordance with the 2015 *International Residential Code®* (IRC) provisions noted in the master report.

The products recognized in this supplement have not been evaluated under 2016 CRC Chapter R337, for use in the exterior design and construction of new buildings located in any Fire Hazard Severity Zone within State Responsibility Areas or any Wildland-Urban Interface Fire Area.

The products recognized in this supplement have not been evaluated for compliance with the International Wildland-Urban Interface Code[®].

This supplement expires concurrently with the master report, reissued February 2019.





ICC-ES Evaluation Report

ESR-2074 FBC Supplement

Reissued February 2019

This report is subject to renewal February 2021.

www.icc-es.org | (800) 423-6587 | (562) 699-0543

A Subsidiary of the International Code Council®

DIVISION: 08 00 00—OPENINGS

Section: 08 95 43-Vents/Foundation Flood Vents

REPORT HOLDER:

SMART VENT PRODUCTS, INC.

EVALUATION SUBJECT:

SMART VENT® AUTOMATIC FOUNDATION FLOOD VENTS: MODELS #1540-520; #1540-521; #1540-510; #1540-511; #1540-570; #1540-574; #1540-524; #1540-514 FLOOD VENT SEALING KIT #1540-526

1.0 REPORT PURPOSE AND SCOPE

Purpose:

The purpose of this evaluation report supplement is to indicate that Smart Vent® Automatic Foundation Flood Vents, recognized in ICC-ES master report ESR-2074, have also been evaluated for compliance with the codes noted below.

Applicable code editions:

- 2017 Florida Building Code—Building
- 2017 Florida Building Code—Residential

2.0 CONCLUSIONS

The Smart Vent® Automatic Foundation Flood Vents, described in Sections 2.0 through 7.0 of the master evaluation report ESR-2074, comply with the Florida Building Code-Building and the FRC, provided the design and installation are in accordance with the 2015 International Building Code® provisions noted in the master report.

Use of the Smart Vent® Automatic Foundation Flood Vents has also been found to be in compliance with the High-Velocity Hurricane Zone provisions of the Florida Building Code—Building and the Florida Building Code—Residential .

For products falling under Florida Rule 9N-3, verification that the report holder's quality assurance program is audited by a quality assurance entity approved by the Florida Building Commission for the type of inspections being conducted is the responsibility of an approved validation entity (or the code official when the report holder does not possess an approval by the Commission).

This supplement expires concurrently with the master report, reissued February 2019.

