U.S. DEPARTMENT OF HOMELAND SECURITY FEDERAL EMERGENCY MANAGEMENT AGENCY National Flood Insurance Program

ELEVATION CERTIFICATE

Important: Read the instructions on pages 1-9.

OMB No. 1660-0008

Expiration Date: July 31, 2015

						,			
				A - PROPERTY I	NFORM	ATION	FOR IN	ISURANCE CO	MPANY USE
A1. Building Owner's Name LINDSAY & THEODORE PROSPECT						Policy Number:			
A2. Building Street Address (including Apt., Unit, Suite, and/or Bldg. No.) or P.O. Route and Box No. 3440 BAYOU SOUND						Compa	ny NAIC Numbe	er.	
City LONGBOAT KE	Y			State FL ZII	Code 3	4228			
A3. Property Description (LOT 3, BLK D, BAY ISLES						INCLUSIVE.	The Billion of Control		5
A4. Building Use (e.g., Re A5. Latitude/Longitude: La A6. Attach at least 2 photo A7. Building Diagram Num	nt. <u>27°22'41.5187</u> ographs of the bunber <u>3</u>	'3" Long. 82°37'47. uilding if the Certifica	.49017"	ing used to obtain f	ood insu		_	_	AD 1983
A8. For a building with a crawlspace or enclosure(s): a) Square footage of crawlspace or enclosure(s) Number of permanent flood openings in the crawlspace or enclosure(s) within 1.0 foot above adjacent grade or enclosure(s) or enclosure(s) within 1.0 foot above adjacent grade or enclosure(s) or enclosure(s) within 1.0 foot above adjacent grade or enclosure(s) or enclosure(s) within 1.0 foot above adjacent grade or enclosure(s)									
	SEC.	TION B - FLOOD	INSU	RANCE RATE MA	AP (FIRI	M) INFORMATIO	N		
B1. NFIP Community Name TOWN OF LONGBOAT KE	e & Community N	Number		ounty Name SOTA			B3. Stat	te	
B4. Map/Panel Number 0010	B5. Suffix B	B6. FIRM Index I 08/15/1983	Date	B7. FIRM Par Effective/Revised 05/18/1992	Date	B8. Flood Zone(s) A13		Base Flood Elev AO, use base flo EL=11	ood depth)
☐ FIS Profile ☐ FIRM ☐ Community Determined ☐ Other/Source: B11. Indicate elevation datum used for BFE in Item B9: ☐ NGVD 1929 ☐ NAVD 1988 ☐ Other/Source: B12. Is the building located in a Coastal Barrier Resources System (CBRS) area or Otherwise Protected Area (OPA)? ☐ Yes ☐ No Designation Date: ☐ OPA									
SECTION C - BUILDING ELEVATION INFORMATION (SURVEY REQUIRED)									
*A new Elevations are based of the second of	ate will be required. A30, AE, AH, A (uilding diagram of NR#17-84-A06, used for the ele	with BFE), VE, V1– specified in Item A7 EL=4.67' vations in items a) t	on of the V30, V ('. In Pue Verti	e building is comple (with BFE), AR, AR, arto Rico only, enter ical Datum: <u>NGVD</u> h) below. ROVD	te. A, AR/AE meters. 1929	I NAVD 1988 □ O	AH, AR/A	rce: <u>NGVD 192</u> 9	gems C2.a–h
a) Top of bottom floor (in	cluding baseme	nt crawlenace or e	nclosure	a floor)	15.06		tne mea	surement used.	
a) Top of bottom floor (including basement, crawlspace, or enclosure floor) 15.05 b) Top of the next higher floor N.A					-	☐ feet	☐ meters ☐ meters		
c) Bottom of the lowest h	orizontal structu	ral member (V Zone	es only)		N.A		☐ feet	meters	of Re
d) Attached garage (top	•				<u>5.91</u>			☐ meters	P of
b) Top of the next higher floor c) Bottom of the lowest horizontal structural member (V Zones only) d) Attached garage (top of slab) e) Lowest elevation of machinery or equipment servicing the building (Describe type of equipment and location in Comments) f) Lowest adjacent (finished) grade next to building (LAG) N.A.									
f) Lowest adjacent (finish	ned) grade next	to building (LAG)			4.4			☐ meters	B
g) Highest adjacent (finis			. :	:	<u>6.2</u>		⊠ feet	meters	
h) Lowest adjacent grade							feet	meters	
SECTION D - SURVEYOR, ENGINEER, OR ARCHITECT CERTIFICATION									
This certification is to be sign information. I certify that the I understand that any false s Check here if comments Check here if attachments	information on the tatement may be are provided or	nis Certificate repres e punishable by fine n back of form.	sents my or impri Were la	v best efforts to inte	rpret the U.S. Cod	data available. e, Section 1001. on A provided by a		PEAG SEA	1 (2000)
Certifier's Name WALTER J.	SMITH			License N	umber P	LS #4807	-	HER	RE
Title PROF SURVEYOR	1	Company Name (OMC SL	JRVEYING & MAPE	PING, LLO	3		DA	7//
Address 12/15 MANATER A	VE WEST	City BRADENTON	i	State FL	ZIP C	ode 34205		(/AV)	1/,
Signature Signature		Date 01/25/16	,	Telephone	941.34	5.5451		X JUSA	4

ELEVATION CERTIFICATE,	page 2						
IMPORTANT: In these spaces	s, copy the corresponding info	rmation from Se	ction A	•	FOR IN	NSURANCE COMPAN	YUSE
Building Street Address (including A 3440 BAYOU SOUND	Apt., Unit, Suite, and/or Bldg. No.) or	P.O. Route and Bo	x No.		Policy	Number:	
City LONGBOAT KEY		State FL ZIP	Code 3	4228	Compa	any NAIC Number:	
SECTIO	ON D - SURVEYOR, ENGINEER	R, OR ARCHITEC	CT CER	TIFICATION (C	ONTIN	UED)	
Copy both sides of this Elevation Ce	ertificate for (1) community official, (2	2) insurance agent/o	company,	and (3) building	owner.		
Comments The purpose of this cer house. Site BM based on Florida Dr disk having an elevation of 5.63' NG collected 01/21/16.	NR disk #17-84-A06, with a publishe	d elevation of 4.67'	NGVD 1	929. PLAT BM b	eing a for	und Sarasota County n	ail and
Signature	/	Date 01/2	25/16				
SECTION E BUILDING EL	LEVATION INFORMATION (SU	RVEY NOT REQ	UIRED)	FOR ZONE A	O AND 2	ZONE A (WITHOUT	BFE)
For Zones AO and A (without BFE), complete Items E1–E5. If the Certificate is intended to support a LOMA or LOMR-F request, complete Sections A, B, and C. For Items E1–E4, use natural grade, if available. Check the measurement used. In Puerto Rico only, enter meters. E1. Provide elevation information for the following and check the appropriate boxes to show whether the elevation is above or below the highest adjacent grade (IAG). a) Top of bottom floor (including basement, crawlspace, or enclosure) is							
Signature		Date		Telep	hone		
Comments						☐ <u>Check here</u> if at	ttachments
	SECTION G - COMMU						
62. A community official complet 63. The following information (Ite	ne applicable item(s) and sign below. was taken from other documentation y elevation information. (Indicate the ted Section E for a building located it ems G4–G10) is provided for commu-	Check the measure on that has been sig e source and date of in Zone A (without a unity floodplain man	ment use ined and of the elevent in FEMA-is in agement	ed in Items G8-G sealed by a licer vation data in the ssued or commu t purposes.	10. In Punsed surver Comme	erto Rico only, enter me reyor, engineer, or arch ints area below.) ed BFE) or Zone AO.	eters.
G4. Permit Number	G5. Date Permit Issued	G	6. Date (Certificate Of Co	mpliance	/Occupancy Issued	
 This permit has been issued for: Elevation of as-built lowest floor (i.g. BFE or (in Zone AO) depth of floor Community's design flood elevation 	including basement) of the building: ding at the building site:	Substantial Improve	ement feet feet feet	meters meters meters			
Local Official's Name		Title					
Community Name		Telepho	ne	RI	-CF	FIVED	
Signature		Date				The same of the sa	
Comments					JAN 2	2 6 2016	
				TOWA Plannin	l OF LO g. Zonir	Check here if att ng and Building	achments.

FEMA Form 086-0-33 (7/12)

Replaces all previous editions.

ELEVATION CERTIFICATE, page 3

Building Photographs

See Instructions for Item A6.

IMPORTANT: In these spaces, copy the corresponding information from Section A.

Building Street Address (including Apt., Unit, Suite, and/or Bldg. No.) or P.O. Route and Box No.

3440 BAYOU SOUND

City LONGBOAT KEY


State FL ZIP Code 34228

Company NAIC Number:

If using the Elevation Certificate to obtain NFIP flood insurance, affix at least 2 building photographs below according to the instructions for Item A6. Identify all photographs with date taken; "Front View" and "Rear View"; and, if required, "Right Side View" and "Left Side View." When applicable, photographs must show the foundation with representative examples of the flood openings or vents, as indicated in Section A8. If submitting more photographs than will fit on this page, use the Continuation Page.








NORTH SIDE:

SOUTH SIDE:



RECEIVED

JAN 26 2016

TOWN OF LONGBOAT KEY Planning, Zoning and Building

ELEVATION CERTIFICATE, page 4

Building Photographs

Continuation Page


IMPORTANT: In these spaces, copy the corresponding int	FOR INSURANCE COMPANY USE		
Building Street Address (including Apt., Unit, Suite, and/or Bldg. No.) 3440 BAYOU SOUND	Policy Number:		
City LONGBOAT KEY	State FL	ZIP Code 34228	Company NAIC Number;

If submitting more photographs than will fit on the preceding page, affix the additional photographs below. Identify all photographs with: date taken; "Front View" and "Rear View"; and, if required, "Right Side View" and "Left Side View." When applicable, photographs must show the foundation with representative examples of the flood openings or vents, as indicated in Section A8.


FLOOD VENT 1



FLOOD VENT 2



FLOOD VENT 3



RECEIVED

JAN 26 2016

TOWN OF LONGBOAT KEY Planning, Zoning and Building