#BP. 34769

U.S. DEPARTMENT OF HOMELAND SECURITY Federal Emergency Management Agency National Flood Insurance Program

OMB No. 1660-0008 Expiration Date: November 30, 2022

ELEVATION CERTIFICATE

Important: Follow the instructions on pages 1-9.

Copy all pages of this Elevation Certificate and all attachments for (1) of	community official, (2) insurance agent/con	pany, and (3) building owner.
---	---	-------------------------------

Copy all pages of this Elev	SECTION A – PROPE			ty official, (2) filou		ANCE COMPANY USE
A1. Building Owner's Name Andrew J. Sloman					Policy Num	
 A2. Building Street Address (including Apt., Unit, Suite, and/or Bldg. No.) or P.O. Route and Box No. 3021 Gulf of Mexico Dr. (Addition to existing structure only) 					Company N	AIC Number:
City Town of Longboat I	Кеу	ad to be Single and the second	State Florida		ZIP Code 34228	
	on (Lot and Block Numbers NE 10' for Right of Way, 0					y Appraiser
A4. Building Use (e.g.,	Residential, Non-Resident	tial, Addition	, Accessory,	etc.) Residenti	al / Deck Addition	
A5. Latitude/Longitude:	Lat. 27.370435°	Long8	32.629323°	Horizonta	al Datum: 🔲 NAD 1	927 🗙 NAD 1983
A6. Attach at least 2 ph	notographs of the building	if the Certific	ate is being	used to obtain floo	od insurance.	
A7. Building Diagram N	lumber 5					
A8. For a building with	a crawlspace or enclosure	e(s):				
a) Square footage	of crawlspace or enclosur	e(s)		0.00 sq ft		
b) Number of perm	anent flood openings in th	e crawlspace	e or enclosur	e(s) within 1.0 foo	t above adjacent gra	ade 0
c) Total net area of	f flood openings in A8.b		0.00 sq ii	1	RECE	IVED
d) Engineered floo	d openings? Yes				I A Cone dis Line	
	acción disposedora en acono se accelerada en activación de DEC 30 2020					
A9. For a building with an attached garage: TOWN OF LONGBOAT KEY						
a) Square footage	of attached garage		0.00 sq f		Planning, Zon	ing & Building
b) Number of perm	anent flood openings in th	e attached g	arage within	1.0 foot above ad	jacent grade 0	
c) Total net area of	f flood openings in A9.b	100	0.00 sc	in		
d) Engineered floor	d openings?	× No				
	SECTION B - FLOO	OD INSURA	NCE RATE	MAP (FIRM) IN	FORMATION	
S NOT A G A	ame & Community Number	er	B2. County	Name		B3. State
Town of Longboat Key	125126		Sarasota			Florida
B4. Map/Panel B5 Number	. Suffix B6. FIRM Index Date	Eff	RM Panel ective/ vised Date	B8. Flood Zone(s)	B9. Base Flood E (Zone AO, us	levation(s) e Base Flood Depth)
12115C0107 F	11-04-2016	11-04-2		VE	12'	
🗌 FIS Profile 🛛	e of the Base Flood Eleva	etermined [Other/Sou	Irce:	stanton (
B11. Indicate elevation	datum used for BFE in Ite	em B9: 🔲 N	GVD 1929	× NAVD 1988	Other/Source:	1 21 1 21 ¹ 0
B12. Is the building loc	ated in a Coastal Barrier F	Resources S	ystem (CBRS) area or Otherwi	se Protected Area (DPA)? 🗌 Yes 🔀 No
Designation Date	:					

ELEVATION CERTIFICATE				OMB No. 1660-0008 Expiration Date: November 30, 2022		
IMPORTANT: In these spaces, copy the corresponding information from Section A. Building Street Address (including Apt., Unit, Suite, and/or Bldg. No.) or P.O. Route and Box No. 3021 Gulf of Mexico Dr. (Addition to existing structure only)				FOR INSURANCE COMPANY USE Policy Number:		
SECTION C - E	BUILDING ELEVATION	NFORMATION (SU	JRVEY RE	QUIR	ED)	and constant his
C1. Building elevations are based on:	Construction Drawings	* 🗌 Building Und	er Constru	ction*	IX Finis	hed Construction
*A new Elevation Certificate will be re	quired when construction	of the building is com	nplete.			
C2. Elevations – Zones A1–A30, AE, AH, Complete Items C2.a–h below accord	ling to the building diagram	n specified in Item A	7. In Puerte	AE, AR	/A1–A30, / only, enter	AR/AH, AR/AO. meters.
Benchmark Utilized: NGS BM# Y 689		tical Datum: NAVD 1	988			
Indicate elevation datum used for the NGVD 1929 X NAVD 198		ugh h) below.				
Datum used for building elevations m		ed for the BFE.		2	34-14-52	2.1
						easurement used.
 a) Top of bottom floor (including base 	ement, crawlspace, or enc	losure floor)		18.8	× feet	meters
b) Top of the next higher floor				N/A	⊠ feet	meters
c) Bottom of the lowest horizontal str	uctural member (V Zones	only)	2	16.2	X feet	meters
d) Attached garage (top of slab)				N/A	× feet	meters
 e) Lowest elevation of machinery or (Describe type of equipment and level) 	equipment servicing the bu ocation in Comments)	uilding		N/A	🗙 feet	meters
f) Lowest adjacent (finished) grade r	next to building (LAG)			8.0	× feet	meters
g) Highest adjacent (finished) grade	next to building (HAG)			8.7	× feet	meters
 h) Lowest adjacent grade at lowest e structural support 	levation of deck or stairs,	including		8.5	🗙 feet	meters
SECTION D -	SURVEYOR, ENGINEE	R, OR ARCHITECT	CERTIFI	CATIC	N	
This certification is to be signed and seale I certify that the information on this Certific statement may be punishable by fine or im	ate represents my best ef	forts to interpret the	data availa	law to	certify elev	vation information that any false
Were latitude and longitude in Section A p	rovided by a licensed land	I surveyor? 🛛 Yes	s 🗆 No	X		e if attachments.
Certifier's Name	License N	lumber			munitit	ST.A.n.
Martin S. Britt	LS 5538				ING atom	D Con
Title Surveyor & Mapper				1	hat	2 Patt
Company Name			1-1-0		101	BE SE
MSB Surveying, Inc.				the second	LTR S	
Address					100	10000
31 Sarasota Center Boulevard, Suite C					Aller	TEGIS PERFORMENT
City Sarasota	State Florida	ZIP Co 34240	de			issaurille.
Signature	Date 12-09-20	Teleph 20 (941) 3	one 41-9935	Ext. N/A		
Copy all pages of this Elevation Certificate a	nd all attachments for (1) c	ommunity official, (2)	insurance a	agent/c	ompany, an	nd (3) building own
Comments (including type of equipment ar This certificate is for the deck addition only			this docur	ment.		
A5.)Determined by LABINS Website. B8) of C2.a) denotes the finish floor of the elevate	denotes the flood zone for	the deck only. (Exist	ting structu	re in Al		

.

,

•

ELEVATION CERTIFICATE			-	Aprilation Bato.	November 30, 2
MPORTANT: In these spaces, copy		FOR INSURANCE COMPANY US			
Building Street Address (including Apt. 3021 Gulf of Mexico Dr. (Addition to ex		or P.O. Route and Bo	x No. F	Policy Number:	
City	State	ZIP Code	C	Company NAIC	Number
Town of Longboat Key	Florida	34228			
SECTION E -	BUILDING ELEVATION IN FOR ZONE AO AND Z	ONE A (WITHOUT B	FE)	EQUIRED)	
For Zones AO and A (without BFE), co complete Sections A, B,and C. For Iter enter meters.	mplete Items E1–E5. If the Ce ns E1–E4, use natural grade,	ertificate is intended to if available. Check the	support a L measureme	OMA or LOMR ent used. In Pu	-F request, erto Rico only,
 E1. Provide elevation information for t the highest adjacent grade (HAG) a) Top of bottom floor (including the second secon	and the lowest adjacent grade		w whether t	he elevation is	above or below
crawlspace, or enclosure) is		feet	meters	above or	below the H
b) Top of bottom floor (including the crawlspace, or enclosure) is	basement,	feet	meters	above or	below the LA
E2. For Building Diagrams 6–9 with per the next higher floor (elevation C2		ded in Section A Items	8 and/or 9	(see pages 1-	2 of Instructions)
the diagrams) of the building is	.0 m	feet	meters	above or	below the H/
E3. Attached garage (top of slab) is		feet	meters	above or	below the H
E4. Top of platform of machinery and/ servicing the building is	or equipment	feet	meters	above or	below the HA
E5. Zone AO only: If no flood depth no floodplain management ordinance	umber is available, is the top o ?	f the bottom floor eleva known. The local offic	ated in acco	rdance with the rtify this inform	e community's ation in Section (
The property owner or owner's authoriz	ROPERTY OWNER (OR OW	etes Sections A, B, and	d E for Zone	e A (without a F	EMA-issued or
	zed representative who complete sust sign here. The statements	etes Sections A, B, and	d E for Zone	e A (without a F	EMA-issued or f my knowledge.
The property owner or owner's authoriz community-issued BFE) or Zone AO m	zed representative who complete sust sign here. The statements	etes Sections A, B, and	d E for Zone	e A (without a F ct to the best o	EMA-issued or f my knowledge. ZIP Code
The property owner or owner's authori community-issued BFE) or Zone AO m Property Owner or Owner's Authorized	zed representative who complete sust sign here. The statements	etes Sections A, B, and in Sections A, B, and	d E for Zone E are corre State	e A (without a F ct to the best o	f my knowledge.
The property owner or owner's authoriz community-issued BFE) or Zone AO m Property Owner or Owner's Authorized Address Signature	zed representative who complete sust sign here. The statements	etes Sections A, B, and in Sections A, B, and City	d E for Zone E are corre State	e A (without a F ct to the best o	f my knowledge.
The property owner or owner's authoriz community-issued BFE) or Zone AO m Property Owner or Owner's Authorized Address Signature Comments	zed representative who compl ust sign here. The statements Representative's Name	etes Sections A, B, and in Sections A, B, and City	d E for Zone E are corre State	e A (without a F ct to the best o	f my knowledge.
The property owner or owner's authoriz community-issued BFE) or Zone AO m Property Owner or Owner's Authorized Address Signature	zed representative who compl ust sign here. The statements Representative's Name	etes Sections A, B, and in Sections A, B, and City Date	d E for Zone E are corre State	e A (without a F ct to the best o	f my knowledge.
The property owner or owner's authoriz community-issued BFE) or Zone AO m Property Owner or Owner's Authorized Address Signature Comments	zed representative who compl ust sign here. The statements Representative's Name	etes Sections A, B, and in Sections A, B, and City Date	d E for Zone E are corre State	e A (without a F ct to the best o	f my knowledge.
The property owner or owner's authoriz community-issued BFE) or Zone AO m Property Owner or Owner's Authorized Address Signature Comments	zed representative who compl ust sign here. The statements Representative's Name	etes Sections A, B, and in Sections A, B, and City Date	d E for Zone E are corre State	e A (without a F ct to the best o	f my knowledge.
The property owner or owner's authoriz community-issued BFE) or Zone AO m Property Owner or Owner's Authorized Address Signature Comments	zed representative who compl ust sign here. The statements Representative's Name	etes Sections A, B, and in Sections A, B, and City Date	d E for Zone E are corre State	e A (without a F ct to the best o	f my knowledge.
The property owner or owner's authoriz community-issued BFE) or Zone AO m Property Owner or Owner's Authorized Address Signature Comments	zed representative who compl ust sign here. The statements Representative's Name	etes Sections A, B, and in Sections A, B, and City Date	d E for Zone E are corre State	e A (without a F ct to the best o	f my knowledge.
The property owner or owner's authoriz community-issued BFE) or Zone AO m Property Owner or Owner's Authorized Address Signature Comments	zed representative who compl ust sign here. The statements Representative's Name	etes Sections A, B, and in Sections A, B, and City Date	d E for Zone E are corre State	e A (without a F ct to the best o	f my knowledge.
The property owner or owner's authoriz community-issued BFE) or Zone AO m Property Owner or Owner's Authorized Address Signature Comments	zed representative who compl ust sign here. The statements Representative's Name	etes Sections A, B, and in Sections A, B, and City Date	d E for Zone E are corre State	e A (without a F ct to the best o	f my knowledge.
The property owner or owner's authoriz community-issued BFE) or Zone AO m Property Owner or Owner's Authorized Address Signature Comments	zed representative who compl ust sign here. The statements Representative's Name	etes Sections A, B, and in Sections A, B, and City Date	d E for Zone E are corre State	e A (without a F ct to the best o	f my knowledge.
The property owner or owner's authoriz community-issued BFE) or Zone AO m Property Owner or Owner's Authorized Address Signature Comments	zed representative who compl ust sign here. The statements Representative's Name	etes Sections A, B, and in Sections A, B, and City Date	d E for Zone E are corre State	e A (without a F ct to the best o	f my knowledge.
The property owner or owner's authoriz community-issued BFE) or Zone AO m Property Owner or Owner's Authorized Address Signature Comments	zed representative who compl ust sign here. The statements Representative's Name	etes Sections A, B, and in Sections A, B, and City Date	d E for Zone E are corre State	e A (without a F ct to the best o	f my knowledge.
The property owner or owner's authoriz community-issued BFE) or Zone AO m Property Owner or Owner's Authorized Address Signature Comments	zed representative who compl ust sign here. The statements Representative's Name	etes Sections A, B, and in Sections A, B, and City Date	d E for Zone E are corre State	e A (without a F ct to the best o	f my knowledge.
The property owner or owner's authoriz community-issued BFE) or Zone AO m Property Owner or Owner's Authorized Address Signature Comments	zed representative who compl ust sign here. The statements Representative's Name	etes Sections A, B, and in Sections A, B, and City Date	d E for Zone E are corre State	e A (without a F ct to the best o	f my knowledge.
The property owner or owner's authoriz community-issued BFE) or Zone AO m Property Owner or Owner's Authorized Address Signature Comments	zed representative who compl ust sign here. The statements Representative's Name	etes Sections A, B, and in Sections A, B, and City Date	d E for Zone E are corre State	e A (without a F ct to the best o	f my knowledge.

ĩ

F

 \sim

ELEVATION CERTIFICATE			OMB No. 1660-0008 Expiration Date: November 30, 2022
IMPORTANT: In these spaces, copy the	FOR INSURANCE COMPANY USE		
Building Street Address (including Apt., U 3021 Gulf of Mexico Dr. (Addition to exist		or P.O. Route and Box N	o. Policy Number:
City Town of Longboat Key			
S	ECTION G - COMMUNITY	NFORMATION (OPTION	NAL)
The local official who is authorized by law Sections A, B, C (or E), and G of this Ele used in Items G8–G10. In Puerto Rico of	vation Certificate. Complete	the community's floodpla the applicable item(s) an	in management ordinance can complete d sign below. Check the measurement
	uthorized by law to certify ele		ned and sealed by a licensed surveyor, ate the source and date of the elevation
G2. A community official completed or Zone AO.	d Section E for a building loca	ated in Zone A (without a	FEMA-issued or community-issued BFE)
G3. The following information (Item	ns G4–G10) is provided for co	ommunity floodplain man	agement purposes.
G4. Permit Number	G5. Date Permit Iss	ued	G6. Date Certificate of Compliance/Occupancy Issued
 G7. This permit has been issued for: G8. Elevation of as-built lowest floor (in of the building: G9. BFE or (in Zone AO) depth of flood 	cluding basement)] Substantial Improveme] feet meters Datum
G10. Community's design flood elevation	n:	L	feet i meters Datum
		THUS .	
Community Name		Telephone	3. •
Signature		Date	Salar
Comments (including type of equipment	and location, per C2(e), if ap	plicable)	
Ň			Check here if attachments.

e.

.

ELEVATION CERTIFICATE

1


BUILDING PHOTOGRAPHS

See Instructions for Item A6.

OMB No. 1660-0008 Expiration Date: November 30, 2022

IMPORTANT: In these spaces, copy the corresponding information from Section A.			FOR INSURANCE COMPANY USE		
Building Street Address (including Apt., 3021 Gulf of Mexico Dr. (Addition to exis		or P.O. Route and Box No.	Policy Number:		
City Town of Longboat Key	State Florida	ZIP Code 34228	Company NAIC Number		

If using the Elevation Certificate to obtain NFIP flood insurance, affix at least 2 building photographs below according to the instructions for Item A6. Identify all photographs with date taken; "Front View" and "Rear View"; and, if required, "Right Side View" and "Left Side View." When applicable, photographs must show the foundation with representative examples of the flood openings or vents, as indicated in Section A8. If submitting more photographs than will fit on this page, use the Continuation Page.






Photo Two Caption (12-09-2020) Right side & Rear view

BUILDING PHOTOGRAPHS

Continuation Page

OMB No. 1660-0008 Expiration Date: November 30, 2022

IMPORTANT: In these spaces, copy the col	FOR INSURANCE COMPANY USE		
Building Street Address (including Apt., Unit, 3021 Gulf of Mexico Dr. (Addition to existing s	Policy Number:		
City Town of Longboat Key	State Florida	ZIP Code 34228	Company NAIC Number

If submitting more photographs than will fit on the preceding page, affix the additional photographs below. Identify all photographs with: date taken; "Front View" and "Rear View"; and, if required, "Right Side View" and "Left Side View." When applicable, photographs must show the foundation with representative examples of the flood openings or vents, as indicated in Section A8.

Photo Three

Photo Three Caption (12-09-2020) No Photo

ELEVATION CERTIFICATE

Photo Three

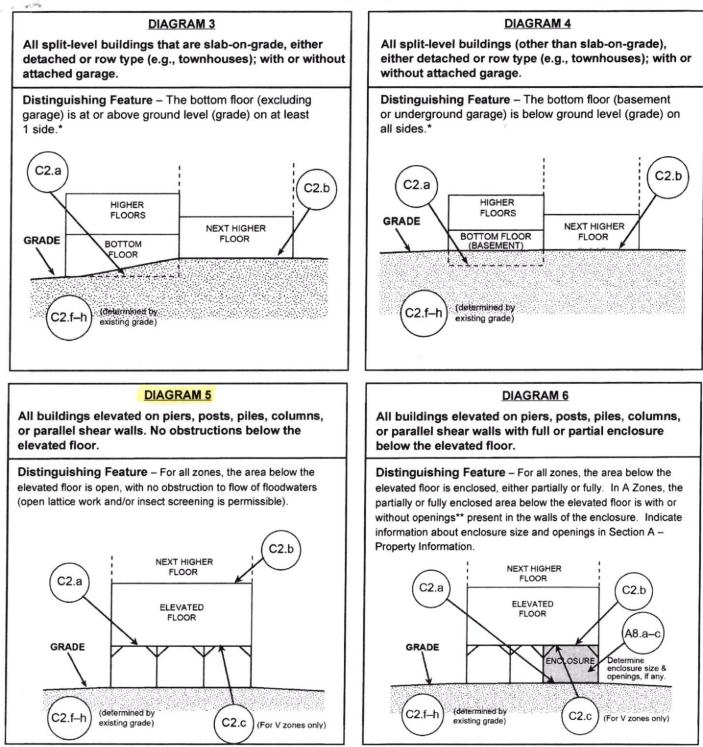
Clear Photo Three

Photo Four

Photo Four Caption (12-09-2020) No Photo

Clear Photo Four

Building Diagrams



* A floor that is below ground level (grade) on all sides is considered a basement even if the floor is used for living purposes, or as an office, garage, workshop, etc.

** An "opening" is a permanent opening that allows for the free passage of water automatically in both directions without human intervention. Under the NFIP, a minimum of 2 openings is required for enclosures or crawlspaces. The openings shall provide a total net area of not less than 1 square inch for every square foot of area enclosed, excluding any bars, louvers, or other covers of the opening. Alternatively, an Individual Engineered Flood Openings Certification or an Evaluation Report issued by the International Code Council Evaluation Service (ICC ES) must be submitted to document that the design of the openings will allow for the automatic equalization of hydrostatic flood forces on exterior walls. A window, a door, or a garage door is not considered an opening; openings may be installed in doors. Openings shall be on at least 2 sides of the enclosed area. If a building has more than 1 enclosed area, each area must have openings to allow floodwater to directly enter. The bottom of the openings must be no higher than 1.0 foot above the higher of the exterior or interior grade or floor immediately below the opening. For more guidance on openings, see NFIP Technical Bulletin 1.