

Canal Sheets June 2024

Developed by First Line Coastal alongside the Town of Longboat Key Public Works Department









- **941-316-1988**
- © 600 General Harris Street Longboat Key, FL 34228

www.longboatkey.org/towngovernment/departments/publicworks

Executive Summary Town of Longboat Key - Canal Navigation Maintenance June 12, 2024



Task Objective

First Line Coastal, as part of task order 2024-01 Canal Navigation Maintenance under the engineering services – MCA for RFP 23-114, and as-directed by Asst Public Works Director Charlie Mopps, was scoped to complete several tasks to further refine and update work which has previously been completed by others in support of the establishment of a comprehensive canal maintenance dredging program for the Town of Longboat Key.

This phase of worked aimed to generate updated project costs and propose specific cost-savings measures for the program. The work included advancement the understanding of current conditions within the 96 individual Town waterways and canals, re-evaluation of construction costs, and establishment of initial project strategies to facilitate maintenance for target levels of service at a reduced cost for each waterway or canal.

Data Collection

Field data collection included two primary field efforts. Investigatory hydrographic surveys were performed in March of 2024 to generally understand current bathymetric conditions and estimate available dredge volumes. The survey methods included data collection along the length of each canal (profile lines) and is considered an economical technique for rapid assessment. The technique is useful for identifying trends but does necessitate significant interpolation to simulate and expand bathymetry to a sufficient width for volume computation. A survey report is on file as part of the final deliverable.

Qualitative navigability assessments of each waterway/canal were also performed in March. This effort entailed navigating each waterway/canal in a typical representative vessel - a 24' center console. An experienced captain and engineer considered ease of navigation, apparent utilization, and level of service for each while documenting physical characteristics such as structure types & density, natural exposures, and aids to navigation. During the same effort, the project team performed seagrass encroachment spot checks on the previously mapped seagrass beds (2017) throughout the island. Bounce dives were performed to roughly evaluate apparent advance/retreat trends of previously identified resources, the results of which were to inform the scale of future mapping efforts.

Programmatic Tools

The resulting data sets have been incorporated into several useful tools to aid in the organization, assessment, and strategic planning for the canal program:

Canal Geodatabase: incorporates historic data sets and information acquired during this event. The tool organizes all spatial data into a single utility with reference to geographic location and aerial imagery. The tool is portable to similar applications and allows for rapid assessment at a coarse scale and export for detailed evaluation.

Canal Sheets: Summary reports for each of the 96 waterways/canals have been organized into individual Canal Sheets. The front of each sheet presents information concerning existing

conditions and utilization, previous permit history, and a current navigability assessment. The back of the sheet presents target maintenance goals, a maintenance plan, and status of implementation. Objective grading is assigned to each canal for rapid assessment of the need, urgency, and benefit of the proposed maintenance. The Canal Sheets are suitable for outward presentation, can facilitate discussion and decision-making, and are easily linked to a web browser or geodatabase as an evolving document. The first application of the canal sheets facilitated discussion & decision-making between Staff and First Line to provide initial maintenance recommendations.

Production-Based Estimating Model: A cost estimating tool was developed to validate previous costing efforts and advance understanding of specific parameters affecting dredging cost for each waterway/canal. The tool allows for quick assessment of cost impacts associated with proposed modifications of an evolving project. The tool also highlights areas of especially high or low value work items and aids in decision-making.

Cost Estimate

The initial Opinion of Probable Construction Costs (OPCC) presented to the Town Commission in December 2023 included a dredge quantity of 127,000 cubic yards for a total dredging cost of \$12.03 million dollars. The work completed by First Line reveals an updated volume of around 40,000 cubic yards with an OPCC of \$3.68 million dollars. The estimated cost reduction of approximately \$8.35 million is primarily driven by a reduction in dredge volume from the updated survey, strategic planning efforts to reduce low-production or unnecessary dredge work, and a difference in cost estimating approach/opinion.

OPCC Presented in 2023

Quantity	127,000 CY
Mobilization	\$5.28 MM
Unit Price	\$53.14/CY (\$50.12 – \$62.84)
Total Cost	\$12.03 MM
Effective Rate	\$94.83 / CY

2024 Production Model OPCC

Quantity	40,000 CY
Mobilization	\$330,000
Unit Price	\$83.75 / CY (\$57.93 – \$128.23)
Total Cost	\$3.68 MM
Effective Rate	\$92.00 / CY

The costs presented above are for the dredging component only. An updated cost for seagrass mitigation was performed by others under a separate task order. Estimates do not incorporate engineering fees and inflation. Costs associated with ongoing maintenance are not yet known and are critical to understanding overall programmatic lifecycle cost.

Summary

The overall effort was successful in updating and understanding the current condition of the canals throughout Longboat Key. During the process, the project team developed several of highly effective tools to assist in further decision-making that can easily be transitioned into informational tools for public consumption. The tools were used by First Line and Town staff to plan proper level of service to the Town's citizens while providing a significant reduction in programmatic costs. Additional work is required to fully understand long-term and ongoing maintenance costs. A project record has been delivered to the Public Works department including all the above discussed tools as well as supporting data.

For additional information, contact:

Town of Longboat Key

Charles Mopps
Program Manager / Asst. Public Works Director
CMopps@LongboatKey.org
(941) 316-1988 X-2226

Isaac Brownman
Director, Public Works

IBrownman@LongboatKey.org
(941) 316-1988 X-2210



First Line Coastal

Jacob Pierson
Coastal Engineer
JPierson@FirstLineCoastal.com
(717) 658-9277

Mark Stroik
Project Manager
MStroik@FirstLineCoastal.com
(941) 320-0241



TERM	DEFINITION
CANAL GROUP	Previously established groups throughout the island used to separate out project funding based on geographic location.
INCLUDES	Group 1 – Group 7
FUNDING CATEGORY	Previously established categories used to distinguish user groups and funding mechanisms for each canal/waterway.
BLUE	Direct Benefit – Funded by property owners that directly benefit from the project, likely via direct assessment.
RED	General Benefit – Funded by all Longboat Key residents, likely through an ad-valorem tax.
GREEN	Cost Share Benefit – Split funding including portions from all Town residents and directly benefitting property owners.
	EXISTING CONDITIONS ————
PRIMARY USAGE	Describes the primary utilization of the canal/waterway.
DENSITY OF WATER ACCESS	Estimates the percentage of developed shoreline (docks, seawalls, etc) present on given canal.
NOTED DAMAGE TO STRUCTURE	Yes/No of whether notable structural damage was observed during the navigation assessment in March 2024.
NOTABLE EXPOSURES	Physical or environmental conditions which a boater must consider while underway.
INCLUDES	Wind, Waves, Current, Obstacles
IMPEDIMENTS	Physical objects present that would impede vessel navigation.
INCLUDES	Shoals, Docks/Lifts, Overgrowth, Seagrass, Oysters, Structures
AVG VESSEL BEAM	The observed average width of vessel for the apparent intended or appropriate use of the canal.
<7 FT	Small class vessel with a beam of less than 7 feet
7 – 10 FT	Medium class vessel with a beam between 7 feet and 10 feet.

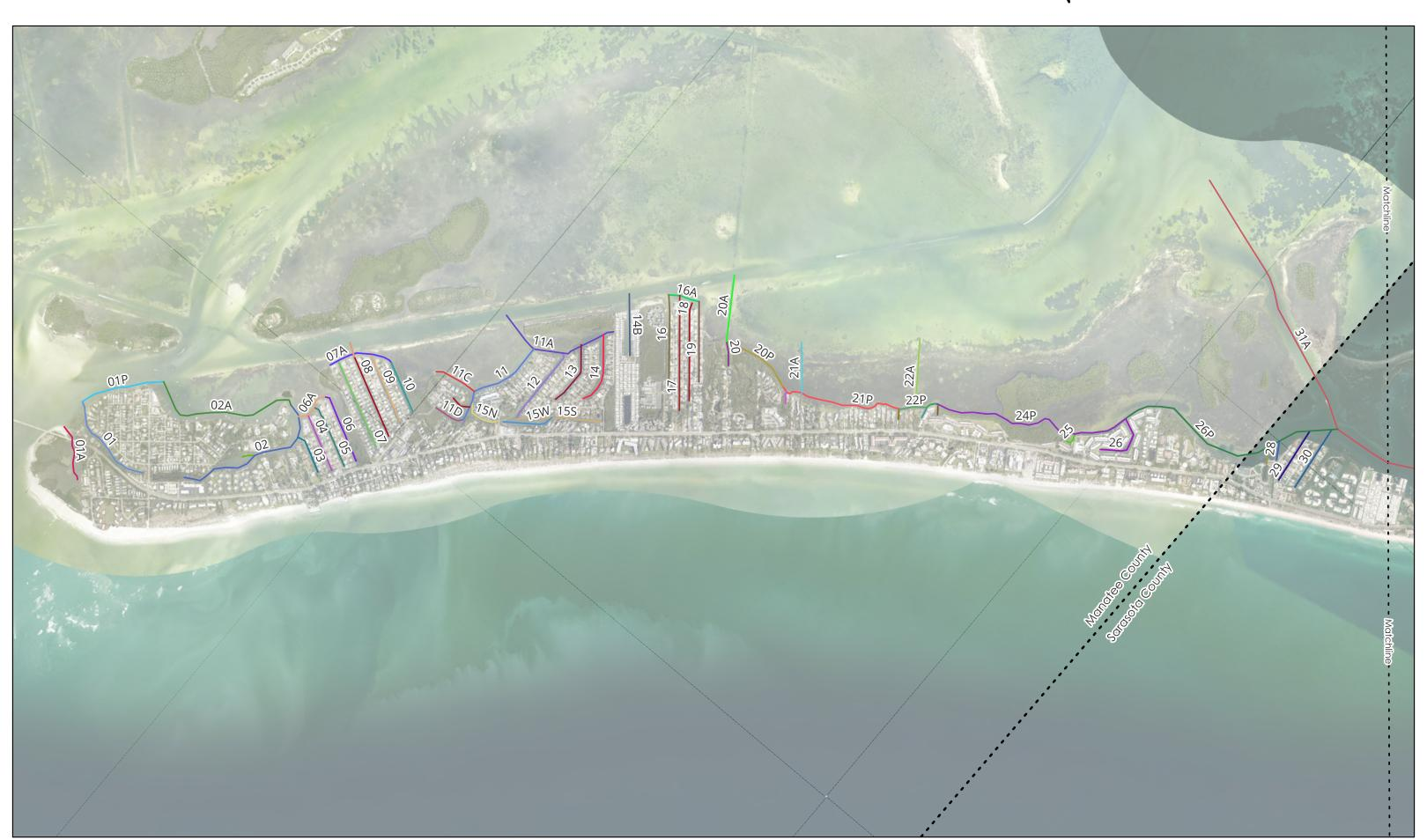
10+ FT	Large class vessel with a beam greater than 10 feet.
AVG VESSEL DRAFT	The observed average depth below the waterline of vessels for the apparent intended or appropriate use of the canal.
<2 FT	Small class vessel with a draft of less than 2 feet
2 – 4 FT	Medium class vessel with a draft between 2 feet and 4 feet.
4+ FT	Large class vessel with a draft greater than 4 feet.
MAPPED SEAGRASS	Yes/No on whether seagrass was mapped during the 2017 seagrass mapping effort.
	DESIGN PARAMETERS —————
PERMIT DEPTH	Design depth of the most recently permitted channel.
PERMITTED WIDTH	Design width of the most recently permitted channel.
PLACEMENT AREA	Dredge material placement area based the most recent permit.
EXISTING PERMITS	Permit number of the most recent permit.
PERMIT EXPIRATION	Expiration date of most recent permit.
LENGTH OF CANAL	Approximate linear length of canal, as measured down the centerline.
PERMITTED CHANNEL DIMENSIONS	A graphic depiction of the currently permitted channel dimensions. An idealized channel template with the target design vessel shown for reference.
NAVIGATION SCORE	
CANAL NAVIGATION (NAV) SCORE	Letter grade score for the canal from A+ to F, as applied to the stated vessel category.
A – UNRESTRICTED	Allows for unrestricted navigation for all experience levels.
B – AS EXPECTED	Generally, allows for safe navigation, but with some restriction that requires forethought in navigation.

C – LOCAL KNOWLEDGE	Local knowledge or prior planning is required for most conditions.
D – CONDITIONALLY RESTRICTED	Not navigable during certain conditions.
F – NOT NAVIGABLE	Navigation is not prudent for the intended vessel class under most conditions.
MAX WITH CURRENT DESIGN	Score if the canal was maintained to the permitted design parameters as of June 2024.
CURRENT SCORE	Score of the canal based on the conditions recorded from the March 2024 survey and navigability assessment. This score is a combination of the individual navigability scores described below (Transiting, Meeting/Overtaking, maneuvering/Docking).
TRANSITING	Describes the ability for the designated vessel to make way through a waterway (one-way traffic).
MEETING/OVERTAKING	Describes the ability for the designated vessel to meet or pass a vessel of similar size (two-way traffic).
MANEUVERING/DOCKING	Describes the ability for the designated vessel to stop, come about, dock, and maneuver in the waterway.
SURVEY INFO	Table of recent survey information including date, available dredge volume and survey type
LIMITING DEPTH AT LAST SURVEY	Depth at the shallowest point in the canal, referenced to MLW
MLW	Vertical Tidal Datum "Mean Low Water"
STATION (STA)	Distance along the centerline of the canal. (STA 16+84 = 1684 ft along centerline)
MARKER DENSITY	Density of waterway navigation markers throughout canal.
	—— MAINTENANCE PLAN —————
MAINTENANCE PLAN	Describes the current parameters to which the canal is planned to be maintained.
MAINTAINED WIDTH	Planned width to maintain the canal.
MAINTAINED DEPTH	Planned depth to maintain the canal.

MONITORING FREQUENCY	How often new survey data is planned to be collected.
DREDGING REQUIRED	Yes/No – Is dredging currently required to achieve the current maintenance plan, based upon the most recent survey (March 2024).
MINIMUM (MIN) DREDGE TARGET	Minimum elevation of material that triggers weather dredging is required.
NUMBER OF SEGMENTS	Number of areas with available dredge material.
DREDGE LENGTH	Total length along centerline which requires dredging.
I	NAV. SCORE AFTER MAINTENANCE —————
NAVIGATION (NAV) SCORE AFTER MAINTENANCE	Anticipated change in navigation score after the maintenance plan is completed.
CURRENT	See definition for "Current Score" above
COMPLETED	Anticipated navigation score after maintenance plan is completed.
	MAINTENANCE GOAL —————
MAINTENANCE GOAL	Defines the intended vessel class and level of service goals.
	WORK STATUS —
WORK STATUS	Information regarding the current status of work by element.
DESIGNED	Yes/No – Does the canal have an existing design.
PERMITTED	Does the current canal have an active permit.
MITIGATED	Has required mitigation for environmental impacts been completed.
FUNDED	Is funding in place.
ANTICIPATED COMPLETION	Date of anticipated completion of the maintenance plan.

Island Overview Sheet 1





Island Overview Sheet 2





01



Canal Group: 1 Subdivision: LONGBEACH ON LONGBOAT KEY / SAVARESE INLET

Funding Category: Blue Cross Streets: Gulf of Mexico Dr. / Longboat Dr. N. & Lands End Dr.

Existing Conditions: -

Primary Usage: Mooring/Dockage

Density of Water Access: 90% Avg Vessel Draft: 2 - 4 ft

Noted Damage to Structures: Yes - Bowing Seawalls Mapped Seagrass: Yes

Notable Exposures: None Impediments: Overgrowth

Date of Last Field Assessment: 14-Mar-24

<u>Design Parameters</u>

Existing Permit Info

Permit Depth: -4 MLW

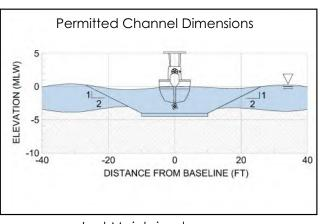
Permit Width: 20 FT

Placement Area: N/A

Existing Permits: FDEP: 58-01637883-001/41-0380753-001-EI

Permit Expiration: 9/18/2025

Length of Canal: 2058 ft



Avg Vessel Beam: 7 - 10 ft

Last Maintained: xx-xxxx

Navigation Score -

Canal Nav Score		
Max with Current Design	Current Score	
B-	D-	

Transiting: D - Conditionally Restricted

Meeting/Overtaking: D - Conditionally Restricted

Maneuvering/docking: D - Conditionally Restricted

Marker Density: None

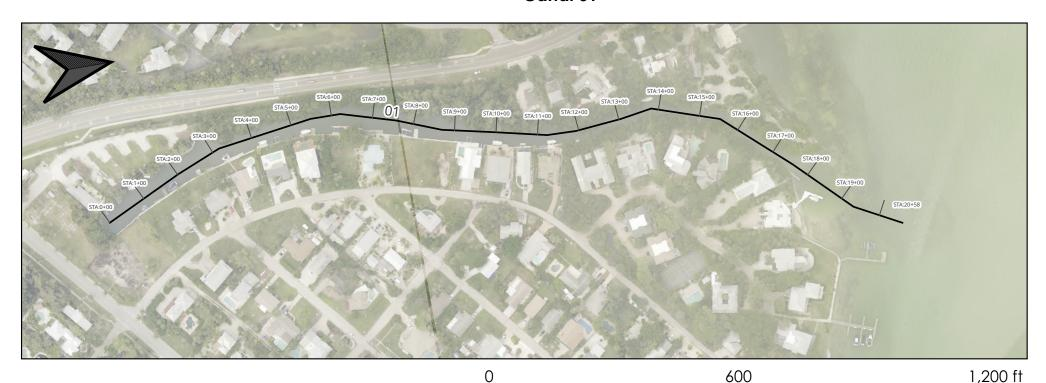
Notes:

Survey Info

Survey Date	Volume	Survey Type
Mar 2024	347 cy	SB Profile
2019	859 cy	Est. from OPCC (Taylor)

*Volume presented represents total volume to permitted design. If no permitted design exists, volumes are based on maintenance plan below.

Limiting Depth at last Survey: -2 ft MLW at STA 16+84



Maintenance Plan

Maintained Width: 20 FT

Maintained Depth: -4.00 MLW

Monitoring Frenquency: 1 year

Dredging Required: Yes

Min Dredge Target: -3.75 MLW

Number of Segments: Determine during future

project

Dredge Length: Determine during future project

Additional Work: Mangrove trimming, consider advanced maintenance at mouth in the future

Nav. Score After

<u>Maintenance</u>

Current

Completed

D-

 \Rightarrow

B-

Maintenance Goal

Vessel

<u>Transiting</u>

Length: 24 ft

B - As expected

Beam: 9 ft Draft: 3.5 ft

Meeting

B - As expected

Maneuvering C - local knowledge

Work Status

Designed: Yes

Permitted: Partially

Mitigated: Not Confirmed

Funded: No

Anticipated Completion: TBD

Canal D1A



Canal Group: Subdivision:

Funding Category: Cross Streets:

Existing Conditions: -

Primary Usage: Avg Vessel Beam:

Density of Water Access: 0% Avg Vessel Draft:

Noted Damage to Structures: Mapped Seagrass:

Notable Exposures: None

Impediments:

Date of Last Field Assessment:

<u>Design Parameters</u>

Existing Permit Info

Permit Depth: N/A

Permit Width: N/A

Placement Area: N/A

Existing Permits:

Permit Expiration:

Length of Canal: 1168 ft

Permitted Channel Dimensions

Last Maintained: xx-xxxx

Navigation Score -

Canal Nav Score

Max with Current Design

Current Score

N/A

N/A

Transiting:

Meeting/Overtaking:

Maneuvering/docking:

Marker Density:

Notes:

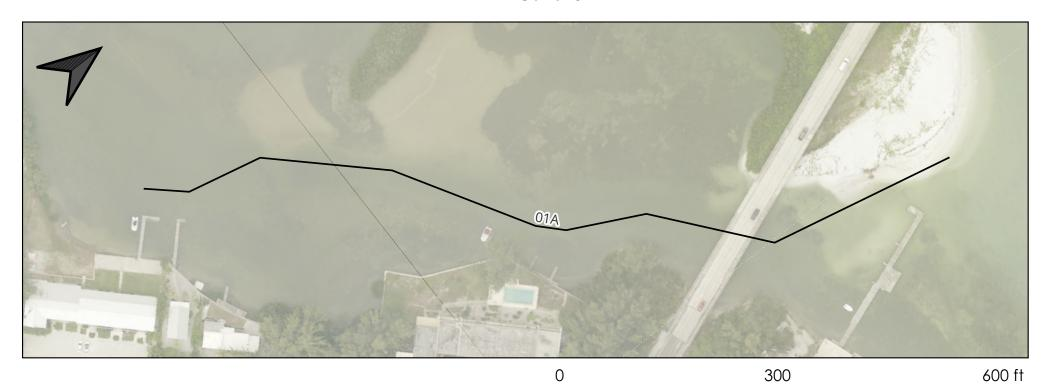
Survey Info

Survey Date	Volume	Survey Type
Mar 2024	СУ	
2019	0 су	Est. from OPCC (Taylor)

^{*}Volume presented represents total volume to permitted design. If no permitted design exists, volumes are based on maintenance plan below.

Limiting Depth at last Survey: - ft MLW at STA

Canal 01A



Maintenance Plan

Maintained Width: TBD

Maintained Depth: TBD

Monitoring Frenquency: TBD

Dredging Required: TBD

Min Dredge Target: TBD

Number of Segments: TBD

Dredge Length: TBD

Additonal Work:

Nav. Score After

<u>Maintenance</u>

Current

Completed

N/A

N/A

Transiting

Maintenance Goal

Vessel

Length: ft Beam: ft

Beam: 1

Draft: ft

Meeting

Maneuvering

Work Status -

Designed:

Permitted:

Mitigated:

Funded:

Anticipated Completion: TBD

canal D1P



Canal Group: 1 Subdivision: LONGBEACH ON LONGBOAT KEY

Funding Category: Red Cross Streets: Lands End Dr. / Longboat Dr. E / Bayside Dr.

Existing Conditions: -

Primary Usage: Recreation, Transit

Density of Water Access: 50%

Noted Damage to Structures: No

Notable Exposures: Current, Waves, Wind

Impediments: None

Avg Vessel Beam: 10+ ft

Avg Vessel Draft: 4+ ft

Mapped Seagrass: None

Mapped

Date of Last Field Assessment: 14-Mar-24

<u>Design Parameters</u>

Existing Permit Info

Permit Depth: N/A

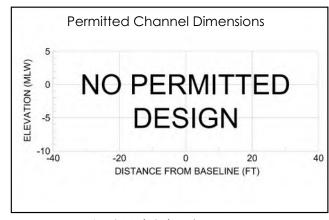
Permit Width: N/A

Placement Area: N/A

Existing Permits: No Permit History

Permit Expiration: N/A

Length of Canal: 1743 ft



Last Maintained: xx-xxxx

Navigation Score -

Canal Nav Score		
Max with Current Design Current Score		
A-	A-	

Transiting: A - Unrestricted

Meeting/Overtaking: A - Unrestricted

Maneuvering/docking: B - As expected

Marker Density: None

Notes:


Survey Info

Survey Date	Volume	Survey Type
Mar 2024	0 cy	SB Profile
2019	1,115 cy	Est. from OPCC (Taylor)

*Volume presented represents total volume to permitted design. If no permitted design exists, volumes are based on maintenance plan below.

Limiting Depth at last Survey: -8.5 ft MLW at STA 10+00

Canal 01P



Maintenance Plan

Maintained Width: 45 FT

Maintained Depth: -7.00 MLW

Monitoring Frenquency: 2 years

Dredging Required: None

Min Dredge Target: -6.75 MLW

Number of Segments: 0

Dredge Length: 0 FT

Additonal Work:

Nav. Score After

<u>Maintenance</u>

Current

Completed

Α-

 \Rightarrow

Α-

Maintenance Goal

<u>Vessel</u>

<u>Transiting</u>

Length: 35 ft

A - Unrestricted

Beam: 14 ft

Draft: 5.5 ft

Meeting

A - Unrestricted

Maneuvering

B - As expected

Work Status

Designed: No

Permitted: No

Mitigated: Not Confirmed

Funded: No

Anticipated Completion: TBD

02



Canal Group: 1 Subdivision: LONGBEACH ON LONGBOAT KEY

Funding Category: Blue Cross Streets: Longboat Dr. S & Jackson Way & Bayou Hammock Rd

Existing Conditions: -

Primary Usage: Mooring/Dockage, Transit

Density of Water Access: 30%

Noted Damage to Structures: No

Notable Exposures: Wind

Impediments: None

Avg Vessel Beam: 7 - 10 ft

Avg Vessel Draft: 2 - 4 ft

Mapped Seagrass: None

Mapped

Date of Last Field Assessment: 14-Mar-24

<u>Design Parameters</u>

Existing Permit Info

Permit Depth: -5 MLW

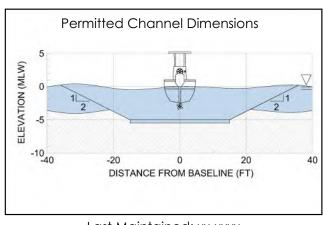
Permit Width: 30 FT and 3 FT

Placement Area: N/A

Existing Permits: FDEP: 58-01637883-002/41-0380753-001-EI

Permit Expiration: 9/18/2025

Length of Canal: 3364 ft



Last Maintained: xx-xxxx

Navigation Score -

<u>Canal Nav Score</u>		
Max with Current Design Current Score		
A-	C+	

Transiting: C - local knowledge

Meeting/Overtaking: C - local knowledge

Maneuvering/docking: C - local knowledge

Marker Density: None

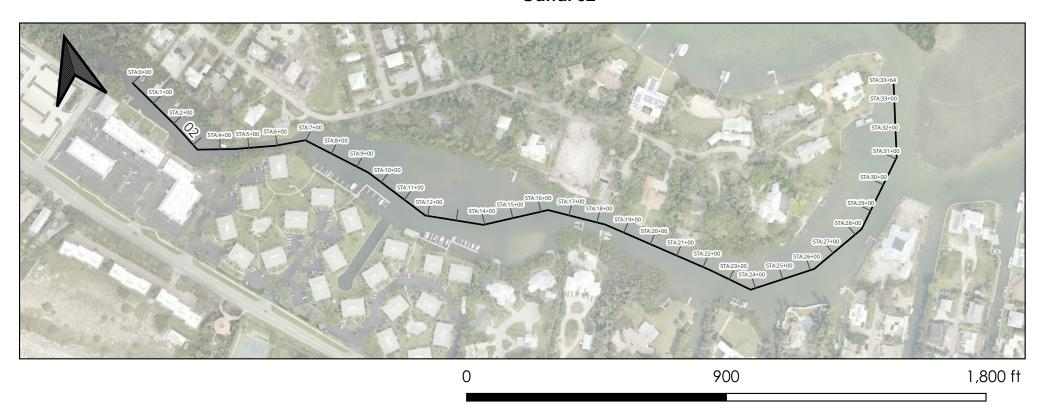
Notes:

Survey Info

Survey Date	Volume	Survey Type
Mar 2024	1,019 cy	SB Profile
2019	5,456 cy	Est. from OPCC (Taylor)

*Volume presented represents total volume to permitted design. If no permitted design exists, volumes are based on maintenance plan below.

Limiting Depth at last Survey: -2.2 ft MLW at STA 3+50



Maintenance Plan

Maintained Width: 20 FT

Maintained Depth: -5.00 MLW

Monitoring Frenquency: 1 year

Dredging Required: Yes

Min Dredge Target: -4.75 MLW

Number of Segments: Determine during future

project

Dredge Length: Determine during future project

Additional Work: Mangrove trimming, consider

additional ATONS in the future

Nav. Score After

<u>Maintenance</u>

Current

Completed

C+

 \Rightarrow

Α-

Maintenance Goal

Vessel

<u>Iransiting</u>

Length: 24 ft

A - Unrestricted

Beam: 9 ft

Draft: 3.5 ft

Meeting

A - Unrestricted

Maneuvering
B - As expected

Work Status

Designed: Yes

Permitted: Partially

Mitigated: Not Confirmed

Funded: No

Anticipated Completion: TBD

Canal D2A



Canal Group: 1 Subdivision: LONGBEACH ON LONGBOAT KEY

Funding Category: Red Cross Streets: Bayside Dr. / Bayou Hammock Rd.

Existing Conditions: -

Primary Usage: Mooring/Dockage, Transit

Density of Water Access: 60%

Noted Damage to Structures: No

Notable Exposures: Waves, Wind

Impediments: None

Avg Vessel Beam: 10+ ft

Avg Vessel Draft: 4+ ft

Mapped Seagrass: None

Mapped

Date of Last Field Assessment: 14-Mar-24

<u>Design Parameters</u>

Existing Permit Info

Permit Depth: -5 MLW

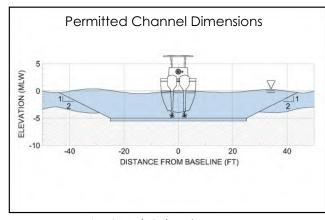
Permit Width: 50 FT

Placement Area: N/A

Existing Permits: FDEP: 58-01637883-002

Permit Expiration: 8/8/2007

Length of Canal: 3198 ft



Last Maintained: xx-xxxx

Navigation Score

Canal Nav Score		
Max with Current Design Current Score		
A+	Α	

Transiting: C - local knowledge

Meeting/Overtaking: C - local knowledge

Maneuvering/docking: C - local knowledge

Marker Density: Adequate

Notes: Green Marker 7 missing

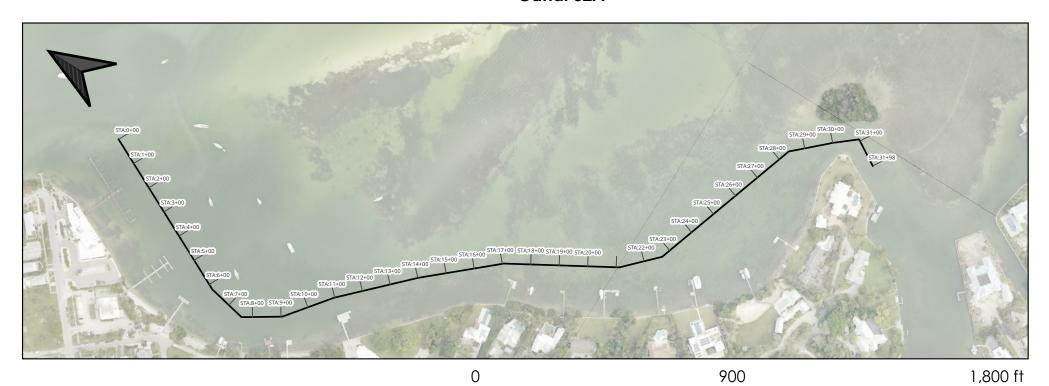
Survey Info

Survey Date	Volume	Survey Type
Mar 2024	438 cy	SB Profile
2019	2,886 cy	Est. from OPCC (Taylor)

*Volume presented represents total volume to permitted design. If no permitted design exists, volumes are based on maintenance plan below.

Limiting Depth at last Survey: -3.6 ft MLW at STA 16+85

Canal 02A



Maintenance Plan

Maintained Width: 50 FT

Maintained Depth: -5.00 MLW

Monitoring Frenquency: 2 years

Dredging Required: Yes

Min Dredge Target: -4.75 MLW

Number of Segments: Determine during future

project

Dredge Length: Determine during future project

Additonal Work:

Nav. Score After

<u>Maintenance</u>

Current Completed

, <u></u> ⊢> A+

Maintenance Goal

Vessel Iransiting
Length: 24 ft A - Unrestricted

Beam: 9 ft

Draft: 3.5 ft

Meeting

A - Unrestricted

Maneuvering
B - As expected

Work Status

Designed: Yes

Permitted: No

Mitigated: Not Confirmed

Funded: No

Anticipated Completion: TBD

02B



Canal Group: 1 Subdivision: SLEEPY LAGOON PARK

Funding Category: Blue Cross Streets:

Existing Conditions: -

Primary Usage: Mooring/Dockage

Density of Water Access: 90%

Noted Damage to Structures: No

Notable Exposures: None

Impediments: None

Avg Vessel Beam: 7 - 10 ft

Avg Vessel Draft: 2 - 4 ft

Mapped Seagrass: None

Mapped

Date of Last Field Assessment: 14-Mar-24

<u>Design Parameters</u>

Existing Permit Info

Permit Depth: -5 MLW

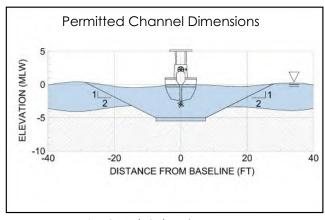
Permit Width: 15 FT

Placement Area: N/A

Existing Permits: FDEP: 58-01637883-002/41-0380753-001-EI

Permit Expiration: 9/18/2025

Length of Canal: 253 ft



Last Maintained: xx-xxxx

Navigation Score -

Canal Nav Score		
Max with Current Design Current Score		
A-	С	

Transiting: C - local knowledge

Meeting/Overtaking: C - local knowledge

Maneuvering/docking: C - local knowledge

Marker Density: None

Notes:

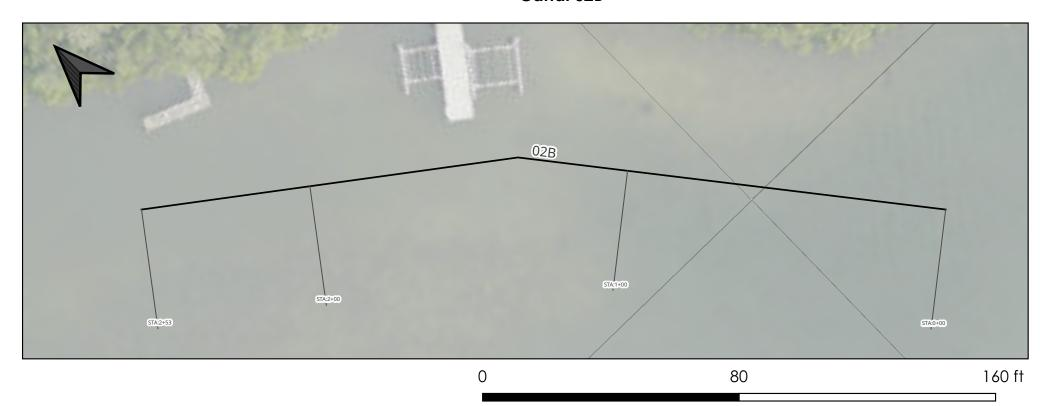
Survey Info

Survey Date	Volume	Survey Type
Mar 2024	110 cy	SB Profile
2019	212 cy	Est. from OPCC (Taylor)

*Volume presented represents total volume to permitted design. If no permitted design exists, volumes are based on maintenance plan below.

Limiting Depth at last Survey: -3.4 ft MLW at STA 1+30

Canal 02B



Maintenance Plan

Maintained Width: 15 FT

Maintained Depth: -5.00 MLW

Monitoring Frenquency: 1 year

Dredging Required: Yes

Min Dredge Target: -4.75 MLW

Number of Segments: Determine during future

project

Dredge Length: Determine during future project

Additonal Work:

Nav. Score After

<u>Maintenance</u>

Current

Completed

С

Α-

Maintenance Goal

Vessel

<u>Transiting</u>

Length: 24 ft

A - Unrestricted

Beam: 9 ft

Draft: 3.5 ft

Meeting

A - Unrestricted

Maneuvering
B - As expected

Work Status

Designed: Yes

Permitted: Partially

Mitigated: Not Confirmed

Funded: No

Anticipated Completion: TBD

03



Canal Group: 1 Subdivision: SLEEPY LAGOON PARK

Funding Category: Blue Cross Streets: Shinbone Aly / Juan Anasco Dr.

Existing Conditions: -

Primary Usage: Mooring/Dockage

Density of Water Access: 90%

Noted Damage to Structures: No

Notable Exposures: None

Impediments: Dock/Lift, Overgrowth

Avg Vessel Beam: 7 - 10 ft

Avg Vessel Draft: 2 - 4 ft

Mapped Seagrass: None

Mapped

Date of Last Field Assessment: 14-Mar-24

<u>Design Parameters</u>

Existing Permit Info

Permit Depth: -4 MLW

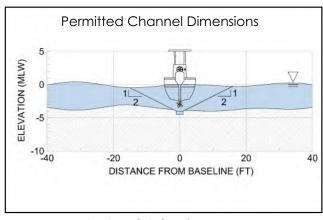
Permit Width: 2 FT

Placement Area: N/A

Existing Permits: FDEP: 58-01637883-002/41-0380753-001-EI

Permit Expiration: 9/18/2025

Length of Canal: 850 ft



Last Maintained: xx-xxxx

Navigation Score -

Canal Nav Score		
Max with Current Design Current Score		
C D		

Transiting: F - Not Navigable

Meeting/Overtaking: F - Not Navigable

Maneuvering/docking: F - Not Navigable

Marker Density: None

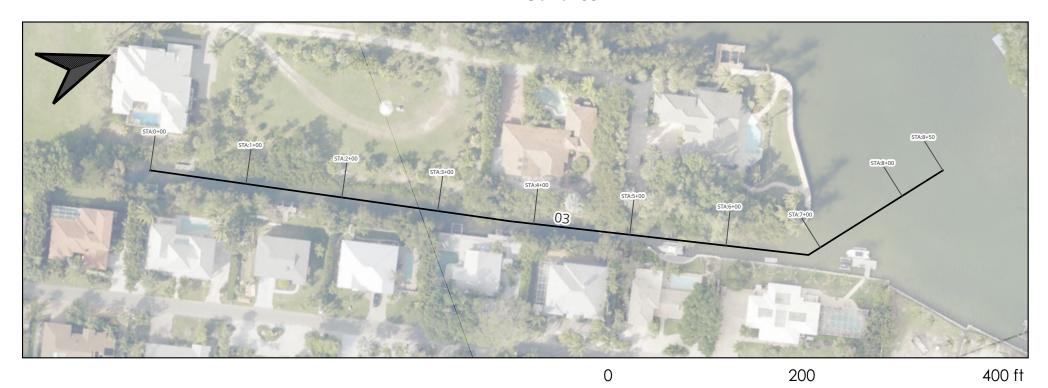
Notes:

Survey Info

Survey Date	Volume	Survey Type
Mar 2024	440 cy	SB Profile
2019	425 cy	Est. from OPCC (Taylor)

*Volume presented represents total volume to permitted design. If no permitted design exists, volumes are based on maintenance plan below.

Limiting Depth at last Survey: -1.8 ft MLW at STA 4+60



Maintenance Plan

Maintained Width: 15 FT

Maintained Depth: -4.00 MLW

Monitoring Frenquency: 1 year

Dredging Required: Yes

Min Dredge Target: -3.75 MLW

Number of Segments: Determine during future

project

Dredge Length: Determine during future project

Additional Work:

Nav. Score After

<u>Maintenance</u>

Current

Completed

D



C

Maintenance Goal

Vessel

Iransiting

Length: 24 ft

B - As expected

Beam: 9 ft

Draft: 3.5 ft

Meeting

C - local knowledge

<u>Maneuvering</u>

D - Conditionally Restricted

Work Status

Designed: Yes

Permitted: Partially

Mitigated: Not Confirmed

Funded: No

Anticipated Completion: TBD

04



Canal Group: 1 Subdivision: SLEEPY LAGOON PARK

Funding Category: Blue Cross Streets: Juan Anasco Dr. / eE Narvaez Dr.

Existing Conditions: -

Primary Usage: Mooring/Dockage

Density of Water Access: 90%

Noted Damage to Structures: No

Notable Exposures: None Impediments: Overgrowth Avg Vessel Beam: 7 - 10 ft

Avg Vessel Draft: 2 - 4 ft

Mapped Seagrass: None

Mapped

Date of Last Field Assessment: 14-Mar-24

<u>Design Parameters</u>

Existing Permit Info

Permit Depth: -5 MLW

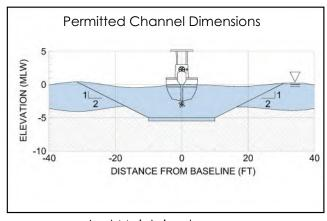
Permit Width: 20 FT

Placement Area: N/A

Existing Permits: FDEP: 58-01637883-002

Permit Expiration: 8/8/2007

Length of Canal: 1238 ft



Last Maintained: xx-xxxx

Navigation Score

<u>Canal Nav Score</u>		
Max with Current Design Current Score		
A-	В	

Transiting: B - As expected

Meeting/Overtaking: B - As expected

Maneuvering/docking: B - As expected

Marker Density: None

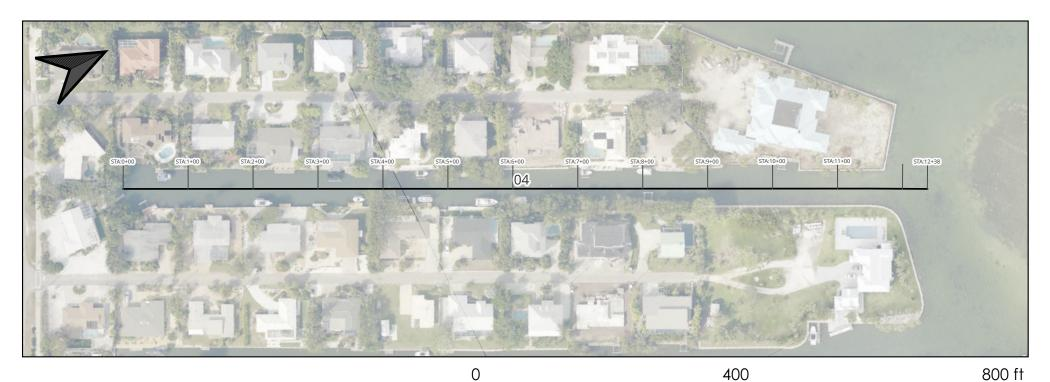
Notes:

Survey Info

Survey Date	Volume	Survey Type
Mar 2024	439 cy	SB Profile
2019	613 cy	Est. from OPCC (Taylor)

*Volume presented represents total volume to permitted design. If no permitted design exists, volumes are based on maintenance plan below.

Limiting Depth at last Survey: -3.5 ft MLW at STA 0+80



Maintenance Plan

Maintained Width: 20 FT

Maintained Depth: -5.00 MLW

Monitoring Frenquency: 1 year

Dredging Required: Yes

Min Dredge Target: -4.75 MLW

Number of Segments: Determine during future

project

Dredge Length: Determine during future project

Additional Work:

Nav. Score After

<u>Maintenance</u>

Current

Completed

В

Α-

Maintenance Goal

Vessel

Iransiting

Length: 24 ft

A - Unrestricted

Beam: 9 ft

Draft: 3.5 ft

Meeting

A - Unrestricted

Maneuvering
B - As expected

Work Status

Designed: Yes

Permitted: No

Mitigated: Not Confirmed

Funded: No

Anticipated Completion: TBD

05



Canal Group: 1 Subdivision: SLEEPY LAGOON PARK

Funding Category: Blue Cross Streets: De Navaez Dr. / Bayview Dr.

Existing Conditions: -

Primary Usage: Mooring/Dockage

Density of Water Access: 90%

Noted Damage to Structures: No

Notable Exposures: None

Impediments: None

Avg Vessel Beam: 7 - 10 ft

Avg Vessel Draft: 2 - 4 ft

Mapped Seagrass: None

Mapped

Date of Last Field Assessment: 14-Mar-24

<u>Design Parameters</u>

Existing Permit Info

Permit Depth: -5 MLW

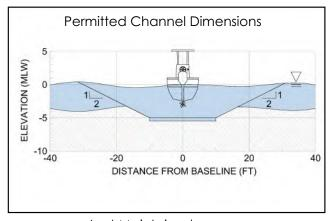
Permit Width: 20 FT

Placement Area: N/A

Existing Permits: FDEP: 58-01637883-001

Permit Expiration: 3/30/2005

Length of Canal: 1380 ft



Last Maintained: xx-xxxx

Navigation Score -

Canal Nav Score		
Max with Current Design Current Sc		
l B	C-	

Transiting: C - local knowledge

Meeting/Overtaking: C - local knowledge

Maneuvering/docking: D - Conditionally Restricted

Marker Density: None

Notes:

Survey Info

Survey Date	Volume	Survey Type
Mar 2024	1,207 cy	SB Profile
2019	640 cy	Est. from OPCC (Taylor)

*Volume presented represents total volume to permitted design. If no permitted design exists, volumes are based on maintenance plan below.

Limiting Depth at last Survey: -2.1 ft MLW at STA 0+32



Maintenance Plan

Maintained Width: 20 FT

Maintained Depth: -5.00 MLW

Monitoring Frenquency: 1 year

Dredging Required: Yes

Min Dredge Target: -4.75 MLW

Number of Segments: Determine during future

project

Dredge Length: Determine during future project

Additional Work:

Nav. Score After

Maintenance

Current

Completed

C

 \Longrightarrow

В

Maintenance Goal

<u>Vessel</u>

<u>Iransiting</u>

Length: 24 ft

A - Unrestricted

Beam: 9 ft

Draft: 3.5 ft

Meeting

B - As expected

Maneuvering
C - local knowledge

Work Status

Designed: Yes

Permitted: No

Mitigated: Not Confirmed

Funded: No

Anticipated Completion: TBD



Canal Group: 1 Subdivision: BAYVIEW ESTATES

Cross Streets: Bayview Dr. Funding Category: Blue

Existing Conditions: -

Primary Usage: Mooring/Dockage Avg Vessel Beam: 7 - 10 ft

Density of Water Access: 90% Avg Vessel Draft: 2 - 4 ft

Noted Damage to Structures: No Mapped Seagrass: Yes

Notable Exposures: None Impediments: Overgrowth

Date of Last Field Assessment: 14-Mar-24

<u>Design Parameters</u>

Existing Permit Info

Permit Depth: -4 MLW

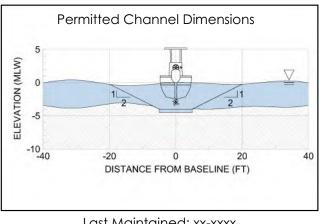
Permit Width: 10 FT and 4 FT

Placement Area: N/A

Existing Permits: FDEP: 58-01637883-001/41-0380753-001-EI

Permit Expiration: 9/18/2025

Length of Canal: 1506 ft



Last Maintained: xx-xxxx

Navigation Score

Canal Nav Score		
Max with Current Design Current Score		
В	D+	

Transiting: D - Conditionally Restricted

Meeting/Overtaking: D - Conditionally Restricted

Maneuvering/docking: D - Conditionally Restricted

Marker Density: None

Notes:

Survey Info

Survey Date	Volume	Survey Type
Mar 2024	555 cy	SB Profile
2019	532 cy	Est. from OPCC (Taylor)

*Volume presented represents total volume to permitted design. If no permitted design exists, volumes are based on maintenance plan below.

Limiting Depth at last Survey: -2.6 ft MLW at STA 4+25



Maintenance Plan

Maintained Width: 15 FT

Maintained Depth: -4.00 MLW

Monitoring Frenquency: 1 year

Dredging Required: Yes

Min Dredge Target: -3.75 MLW

Number of Segments: Determine during future

project

Dredge Length: Determine during future project

Additional Work: Mangrove trimming

Nav. Score After

<u>Maintenance</u>

Current

Completed

D+

=>

В

Maintenance Goal

Vessel

<u>Transiting</u>

Length: 24 ft

A - Unrestricted

Beam: 9 ft

Draft: 3.5 ft

Meeting

B - As expected

Maneuvering

B - As expected

Work Status

Designed: Yes

Permitted: Partially

Mitigated: Not Confirmed

Funded: No

Anticipated Completion: TBD



Canal Group: 1 Subdivision: BAYVIEW ESTATES

Funding Category: Blue Cross Streets:

Existing Conditions: -

Primary Usage: Transit Avg Vessel Beam: 7 - 10 ft

Density of Water Access: 0% Avg Vessel Draft: 2 - 4 ft

Noted Damage to Structures: No Mapped Seagrass: None

Notable Exposures: None Mapped

Impediments: None

Date of Last Field Assessment: 14-Mar-24

<u>Design Parameters</u>

Existing Permit Info

Permit Depth: -5 MLW

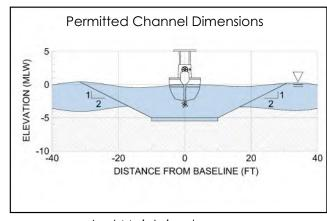
Permit Width: 20 FT

Placement Area: N/A

Existing Permits: FDEP: 58-01637883-001

Permit Expiration: 3/30/2005

Length of Canal: 749 ft



Last Maintained: xx-xxxx

Navigation Score

Canal Nav Score		
Max with Current Design Current Sco		
A-	B-	

Transiting: B - As expected

Meeting/Overtaking: A - Unrestricted

Maneuvering/docking: A - Unrestricted

Marker Density: None

Notes:

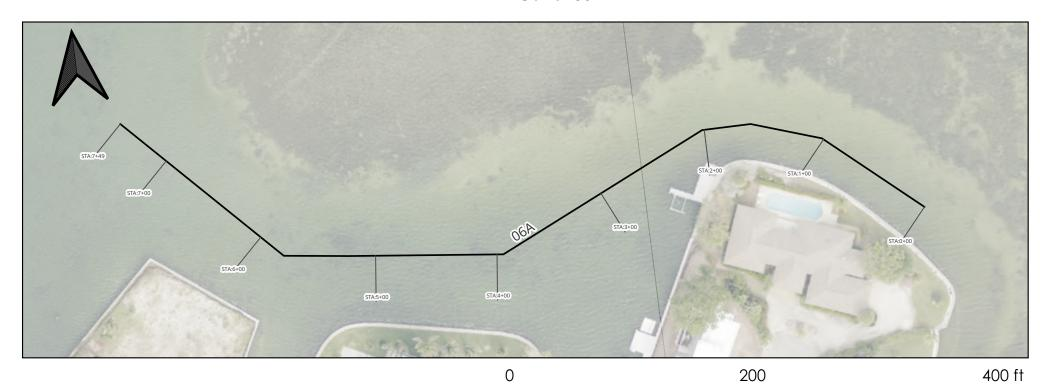
Survey Info

Survey Date	Volume	Survey Type
Mar 2024	254 cy	SB Profile
2019	395 cy	Est. from OPCC (Taylor)

*Volume presented represents total volume to permitted design. If no permitted design exists, volumes are based on maintenance plan below.

Limiting Depth at last Survey: -3.6 ft MLW at STA 1+00

Canal 06A



Maintenance Plan

Maintained Width: 20 FT

Maintained Depth: -5.00 MLW

Monitoring Frenquency: 1 year

Dredging Required: Yes

Min Dredge Target: -4.75 MLW

Number of Segments: Determine during future

project

Dredge Length: Determine during future project

Additonal Work:

Nav. Score After

<u>Maintenance</u>

Current

Completed

B-

 \Longrightarrow

A-

Maintenance Goal

Vessel

<u>Iransiting</u>

Length: 24 ft

A - Unrestricted

Beam: 9 ft

Draft: 3.5 ft

Meeting

A - Unrestricted

Maneuvering
A - Unrestricted

Work Status

Designed: Yes

Permitted: No

Mitigated: Not Confirmed

Funded: No

Anticipated Completion: TBD

07



Canal Group: 1 Subdivision: SLEEPY LAGOON PARK NO 2

Funding Category: Blue Cross Streets: Lyons Ln / Norton St.

Existing Conditions: -

Primary Usage: Mooring/Dockage

Density of Water Access: 90%

Noted Damage to Structures: No

Notable Exposures: None Impediments: Dock/Lift

Avg Vessel Beam: 7 - 10 ft

Avg Vessel Draft: 2 - 4 ft

Mapped Seagrass: None

Mapped

Date of Last Field Assessment: 14-Mar-24

<u>Design Parameters</u>

Existing Permit Info

Permit Depth: -5 MLW

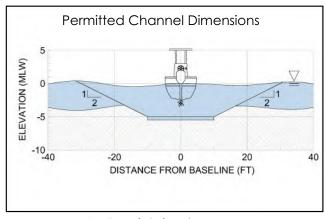
Permit Width: 20 FT

Placement Area: N/A

Existing Permits: FDEP: 58-01637883-001

Permit Expiration: 3/30/2005

Length of Canal: 1918 ft



Last Maintained: xx-xxxx

Navigation Score -

<u>Canal Nav Score</u>		
Max with Current Design Current Sci		
B-	С	

Transiting: B - As expected

Meeting/Overtaking: C - local knowledge

Maneuvering/docking: D - Conditionally Restricted

Marker Density: None

Notes:

Survey Info

Survey Date	Volume	Survey Type
Mar 2024	159 cy	SB Profile
2019	1,037 cy	Est. from OPCC (Taylor)

*Volume presented represents total volume to permitted design. If no permitted design exists, volumes are based on maintenance plan below.

Limiting Depth at last Survey: -4.1 ft MLW at STA 18+40



Maintenance Plan

Maintained Width: 20 FT

Maintained Depth: -5.00 MLW

Monitoring Frenquency: 1 year

Dredging Required: Yes

Min Dredge Target: -4.75 MLW

Number of Segments: Determine during future

project

Dredge Length: Determine during future project

Additional Work: Dredging only required at

entrance

Nav. Score After

<u>Maintenance</u>

Current

Completed

C

 \Longrightarrow

B-

Maintenance Goal

Vessel

<u>Iransiting</u>

Length: 24 ft

A - Unrestricted

Beam: 9 ft

Draft: 3.5 ft

Meeting

B - As expected

Maneuvering C - local knowledge

Work Status

Designed: Yes

Permitted: No

Mitigated: Not Confirmed

Funded: No

Anticipated Completion: TBD

07A



Canal Group: 1 Subdivision: SLEEPY LAGOON PARK NO 2

Funding Category: Blue Cross Streets: Bayside Perimieter Canal Surrounding Norton St. / Marbury Ln /

Pennfield St

Existing Conditions: -

Primary Usage: Transit Avg Vessel Beam: 7 - 10 ft

Density of Water Access: 0% Avg Vessel Draft: 2 - 4 ft

Noted Damage to Structures: No Mapped Seagrass: None

Notable Exposures: Current, Waves, Wind

Mapped

Impediments: None

Date of Last Field Assessment: 14-Mar-24

<u>Design Parameters</u>

Existing Permit Info

Permit Depth: N/A

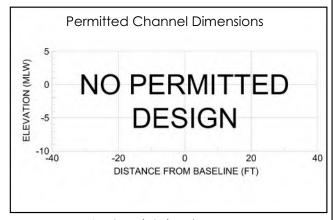
Permit Width: N/A

Placement Area: N/A

Existing Permits: No Permit History

Permit Expiration: N/A

Length of Canal: 1357 ft



Last Maintained: xx-xxxx

Navigation Score

Canal Nav Score		
Max with Current Design Current Sco		
B-	D+	

Transiting: F - Not Navigable

Meeting/Overtaking: F - Not Navigable

Maneuvering/docking: F - Not Navigable

Marker Density: None

Notes: Alignment shift completed

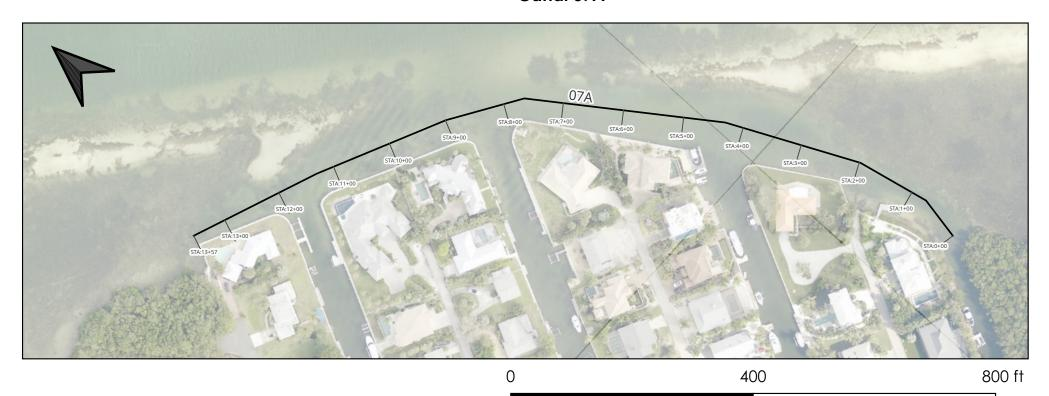
Survey Info

Survey Date	Volume	Survey Type
Mar 2024	598 cy	SB Profile
2019	978 cy	Est. from OPCC (Taylor)

*Volume presented represents total volume to permitted design. If no permitted design exists, volumes are based on maintenance plan below.

Limiting Depth at last Survey: -2.3 ft MLW at STA 0+21

Canal 07A



Maintenance Plan

Maintained Width: 20 FT

Maintained Depth: -5.00 MLW

Monitoring Frenquency: 1 year

Dredging Required: Yes

Min Dredge Target: -4.75 MLW

Number of Segments: Determine during future

project

Dredge Length: Determine during future project

Additional Work: Channel re-aligned 6/5/2024.

Nav. Score After

<u>Maintenance</u>

Current

Completed

D+

=>

В

Maintenance Goal

<u>Vessel</u>

<u>Iransiting</u>

Length: 24 ft

A - Unrestricted

Beam: 9 ft

Draft: 3.5 ft

Meeting

A - Unrestricted

Maneuvering
B - As expected

Work Status

Designed: No

Permitted: No

Mitigated: Not Confirmed

Funded: No

Anticipated Completion: TBD

80



Canal Group: 1 Subdivision: SLEEPY LAGOON PARK NO 2

Funding Category: Blue Cross Streets: Norton St. / Marbury Ln

Existing Conditions: -

Primary Usage: Mooring/Dockage

Density of Water Access: 90%

Noted Damage to Structures: No

Notable Exposures: None

Impediments: Dock/Lift, Overgrowth

Avg Vessel Beam: 7 - 10 ft

Avg Vessel Draft: 2 - 4 ft

Mapped Seagrass: None

Mapped

Date of Last Field Assessment: 14-Mar-24

<u>Design Parameters</u>

Existing Permit Info

Permit Depth: -5 MLW

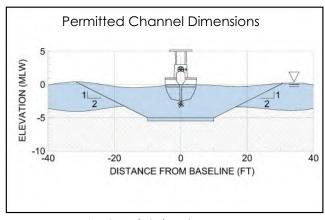
Permit Width: 20 FT

Placement Area: N/A

Existing Permits: FDEP: 58-01637883-001

Permit Expiration: 3/30/2005

Length of Canal: 2065 ft



Last Maintained: xx-xxxx

Navigation Score -

<u>Canal Nav Score</u>		
Max with Current Design Current Score		
B-	С	

Transiting: B - As expected

Meeting/Overtaking: C - local knowledge

Maneuvering/docking: D - Conditionally Restricted

Marker Density: None

Notes: Combine with 8A

Survey Info

Survey Date	Volume	Survey Type
Mar 2024	366 cy	SB Profile
2019	1,020 cy	Est. from OPCC (Taylor)

*Volume presented represents total volume to permitted design. If no permitted design exists, volumes are based on maintenance plan below.

Limiting Depth at last Survey: -3.7 ft MLW at STA 17+70



Maintenance Plan

Maintained Width: 20 FT

Maintained Depth: -5.00 MLW

Monitoring Frenquency: 1 year

Dredging Required: Yes

Min Dredge Target: -4.75 MLW

Number of Segments: Determine during future

project

Dredge Length: Determine during future project

Additonal Work:

Nav. Score After

<u>Maintenance</u>

Current

Completed

С

□>

B-

Maintenance Goal

Vessel

<u>Iransiting</u>

Length: 24 ft

A - Unrestricted

Beam: 9 ft

Draft: 3.5 ft

Meeting

B - As expected

Maneuvering
C - local knowledge

Work Status

Designed: Yes

Permitted: No

Mitigated: Not Confirmed

Funded: No

Anticipated Completion: TBD

08A



Canal Group: 1 Subdivision:

Funding Category: Blue Cross Streets:

Existing Conditions: -

Primary Usage: Transit

Density of Water Access: 0%

Noted Damage to Structures: No

Notable Exposures: Current, Waves, Wind

Impediments: None

Avg Vessel Beam: 7 - 10 ft

Avg Vessel Draft: 2 - 4 ft

Mapped Seagrass: None

Mapped

Date of Last Field Assessment: 14-Mar-24

<u>Design Parameters</u>

Existing Permit Info

Permit Depth: -5 MLW


Permit Width: 20 FT

Placement Area: N/A

Existing Permits: FDEP: 58-01637883-001

Permit Expiration:

Length of Canal: 0 ft



Last Maintained: xx-xxxx

Navigation Score -

Canal Nav Score			
Max with Current Design Current Score			
B-	C-		

Transiting: B - As expected

Meeting/Overtaking: B - As expected

Maneuvering/docking: C - local knowledge

Marker Density: None

Notes: Combine with Canal 8

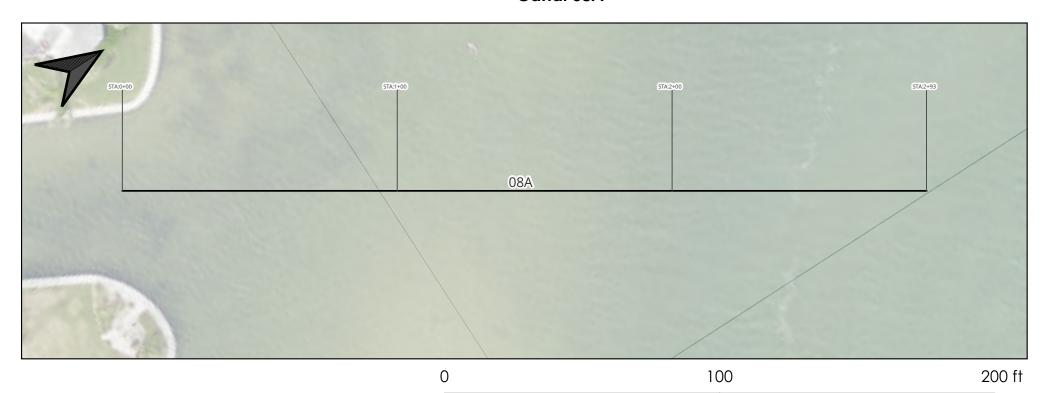
Survey Info

Survey Date	Volume	Survey Type
Mar 2024	32 cy	SB Profile
2019	су	Est. from OPCC (Taylor)

*Volume presented represents total volume to permitted design. If no permitted design exists, volumes are based on maintenance plan below.

Limiting Depth at last Survey: -3.7 ft MLW at STA 0+00

Canal 08A



Maintenance Plan

Maintained Width: N/A

Maintained Depth: N/A

Monitoring Frenquency: N/A

Dredging Required: N/A

Min Dredge Target: N/A

Number of Segments: N/A

Dredge Length: N/A

Additonal Work: Canal 8A has been combined

with canal 8

Nav. Score After

<u>Maintenance</u>

Current

Completed

C-

 \Rightarrow

В

Maintenance Goal

Vessel

<u>Iransitina</u>

Length: 24 ft

A - Unrestricted

Beam: 9 ft

Draft: 3.5 ft

Meeting

A - Unrestricted

Maneuvering
B - As expected

Work Status -

Designed: No

Permitted: No

Mitigated: Not Confirmed

Funded: No

Anticipated Completion: TBD

09



Canal Group: 1 Subdivision: SLEEPY LAGOON PARK NO 2

Funding Category: Blue Cross Streets: Marbury Ln / Penfield St.

Existing Conditions: -

Primary Usage: Mooring/Dockage

Density of Water Access: 90%

Noted Damage to Structures: No

Notable Exposures: None Impediments: Dock/Lift

Avg Vessel Beam: 7 - 10 ft

Avg Vessel Draft: 2 - 4 ft

Mapped Seagrass: None

Mapped

Date of Last Field Assessment: 14-Mar-24

<u>Design Parameters</u>

Existing Permit Info

Permit Depth: -5 MLW

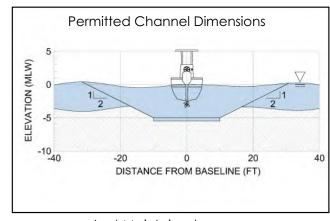
Permit Width: 20 FT

Placement Area: N/A

Existing Permits: FDEP: 58-01637883-001

Permit Expiration: 3/30/2005

Length of Canal: 1480 ft



Last Maintained: xx-xxxx

Navigation Score

Canal Nav Score			
Max with Current Design Current Score			
B-	B-		

Transiting: A - Unrestricted

Meeting/Overtaking: B - As expected

Maneuvering/docking: C - local knowledge

Marker Density: None

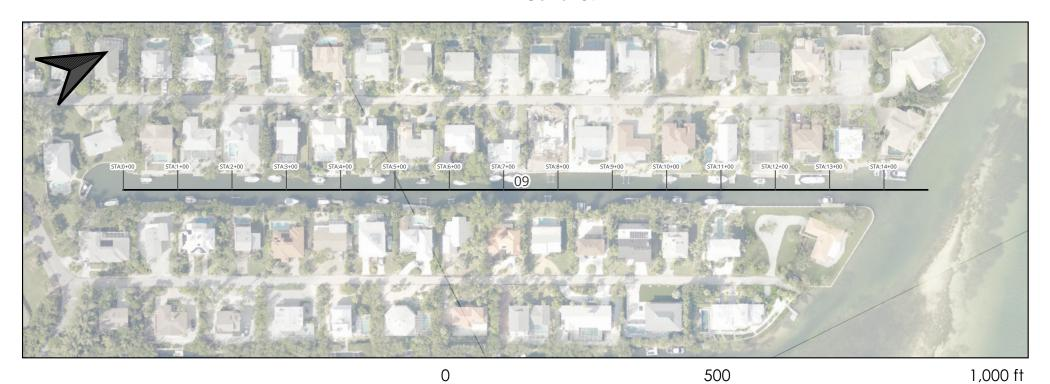
Notes:

Survey Info

Survey Date	Volume	Survey Type
Mar 2024	17 cy	SB Profile
2019	779 cy	Est. from OPCC (Taylor)

*Volume presented represents total volume to permitted design. If no permitted design exists, volumes are based on maintenance plan below.

Limiting Depth at last Survey: -4.7 ft MLW at STA 13+60



Maintenance Plan

Maintained Width: 20 FT

Maintained Depth: -5.00 MLW

Monitoring Frenquency: 1 year

Dredging Required: None

Min Dredge Target: -4.75 MLW

Number of Segments: 0

Dredge Length: 0 FT

Additonal Work:

Nav. Score After

<u>Maintenance</u>

Current

Completed

В.

_>

B-

Maintenance Goal

Vessel

<u>Iransiting</u>

Length: 24 ft

A - Unrestricted

Beam: 9 ft

Draft: 3.5 ft

Meeting

B - As expected

Maneuvering
C - local knowledge

Work Status

Designed: Yes

Permitted: No

Mitigated: Not Confirmed

Funded: No

Anticipated Completion: TBD

10



Canal Group: 1 Subdivision: SLEEPY LAGOON PARK NO 3

Funding Category: Blue Cross Streets: Penfield St.

Existing Conditions: -

Primary Usage: Mooring/Dockage

Density of Water Access: 50%

Noted Damage to Structures: No

Notable Exposures: None Impediments: Overgrowth

Avg Vessel Beam: 7 - 10 ft

Avg Vessel Draft: 2 - 4 ft

Mapped Seagrass: None

Mapped

Date of Last Field Assessment: 14-Mar-24

<u>Design Parameters</u>

Existing Permit Info

Permit Depth: -5 MLW

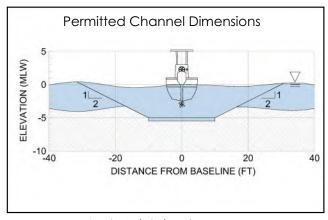
Permit Width: 20 FT

Placement Area: N/A

Existing Permits: FDEP: 58-01637883-001

Permit Expiration: 3/30/2005

Length of Canal: 1085 ft



Last Maintained: xx-xxxx

Navigation Score

Canal Nav Score			
Max with Current Design Current Score			
B-	D		

Transiting: D - Conditionally Restricted

Meeting/Overtaking: D - Conditionally Restricted

Maneuvering/docking: C - local knowledge

Marker Density: None

Notes:

Survey Info

Survey Date	Volume	Survey Type
Mar 2024	619 cy	SB Profile
2019	499 cy	Est. from OPCC (Taylor)

*Volume presented represents total volume to permitted design. If no permitted design exists, volumes are based on maintenance plan below.

Limiting Depth at last Survey: -2.5 ft MLW at STA 10+70



Maintenance Plan

Maintained Width: 15 FT

Maintained Depth: -5.00 MLW

Monitoring Frenquency: 1 year

Dredging Required: Yes

Min Dredge Target: -4.75 MLW

Number of Segments: Determine during future

project

Dredge Length: Determine during future project

Additional Work: Channel re-alignment 6/5/2024

Nav. Score After

<u>Maintenance</u>

Current

Completed

D

B-

Maintenance Goal

<u>Vessel</u>

<u>Iransiting</u>

Length: 24 ft

A - Unrestricted

Beam: 9 ft

Draft: 3.5 ft

Meeting

A - Unrestricted

Maneuvering

B - As expected

Work Status

Designed: Yes

Permitted: No

Mitigated: Not Confirmed

Funded: No

Anticipated Completion: TBD

1 1



Canal Group: 2 Subdivision: HARBOUR VILLA CLUB AT THE BUCCANEER / Dream Island

Funding Category: Blue Cross Streets: Dream Island Pl. / Dream Island Rd.

Existing Conditions: -

Primary Usage: Mooring/Dockage, Transit

Density of Water Access: 60%

Noted Damage to Structures: No

Notable Exposures: Waves, Wind

Impediments: None

Avg Vessel Beam: 10+ ft

Avg Vessel Draft: 4+ ft

Mapped Seagrass: None

Mapped

Date of Last Field Assessment: 14-Mar-24

<u>Design Parameters</u>

Existing Permit Info

Permit Depth: N/A

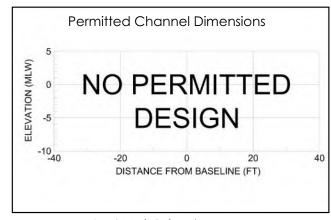
Permit Width: N/A

Placement Area: N/A

Existing Permits: No Permit History

Permit Expiration: N/A

Length of Canal: 2192 ft



Last Maintained: xx-xxxx

Navigation Score -

Canal Nav Score			
Max with Current Design Current Score			
C+	C-		

Transiting: C - local knowledge

Meeting/Overtaking: C - local knowledge

Maneuvering/docking: D - Conditionally Restricted

Marker Density: Adequate

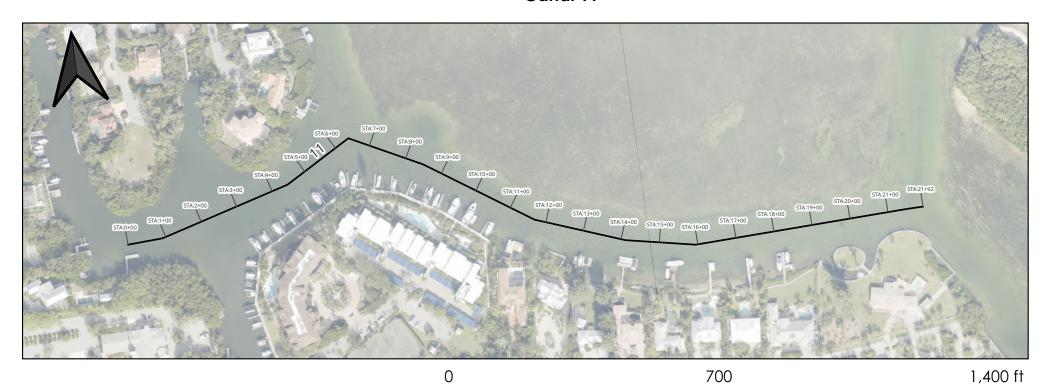
Notes:

Survey Info

Survey Date	Volume	Survey Type
Mar 2024	2 cy	SB Profile
2019	1,747 cy	Est. from OPCC (Taylor)

*Volume presented represents total volume to permitted design. If no permitted design exists, volumes are based on maintenance plan below.

Limiting Depth at last Survey: -4.9 ft MLW at STA 2+57



Maintenance Plan

Maintained Width: 40 FT

Maintained Depth: -5.00 MLW

Monitoring Frenquency: 2 years

Dredging Required: None

Min Dredge Target: -4.75 MLW

Number of Segments: 0

Dredge Length: 0 FT

Additional Work:

Nav. Score After

<u>Maintenance</u>

Current

Completed

C.

 \Longrightarrow

В

Maintenance Goal

Vessel

Iransiting

Length: 35 ft

B - As expected

Beam: 14 ft

Draft: 5.5 ft

Meeting

B - As expected

Maneuvering
C - local knowledge

Work Status

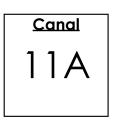
Designed: No

Permitted: No

Mitigated: Not Confirmed

Funded: No

Anticipated Completion: TBD





Canal Group: 2 Subdivision: DREAM ISLAND

Funding Category: Cross Streets: Dream Island Rd.

Red/Bue

Existing Conditions: -

Primary Usage: Mooring/Dockage, Transit

Avg Vessel Beam: 10+ ft

Density of Water Access: 30% Avg Vessel Draft: 4+ ft

Noted Damage to Structures: No Mapped Seagrass: None

Notable Exposures: Wind

Impediments: None

Date of Last Field Assessment: 14-Mar-24

<u>Design Parameters</u>

Existing Permit Info

Permit Depth: -5 MLW

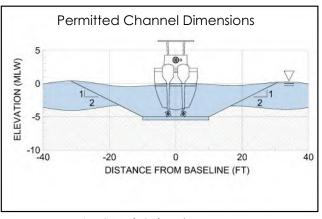
Permit Width: 20 FT

Placement Area: N/A

Existing Permits: FDEP: 58-01637883-002

Permit Expiration: 8/8/2007

Length of Canal: 2641 ft



Last Maintained: xx-xxxx

Navigation Score -

Canal Nav Score		
Max with Current Design Current Score		
B-	C+	
	_	

Transiting: B - As expected

Meeting/Overtaking: C - local knowledge

Maneuvering/docking: C - local knowledge

Marker Density: Adequate

Survey Info

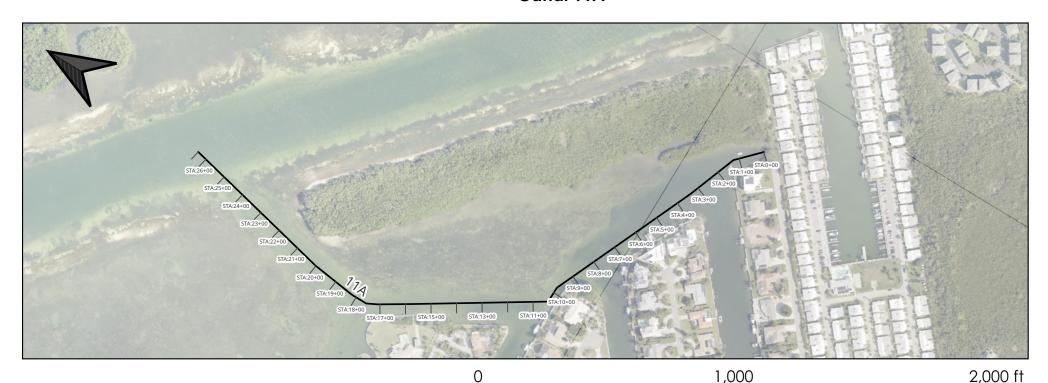
Survey Date	Volume	Survey Type
Mar 2024	44 cy	SB Profile
2019	2,123 cy	Est. from OPCC (Taylor)

*Volume presented represents total volume to permitted design. If no permitted design exists, volumes are based on maintenance plan below.

Limiting Depth at last Survey: -2.5 ft MLW at STA 0+15

Notes: Recommend adjusting most inbound marker location (Southeastern most)

Canal 11A



Maintenance Plan

Maintained Width: 20 FT

Maintained Depth: -5.00 MLW

Monitoring Frenquency: 2 years

Dredging Required: None

Min Dredge Target: -4.75 MLW

Number of Segments: 0

Dredge Length: 0 FT

Additonal Work: Consider deeper/wider design

in the future

Nav. Score After

<u>Maintenance</u>

Current

Completed

C+

•

B-

Maintenance Goal

Vessel

<u>Transiting</u>

Length: 35 ft

B - As expected

Beam: 14 ft

Draft: 5.5 ft

Meeting

B - As expected

Maneuvering
C - local knowledge

Work Status

Designed: Yes

Permitted: No

Mitigated: Not Confirmed

Funded: No

Anticipated Completion: TBD

Canal 11B



Canal Group: 2 Subdivision: HARRIS BAYOU

Funding Category: Blue Cross Streets:

Existing Conditions: -

Primary Usage: Mooring/Dockage

Density of Water Access: 60% Avg Vessel Draft: 2 - 4 ft

Noted Damage to Structures: No Mapped Seagrass: None

Notable Exposures: None

Impediments: None

Date of Last Field Assessment: 14-Mar-24

<u>Design Parameters</u>

Existing Permit Info

Permit Depth: N/A

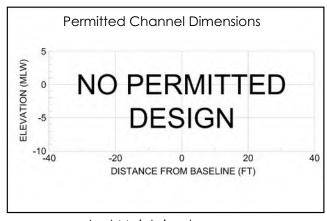
Permit Width: N/A

Placement Area: N/A

Existing Permits: No Permit History

Permit Expiration: N/A

Length of Canal: 405 ft



Avg Vessel Beam: 7 - 10 ft

Last Maintained: xx-xxxx

Navigation Score -

Canal Nav Score		
Max with Current Design Current Score		
A-	A-	

Transiting: A - Unrestricted

Meeting/Overtaking: A - Unrestricted

Maneuvering/docking: B - As expected

Marker Density: None

Notes:

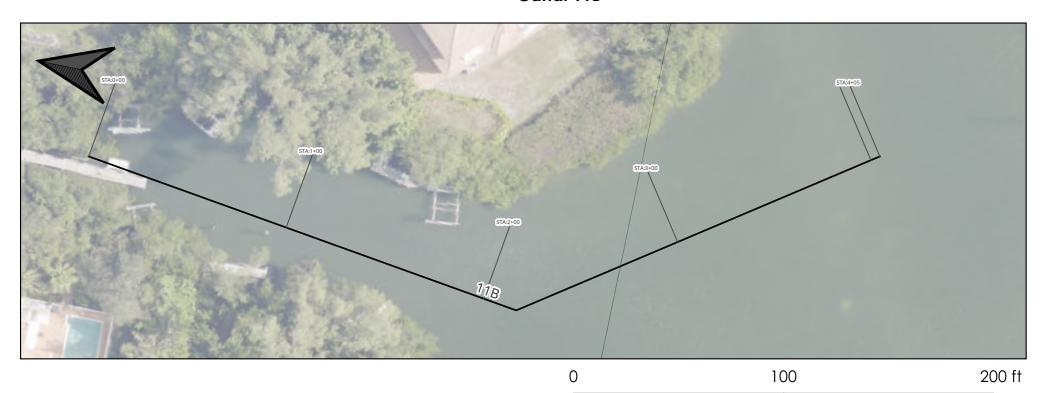
Survey Info

Survey Date	Volume	Survey Type
Mar 2024	18 cy	SB Profile
2019	543 cy	Est. from OPCC (Taylor)

*Volume presented represents total volume to permitted design. If no permitted design exists, volumes are based on maintenance plan below.

Limiting Depth at last Survey: -4.7 ft MLW at STA 0+57

Canal 11B



Maintenance Plan

Maintained Width: 20 FT

Maintained Depth: -5.00 MLW

Monitoring Frenquency: 2 years

Dredging Required: None

Min Dredge Target: -4.75 MLW

Number of Segments: 0

Dredge Length: 0 FT

Additional Work: Could alter alignment for more

gradual transition between 11 and 11B

Nav. Score After

Maintenance

Current

Completed

Α-



Α-

Maintenance Goal

Vessel

<u>Iransitina</u>

Length: 24 ft

A - Unrestricted

Beam: 9 ft

Draft: 3.5 ft

Meeting

A - Unrestricted

Maneuvering
B - As expected

Work Status -

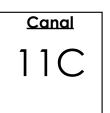
Designed: No

Permitted: No

Mitigated: Not Confirmed

Funded: No

Anticipated Completion: TBD





Canal Group: 2 Subdivision: HARRIS BAYOU

Funding Category: Blue Cross Streets:

Existing Conditions: -

Primary Usage: Mooring/Dockage

Density of Water Access: 60%

Noted Damage to Structures: No

Notable Exposures: Waves, Wind

Impediments: None

Avg Vessel Beam: 7 - 10 ft

Avg Vessel Draft: 2 - 4 ft

Mapped Seagrass: None

Mapped

Date of Last Field Assessment: 14-Mar-24

<u>Design Parameters</u>

Existing Permit Info

Permit Depth: N/A


Permit Width: N/A

Placement Area: N/A

Existing Permits: No Permit History

Permit Expiration: N/A

Length of Canal: 888 ft



Last Maintained: xx-xxxx

Navigation Score -

<u>Canal Nav Score</u>		
Max with Current Design Current Score		
В	В	

Transiting: A - Unrestricted

Meeting/Overtaking: B - As expected

Maneuvering/docking: C - local knowledge

Marker Density: None

Notes:

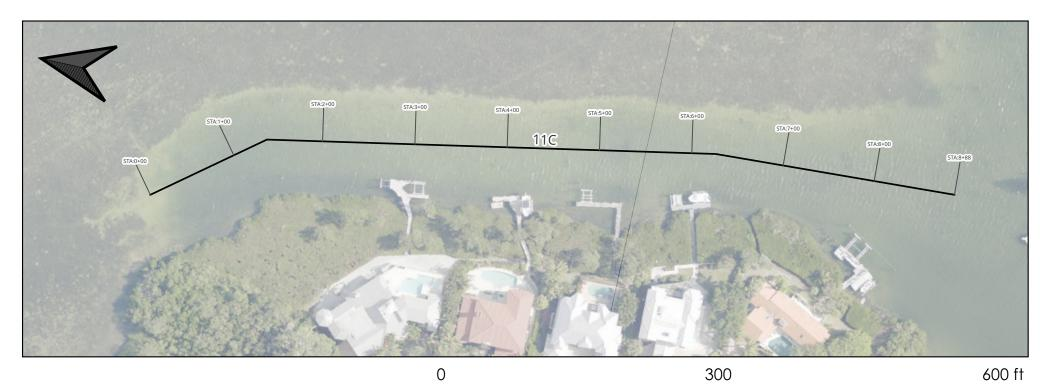
Survey Info

Survey Date	Volume	Survey Type
Mar 2024	82 cy	SB Profile
2019	638 cy	Est. from OPCC (Taylor)

*Volume presented represents total volume to permitted design. If no permitted design exists, volumes are based on maintenance plan below.

Limiting Depth at last Survey: -4.9 ft MLW at STA 4+40

Canal 11C



Maintenance Plan

Maintained Width: 20 FT

Maintained Depth: -5.00 MLW

Monitoring Frenquency: 2 years

Dredging Required: None

Min Dredge Target: -4.75 MLW

Number of Segments: 0

Dredge Length: 0 FT

Additonal Work: Channel between 0+00 and

2+00 should not be maintained

Nav. Score After

<u>Maintenance</u>

Current

Completed

В

В

Maintenance Goal

Vessel

Iransiting

Length: 24 ft

A - Unrestricted

Beam: 9 ft

Draft: 3.5 ft

Meeting

B - As expected

Maneuvering
C - local knowledge

Work Status

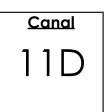
Designed: No

Permitted: No

Mitigated: Not Confirmed

Funded: No

Anticipated Completion: TBD





Canal Group: 2 Subdivision: HARRIS BAYOU

Funding Category: Blue Cross Streets:

Existing Conditions: -

Primary Usage: Mooring/Dockage

Density of Water Access: 90% Avg Vessel Draft: 2 - 4 ft

Noted Damage to Structures: No Mapped Seagrass: None

Notable Exposures: None Mapped

Impediments: None

Date of Last Field Assessment: 14-Mar-24

<u>Design Parameters</u>

Existing Permit Info

Permit Depth: N/A

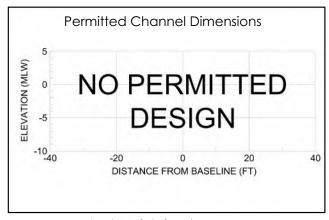
Permit Width: N/A

Placement Area: N/A

Existing Permits: No Permit History

Permit Expiration: N/A

Length of Canal: 615 ft



Avg Vessel Beam: 7 - 10 ft

Last Maintained: xx-xxxx

Navigation Score -

Canal Nav Score		
Max with Current Design Current Score		
A-	A-	

Transiting: A - Unrestricted

Meeting/Overtaking: A - Unrestricted

Maneuvering/docking: B - As expected

Marker Density: None

Notes:

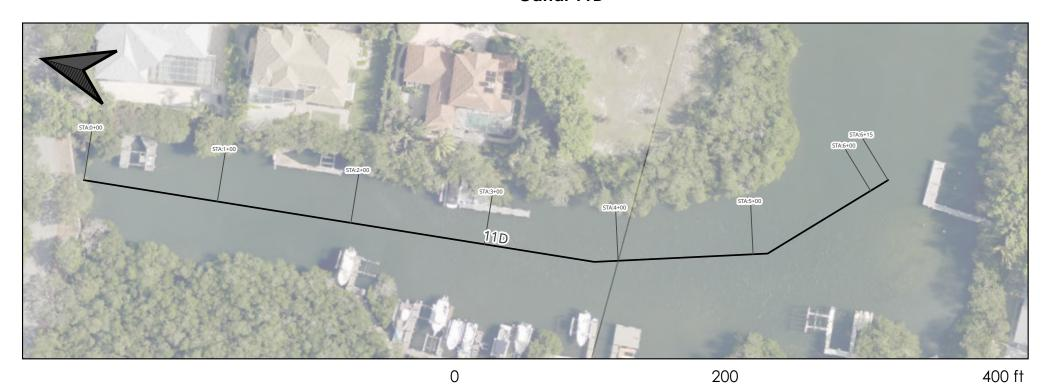
Survey Info

Survey Date	Volume	Survey Type
Mar 2024	14 cy	SB Profile
2019	209 cy	Est. from OPCC (Taylor)

*Volume presented represents total volume to permitted design. If no permitted design exists, volumes are based on maintenance plan below.

Limiting Depth at last Survey: -4.5 ft MLW at STA 0+13

Canal 11D



Maintenance Plan

Maintained Width: 20 FT

Maintained Depth: -5.00 MLW

Monitoring Frenquency: 2 years

Dredging Required: None

Min Dredge Target: -4.75 MLW

Number of Segments: 0

Dredge Length: 0 FT

Additonal Work:

Nav. Score After

<u>Maintenance</u>

Current

Completed

Α-



Α-

Maintenance Goal

Vessel

 $\underline{\text{Iransiting}}$

Length: 24 ft

A - Unrestricted

Beam: 9 ft

Draft: 3.5 ft

Meeting

A - Unrestricted

Maneuvering

B - As expected

Work Status

Designed: No

Permitted: No

Mitigated: Not Confirmed

Funded: No

Anticipated Completion: TBD

12



Canal Group: 2 Subdivision: DREAM ISLAND

Funding Category: Blue Cross Streets: Dream Island Rd. / Emerald Harbor Dr.

Existing Conditions: -

Primary Usage: Mooring/Dockage, Transit

Density of Water Access: 90%

Noted Damage to Structures: No

Notable Exposures: Wind

Impediments: None

Avg Vessel Beam: 10+ ft

Avg Vessel Draft: 4+ ft

Mapped Seagrass: None

Mapped

Date of Last Field Assessment: 14-Mar-24

<u>Design Parameters</u>

Existing Permit Info

Permit Depth: -5 MLW

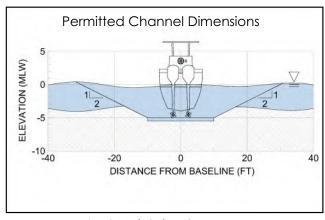
Permit Width: 20 Ft

Placement Area: N/A

Existing Permits: FDEP: 58-01637883-001

Permit Expiration: 3/30/2005

Length of Canal: 1686 ft



Last Maintained: xx-xxxx

Navigation Score

Canal Nav Score		
Max with Current Design Current Score		
B-	C-	

Transiting: C - local knowledge

Meeting/Overtaking: C - local knowledge

Maneuvering/docking: D - Conditionally Restricted

Marker Density: None

Notes:

Survey Info

Survey Date	Volume	Survey Type
Mar 2024	0 cy	SB Profile
2019	1,416 cy	Est. from OPCC (Taylor)

*Volume presented represents total volume to permitted design. If no permitted design exists, volumes are based on maintenance plan below.

Limiting Depth at last Survey: -4.9 ft MLW at STA 8+75



Maintenance Plan

Maintained Width: 20 FT

Maintained Depth: -5.00 MLW

Monitoring Frenquency: 2 years

Dredging Required: None

Min Dredge Target: -4.75 MLW

Number of Segments: 0

Dredge Length: 0 FT

Additional Work:

Nav. Score After

<u>Maintenance</u>

Current

Completed

C

B-

Maintenance Goal

Vessel

<u>Iransiting</u>

Length: 35 ft

B - As expected

Beam: 14 ft

Draft: 5.5 ft

Meeting

B - As expected

Maneuvering
C - local knowledge

Work Status

Designed: Yes

Permitted: No

Mitigated: Not Confirmed

Funded: No

Anticipated Completion: TBD

13



Canal Group: 2 Subdivision: EMERALD HARBOR

Funding Category: Blue Cross Streets: Emerald Harbor Dr. / Old Compass Rd.

Existing Conditions: -

Primary Usage: Mooring/Dockage

Density of Water Access: 90%

Noted Damage to Structures: No

Notable Exposures: Wind

Impediments: None

Avg Vessel Beam: 10+ ft

Avg Vessel Draft: 4+ ft

Mapped Seagrass: None

Mapped

Date of Last Field Assessment: 14-Mar-24

<u>Design Parameters</u>

Existing Permit Info

Permit Depth: -5 MLW


Permit Width: 20 FT

Placement Area: N/A

Existing Permits: FDEP: 58-01637883-001

Permit Expiration: 3/30/2005

Length of Canal: 1319 ft



Last Maintained: xx-xxxx

Navigation Score -

<u>Canal Nav Score</u>		
Max with Current Design Current Score		
B-	B-	

Transiting: C - local knowledge

Meeting/Overtaking: C - local knowledge

Maneuvering/docking: D - Conditionally Restricted

Marker Density: None

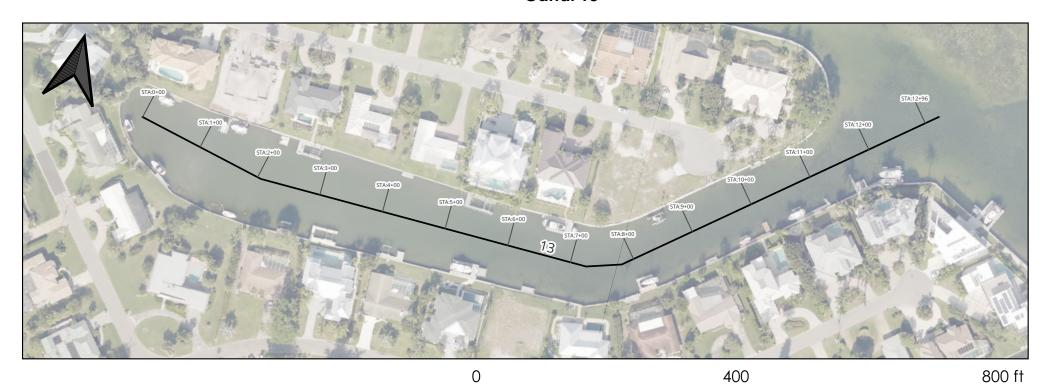
Notes:

Survey Info

Survey Date	Volume	Survey Type
Mar 2024	0 cy	SB Profile
2019	1,233 cy	Est. from OPCC (Taylor)

*Volume presented represents total volume to permitted design. If no permitted design exists, volumes are based on maintenance plan below.

Limiting Depth at last Survey: -4.9 ft MLW at STA 0+00



Maintenance Plan

Maintained Width: 20 FT

Maintained Depth: -5.00 MLW

Monitoring Frenquency: 2 years

Dredging Required: None

Min Dredge Target: -4.75 MLW

Number of Segments: 0

Dredge Length: 0 FT

Additonal Work:

Nav. Score After

Maintenance

Current

Completed

B-

 \Longrightarrow

B-

Maintenance Goal

Vessel

<u>Transiting</u>

Length: 35 ft

B - As expected

Beam: 14 ft

Draft: 5.5 ft

Meeting

B - As expected

Maneuvering
C - local knowledge

Work Status -

Designed: Yes

Permitted: No

Mitigated: Not Confirmed

Funded: No

Anticipated Completion: TBD

14



Canal Group: 2 Subdivision: EMERALD HARBOR

Funding Category: Blue Cross Streets: Old Compass Rd. / Binnacle Point Dr.

Existing Conditions: -

Primary Usage: Mooring/Dockage

Density of Water Access: 90%

Noted Damage to Structures: No

Notable Exposures: Wind

Impediments: None

Avg Vessel Beam: 10+ ft

Avg Vessel Draft: 4+ ft

Mapped Seagrass: None

Mapped

Date of Last Field Assessment: 14-Mar-24

<u>Design Parameters</u>

Existing Permit Info

Permit Depth: -5 MLW

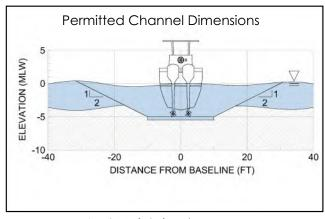
Permit Width: 20 FT

Placement Area: N/A

Existing Permits: USACE: 20000050

Permit Expiration: 7/20/2026

Length of Canal: 1488 ft



Last Maintained: xx-xxxx

Navigation Score -

Canal Nav Score		
Max with Current Design Current Sc		
B-	B-	

Transiting: B - As expected

Meeting/Overtaking: B - As expected

Maneuvering/docking: C - local knowledge

Marker Density: None

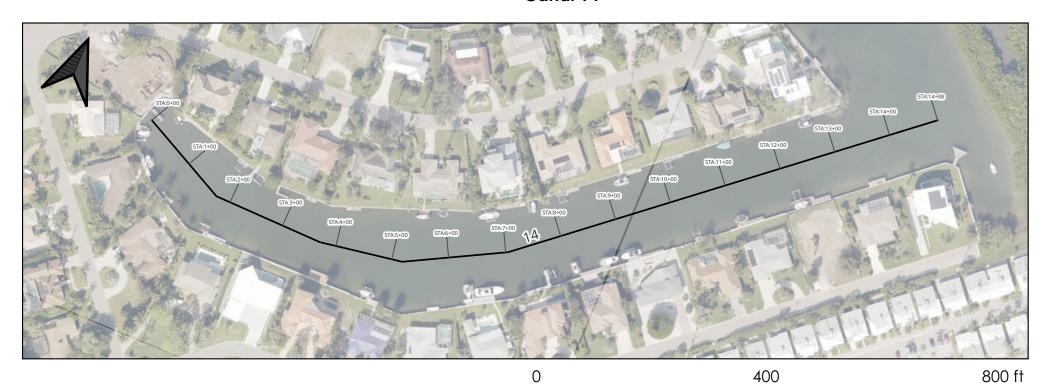
Notes:

Survey Info

Survey Date	Volume	Survey Type
Mar 2024	0 cy	SB Profile
2019	1,499 cy	Est. from OPCC (Taylor)

*Volume presented represents total volume to permitted design. If no permitted design exists, volumes are based on maintenance plan below.

Limiting Depth at last Survey: -5.9 ft MLW at STA 0+41



Maintenance Plan

Maintained Width: 20 FT

Maintained Depth: -5.00 MLW

Monitoring Frenquency: 2 years

Dredging Required: None

Min Dredge Target: -4.75 MLW

Number of Segments: 0

Dredge Length: 0 FT

Additonal Work:

Nav. Score After

<u>Maintenance</u>

Current

Completed

B-

 \Rightarrow

B-

Maintenance Goal

Vessel

<u>Iransiting</u>

Length: 35 ft

B - As expected

Beam: 14 ft

Draft: 5.5 ft

Meeting

B - As expected

Maneuvering
C - local knowledge

Work Status -

Designed: Yes

Permitted: No

Mitigated: Not Confirmed

Funded: No

Anticipated Completion: TBD

14B



Canal Group: 2 Subdivision: SPANISH MAIN YACHT CLUB

Funding Category: Blue Cross Streets: Spanish Dr. N. / Spanish Dr. S.

Existing Conditions: -

Primary Usage: Mooring/Dockage

Density of Water Access: 90%

Noted Damage to Structures: No

Notable Exposures: Waves, Wind

Impediments: None

Avg Vessel Beam: 10+ ft

Avg Vessel Draft: 4+ ft

Mapped Seagrass: None

Mapped

Date of Last Field Assessment: 14-Mar-24

<u>Design Parameters</u>

Existing Permit Info

Permit Depth: N/A

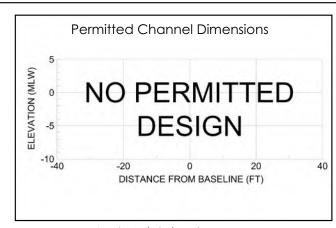
Permit Width: N/A

Placement Area: N/A

Existing Permits: No Permit History

Permit Expiration: N/A

Length of Canal: 1260 ft



Last Maintained: xx-xxxx

Navigation Score -

Canal Nav Score			
Max with Current Design Current Score			
B+	B+		

Transiting: A - Unrestricted

Meeting/Overtaking: A - Unrestricted

Maneuvering/docking: B - As expected

Marker Density: Adequate

Notes:

Survey Info

Survey Date	Volume	Survey Type
Mar 2024	0 cy	SB Profile
2019	1,072 cy	Est. from OPCC (Taylor)

*Volume presented represents total volume to permitted design. If no permitted design exists, volumes are based on maintenance plan below.

Limiting Depth at last Survey: -7.8 ft MLW at STA 8+70

Canal 14B



Maintenance Plan

Maintained Width: 20 FT

Maintained Depth: -5.00 MLW

Monitoring Frenquency: 2 years

Dredging Required: None

Min Dredge Target: -4.75 MLW

Number of Segments: 0

Dredge Length: 0 FT

Additional Work:

Nav. Score After

<u>Maintenance</u>

Current

Completed

B+

=>

B+

Maintenance Goal

Vessel

<u>Iransiting</u>

Length: 35 ft

A - Unrestricted

Beam: 14 ft

Draft: 5.5 ft

Meeting

A - Unrestricted

Maneuvering

B - As expected

Work Status

Designed: No

Permitted: No

Mitigated: Not Confirmed

Funded: No

Anticipated Completion: TBD

canal 15N



Canal Group: 2 Subdivision: Grand Mariner On Longboat Key / SLEEPY LAGOON

Funding Category: Blue Cross Streets: Dream Island Pl.

Existing Conditions: -

Primary Usage: Mooring/Dockage

Density of Water Access: 90%

Noted Damage to Structures: No

Notable Exposures: None

Impediments: None

Avg Vessel Beam: 7 - 10 ft

Avg Vessel Draft: 2 - 4 ft

Mapped Seagrass: None

Mapped

Date of Last Field Assessment: 14-Mar-24

<u>Design Parameters</u>

Existing Permit Info

Permit Depth: -5 MLW

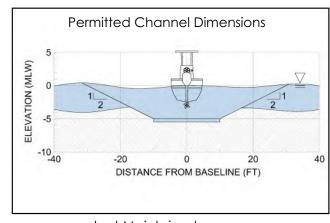
Permit Width: 20 FT

Placement Area: N/A

Existing Permits: FDEP: 58-01637883-001

Permit Expiration: 3/30/2005

Length of Canal: 816 ft



Last Maintained: xx-xxxx

Navigation Score -

Canal Nav Score			
Max with Current Design Current Scor			
A-	В		

Transiting: B - As expected

Meeting/Overtaking: B - As expected

Maneuvering/docking: B - As expected

Marker Density: None

Notes:

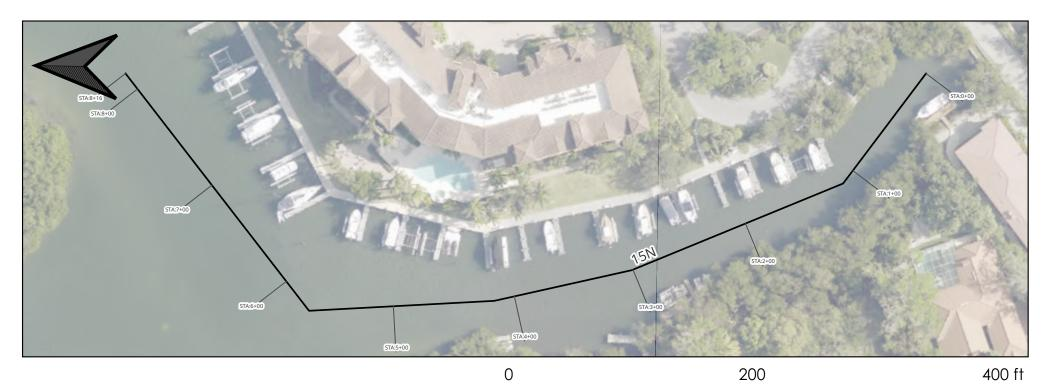
Survey Info

Survey Date	Volume	Survey Type
Mar 2024	28 cy	SB Profile
2019	356 cy	Est. from OPCC (Taylor)

*Volume presented represents total volume to permitted design. If no permitted design exists, volumes are based on maintenance plan below.

Limiting Depth at last Survey: -4.3 ft MLW at STA 1+00

Canal 15N



Maintenance Plan

Maintained Width: 20 FT

Maintained Depth: -5.00 MLW

Monitoring Frenquency: 2 years

Dredging Required: None

Min Dredge Target: -4.75 MLW

Number of Segments: 0

Dredge Length: 0 FT

Additional Work:

Nav. Score After

<u>Maintenance</u>

Current

Completed

В

>

Α-

Maintenance Goal

Vessel

<u>Transiting</u>

Length: 24 ft

A - Unrestricted

Beam: 9 ft

Draft: 3.5 ft

Meeting

A - Unrestricted

Maneuvering
B - As expected

Work Status

Designed: Yes

Permitted: No

Mitigated: Not Confirmed

Funded: No

Anticipated Completion: TBD

15S



Canal Group: 2 Subdivision: EMERALD HARBOR

Funding Category: Blue Cross Streets: Gulf of Mexico Dr. / Binnacle Point Dr.

Existing Conditions: -

Primary Usage: Mooring/Dockage

Density of Water Access: 90%

Noted Damage to Structures: No

Notable Exposures: None

Impediments: None

Avg Vessel Beam: 7 - 10 ft

Avg Vessel Draft: 2 - 4 ft

Mapped Seagrass: None

Mapped

Date of Last Field Assessment: 14-Mar-24

<u>Design Parameters</u>

Existing Permit Info

Permit Depth: -5 MLW


Permit Width: 20 FT

Placement Area: N/A

Existing Permits: FDEP: 58-01637883-001

Permit Expiration: 3/30/2005

Length of Canal: 1753 ft



Last Maintained: xx-xxxx

Navigation Score -

<u>Canal Nav Score</u>		
Max with Current Design Current Sco		
A-	Α-	
,	, ,	

Transiting: A - Unrestricted

Meeting/Overtaking: A - Unrestricted

Maneuvering/docking: B - As expected

Marker Density: None

Notes:

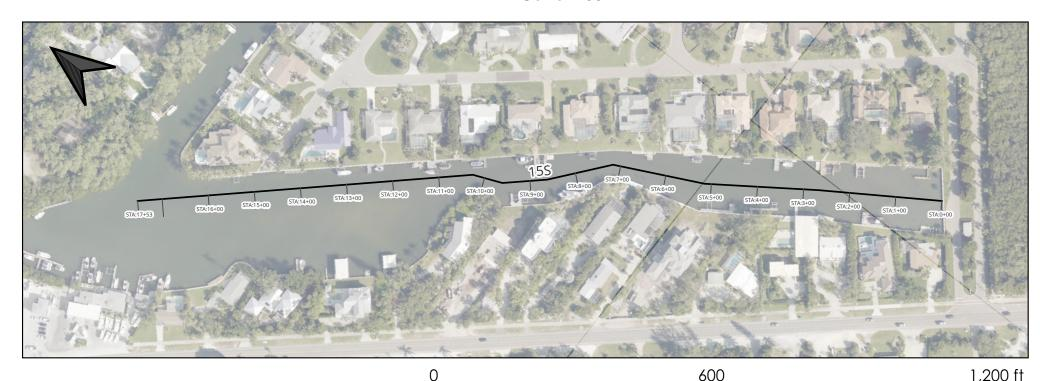
Survey Info

Survey Date	Volume	Survey Type
Mar 2024	0 cy	SB Profile
2019	977 cy	Est. from OPCC (Taylor)

*Volume presented represents total volume to permitted design. If no permitted design exists, volumes are based on maintenance plan below.

Limiting Depth at last Survey: -5 ft MLW at STA 9+87

Canal 15S



<u>Maintenance Plan</u>

Maintained Width: 20 FT

Maintained Depth: -5.00 MLW

Monitoring Frenquency: 2 years

Dredging Required: None

Min Dredge Target: -4.75 MLW

Number of Segments: 0

Dredge Length: 0 FT

Additonal Work:

Nav. Score After

<u>Maintenance</u>

Current

Completed

Α-

 \Longrightarrow

Α-

Maintenance Goal

Vessel

Iransiting

Length: 24 ft

A - Unrestricted

Beam: 9 ft

Draft: 3.5 ft

Meeting

A - Unrestricted

Maneuvering

B - As expected

Work Status

Designed: Yes

Permitted: No

Mitigated: Not Confirmed

Funded: No

Anticipated Completion: TBD

Canal 15W



Canal Group: 2 Subdivision: EMERALD HARBOR

Funding Category: Blue Cross Streets:

Existing Conditions: -

Primary Usage: Mooring/Dockage, Transit

Density of Water Access: 90%

Noted Damage to Structures: No

Notable Exposures: Wind

Impediments: None

Avg Vessel Beam: 10+ ft

Avg Vessel Draft: 4+ ft

Mapped Seagrass: None

Mapped

Date of Last Field Assessment: 14-Mar-24

<u>Design Parameters</u>

Existing Permit Info

Permit Depth: N/A

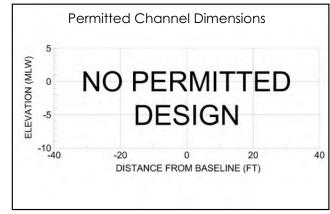
Permit Width: N/A

Placement Area: N/A

Existing Permits: No Permit History

Permit Expiration: N/A

Length of Canal: 1036 ft



Last Maintained: xx-xxxx

Navigation Score -

Canal Nav Score			
Max with Current Design Current Scor			
C+	D		

Transiting: B - As expected

Meeting/Overtaking: B - As expected

Maneuvering/docking: B - As expected

Marker Density: None

Notes:

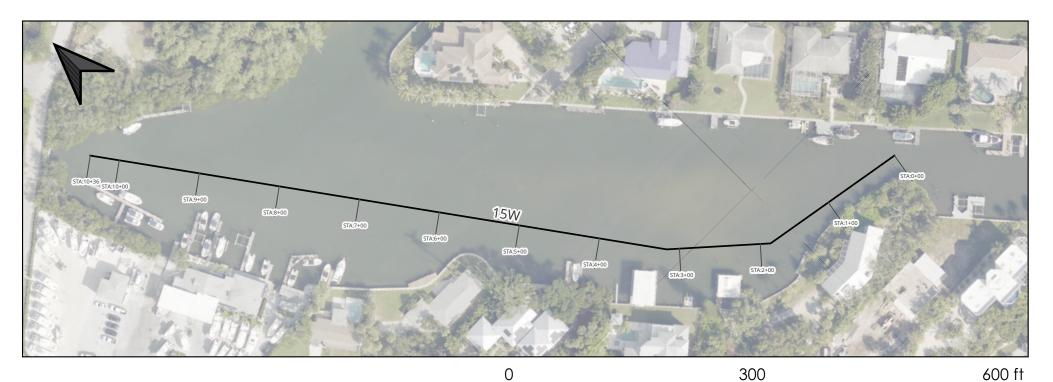
Survey Info

Survey Date	Volume	Survey Type
Mar 2024	102 cy	SB Profile
2019	917 cy	Est. from OPCC (Taylor)

*Volume presented represents total volume to permitted design. If no permitted design exists, volumes are based on maintenance plan below.

Limiting Depth at last Survey: -4.1 ft MLW at STA 8+15

Canal 15W



Maintenance Plan

Maintained Width: 20 FT

Maintained Depth: -5.00 MLW

Monitoring Frenquency: 2 years

Dredging Required: None

Min Dredge Target: -4.75 MLW

Number of Segments: 0

Dredge Length: 0 FT

Additonal Work: Recommend maintaining a

basin around the marina

Nav. Score After

<u>Maintenance</u>

Current

Completed

D

C+

Maintenance Goal

Vessel

<u>Transiting</u>

Length: 35 ft

A - Unrestricted

Beam: 14 ft

Draft: 5.5 ft

Meeting

A - Unrestricted

Maneuvering
A - Unrestricted

Work Status

Designed: No

Permitted: No

Mitigated: Not Confirmed

Funded: No

Anticipated Completion: TBD

16



Canal Group: 2 Subdivision: CEDARS EAST CONDO / LONGBOAT KEY

Funding Category: Blue Cross Streets: Evergreen Way / Jungle Queen Way

Existing Conditions:

Primary Usage: Mooring/Dockage

Density of Water Access: 90%

Noted Damage to Structures: No

Notable Exposures: Waves, Wind

Impediments: Overgrowth, Shoal

Avg Vessel Beam: 7 - 10 ft

Avg Vessel Draft: 2 - 4 ft

Mapped Seagrass: None

Mapped

Date of Last Field Assessment: 14-Mar-24

<u>Design Parameters</u>

Existing Permit Info

Permit Depth: -5 MLW

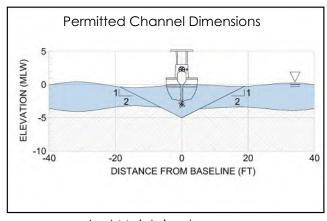
Permit Width: V Cut

Placement Area: N/A

Existing Permits: FDEP: 58-01637883-001

Permit Expiration: 3/30/2005

Length of Canal: 1730 ft



Last Maintained: xx-xxxx

Navigation Score -

Canal Nav Score		
Max with Current Design Current Sco		
C+	D-	

Transiting: F - Not Navigable

Meeting/Overtaking: F - Not Navigable

Maneuvering/docking: F - Not Navigable

Marker Density: None

Survey Info

Survey Date	Volume	Survey Type
Mar 2024	857 cy	SB Profile
2019	630 cy	Est. from OPCC (Taylor)

*Volume presented represents total volume to permitted design. If no permitted design exists, volumes are based on maintenance plan below.

Limiting Depth at last Survey: -0.9 ft MLW at STA 14+00

Notes: Significant mangrove growth impeding navigation, shoal present at canal entrance



Maintenance Plan

Maintained Width: V cut

Maintained Depth: -5.00 MLW

Monitoring Frenquency: 1 year

Dredging Required: Yes

Min Dredge Target: -4.75 MLW

Number of Segments: Determine during future

project

Dredge Length: Determine during future project

Additional Work: Mangrove trimming required for adequate survey data collection, recommend increasing maintained width for improved level of service

Nav. Score After

Maintenance

Current

Completed

D-

=>

C+

Maintenance Goal

Vessel

<u>Transiting</u>

Length: 24 ft

A - Unrestricted

Beam: 9 ft

Draft: 3.5 ft

Meeting

B - As expected

Maneuvering

D - Conditionally Restricted

Work Status

Designed: Yes

Permitted: No

Mitigated: Not Confirmed

Funded: No

Anticipated Completion: TBD



Canal Group: 2 Subdivision: LONGBOAT KEY

Funding Category: Blue Cross Streets: Bayside Perimeter Canal Surrounding Evergreen Way / Jungle

Queen Way / Tarawitt Dr. / Saint Judes Dr. N / Saint Judes Dr. S.

Existing Conditions:

Primary Usage: Mooring/Dockage, Transit

Density of Water Access: 30%

Noted Damage to Structures: No

Notable Exposures: Waves, Wind

Impediments: None

Avg Vessel Beam: 7 - 10 ft

Avg Vessel Draft: 2 - 4 ft

Mapped Seagrass: None

Mapped

Date of Last Field Assessment: 14-Mar-24

<u>Design Parameters</u>

Existing Permit Info

Permit Depth: -5 MLW

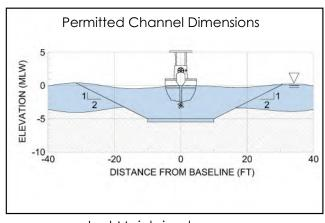
Permit Width: 20 FT

Placement Area: N/A

Existing Permits: WCIND: 62-341.490

Permit Expiration: Needs Approval per Event

Length of Canal: 642 ft



Last Maintained: xx-xxxx

Navigation Score

Canal Nav Score			
Max with Current Design Current Score			
B+	B+		

Transiting: A - Unrestricted

Meeting/Overtaking: A - Unrestricted

Maneuvering/docking: B - As expected

Marker Density: None

Survey Info


Survey Date	Volume	Survey Type
Mar 2024	0 cy	SB Profile
2019	712 cy	Est. from OPCC (Taylor)

*Volume presented represents total volume to permitted design. If no permitted design exists, volumes are based on maintenance plan below.

Limiting Depth at last Survey: -5.5 ft MLW at STA 0+00

Notes: Actual route used by boaters is closer to bulkhead - approximately 20 feet west

Canal 16A



Maintenance Plan

Maintained Width: 20 FT

Maintained Depth: -5.00 MLW

Monitoring Frenquency: 2 years

Dredging Required: None

Min Dredge Target: -4.75 MLW

Number of Segments: 0

Dredge Length: 0 FT

Additional Work: None

Nav. Score After

Maintenance

Current

Completed

B+

=>

B+

Maintenance Goal

Vessel

Iransitina

Length: 24 ft

A - Unrestricted

Beam: 9 ft

Draft: 3.5 ft

Meeting

A - Unrestricted

Maneuvering

B - As expected

Work Status

Designed: Yes

Permitted: No

Mitigated: Not Confirmed

Funded: No

Anticipated Completion: TBD

17



Canal Group: 2 Subdivision: LONGBOAT KEY

Funding Category: Blue Cross Streets: Jungle Queen Way / Tarawitt Dr.

Existing Conditions: -

Primary Usage: Mooring/Dockage

Density of Water Access: 90%

Noted Damage to Structures: No

Notable Exposures: Waves, Wind

Impediments: Dock/Lift

Avg Vessel Beam: 7 - 10 ft

Avg Vessel Draft: 2 - 4 ft

Mapped Seagrass: None

Mapped

Date of Last Field Assessment: 14-Mar-24

<u>Design Parameters</u>

Existing Permit Info

Permit Depth: -3 MLW

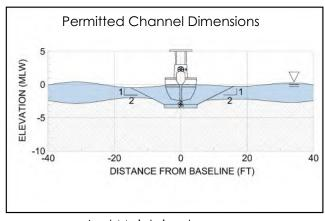
Permit Width: 10 FT

Placement Area: N/A

Existing Permits: FDEP: 58-01637883-001

Permit Expiration: 3/30/2005

Length of Canal: 2351 ft



Last Maintained: xx-xxxx

Navigation Score

Canal Nav Score			
Max with Current Design Current Score			
D	D-		

Transiting: D - Conditionally Restricted

Meeting/Overtaking: F - Not Navigable

Maneuvering/docking: F - Not Navigable

Marker Density: None

Notes: Shoal at entrance

Survey Info

Survey Date	Volume	Survey Type
Mar 2024	38 cy	SB Profile
2019	913 cy	Est. from OPCC (Taylor)

*Volume presented represents total volume to permitted design. If no permitted design exists, volumes are based on maintenance plan below.

Limiting Depth at last Survey: -3 ft MLW at STA 21+25



Maintenance Plan

Maintained Width: 10 FT

Maintained Depth: -3.00 MLW

Monitoring Frenquency: 1 year

Dredging Required: None

Min Dredge Target: -2.75 MLW

Number of Segments: 0

Dredge Length: 0 FT

Additional Work: Recommend expanding to 4 ft

depth during future projects

Nav. Score After

<u>Maintenance</u>

Current

Completed

D-

D

Maintenance Goal

Vessel

<u>Transiting</u>

Length: 24 ft

C - local knowledge

Beam: 9 ft

Draft: 3.5 ft

Meeting

D - Conditionally Restricted

Maneuvering

F - Not Navigable

Work Status

Designed: Yes

Permitted: No

Mitigated: Not Confirmed

Funded: No

Anticipated Completion: TBD

18



Canal Group: 2 Subdivision: LONGBOAT KEY

Funding Category: Blue Cross Streets: Tarawitt Dr. / Saint Judes Dr. N

Existing Conditions: -

Primary Usage: Mooring/Dockage

Density of Water Access: 90% Avg Vessel Draft: 2 - 4 ft

Noted Damage to Structures: Yes - Bowing Seawalls Mapped Seagrass: Yes

Notable Exposures: Waves, Wind

Impediments: Dock/Lift, Overgrowth, Shoal

Date of Last Field Assessment: 14-Mar-24

<u>Design Parameters</u>

Existing Permit Info

Permit Depth: -3 MLW

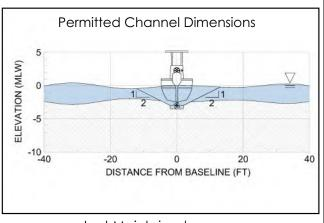
Permit Width: 4 FT and V Cut

Placement Area: N/A

Existing Permits: FDEP: 58-01637883-001 /41-0380753-001-EI

Permit Expiration: 9/18/2025

Length of Canal: 2001 ft



Avg Vessel Beam: 7 - 10 ft

Last Maintained: xx-xxxx

Navigation Score -

Canal Nav Score		
Max with Current Design Current Sco		
D	F	

Transiting: F - Not Navigable

Meeting/Overtaking: F - Not Navigable

Maneuvering/docking: F - Not Navigable

Marker Density: None

Survey Info

Survey Date	Volume	Survey Type
Mar 2024	313 cy	SB Profile
2019	554 cy	Est. from OPCC (Taylor)

*Volume presented represents total volume to permitted design. If no permitted design exists, volumes are based on maintenance plan below.

Limiting Depth at last Survey: -2.1 ft MLW at STA 17+70

Notes: Could not navigate to end of canal due to shoaling and organics. Bowing seawalls.



Maintenance Plan

Maintained Width: 10 FT

Maintained Depth: -3.00 MLW

Monitoring Frenquency: 1 year

Dredging Required: Yes

Min Dredge Target: -2.75 MLW

Number of Segments: Determine during future

project

Dredge Length: Determine during future project

Additional Work: Recommend expanding maintained width at "basins" to improve meeting

and docking ability

Nav. Score After Maintenance

Current

Completed

F

D

Maintenance Goal

Vessel

<u>Transiting</u>

Length: 24 ft

B - As expected

Beam: 9 ft

Draft: 3.5 ft

Meeting

D - Conditionally Restricted

Maneuvering F - Not Navigable

Work Status

Designed: Yes

Permitted: Partially

Mitigated: Not Confirmed

Funded: No

Anticipated Completion: TBD

19



Canal Group: 2 Subdivision: LONGBOAT KEY

Funding Category: Blue Cross Streets: Saint Judes Dr. N. / Saint Judes Dr. S.

Existing Conditions: -

Primary Usage: Mooring/Dockage

Density of Water Access: 90%

Noted Damage to Structures: No

Notable Exposures: Waves, Wind

Impediments: Dock/Lift

Avg Vessel Beam: 7 - 10 ft

Avg Vessel Draft: 2 - 4 ft

Mapped Seagrass: None

Mapped

Date of Last Field Assessment: 14-Mar-24

<u>Design Parameters</u>

Existing Permit Info

Permit Depth: -4.5 MLW

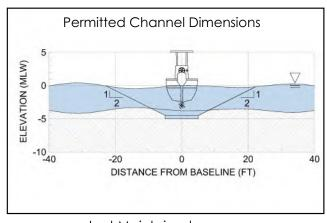
Permit Width: 10 FT

Placement Area: N/A

Existing Permits: FDEP: 58-01637883-001

Permit Expiration: 3/30/2005

Length of Canal: 1642 ft



Last Maintained: xx-xxxx

Navigation Score

Canal Nav Score			
Max with Current Design Current Score			
D+	D-		

Transiting: D - Conditionally Restricted

Meeting/Overtaking: F - Not Navigable

Maneuvering/docking: F - Not Navigable

Marker Density: None

Notes: Shoal at Entrance

Survey Info

Survey Date	Volume	Survey Type
Mar 2024	770 cy	SB Profile
2019	696 cy	Est. from OPCC (Taylor)

*Volume presented represents total volume to permitted design. If no permitted design exists, volumes are based on maintenance plan below.

Limiting Depth at last Survey: -1.8 ft MLW at STA 13+60



Maintenance Plan

Maintained Width: 10 FT

Maintained Depth: -4.50 MLW

Monitoring Frenquency: 1 year

Dredging Required: Yes

Min Dredge Target: -4.25 MLW

Number of Segments: Determine during future

project

Dredge Length: Determine during future project

Additional Work:

Nav. Score After

Maintenance

Current

Completed

D-

 \Longrightarrow

D+

Maintenance Goal

Vessel

<u>Iransiting</u>

Length: 24 ft

B - As expected

Beam: 9 ft

Draft: 3.5 ft

Meeting

C - local knowledge

Maneuvering F - Not Navigable

Work Status

Designed: Yes

Permitted: No

Mitigated: Not Confirmed

Funded: No

Anticipated Completion: TBD

<u>Canal</u>



Canal Group: 3 Subdivision: BAILEY-DOBSON

Cross Streets: Gulf Bay Rd. Funding Category: Blue

Existing Conditions: -

Primary Usage: Recreation

Density of Water Access: 0%

Noted Damage to Structures: No

Notable Exposures: Obstacle, Waves, Wind

Impediments: Overgrowth, Seagrass, Shoal, Structure (revetment,

Breakwater, etc)

Avg Vessel Beam: <7 ft

Avg Vessel Draft: <2 ft

Mapped Seagrass: None

Mapped

Date of Last Field Assessment: 14-Mar-24

<u>Design Parameters</u>

Existing Permit Info

Permit Depth: -5 MLW

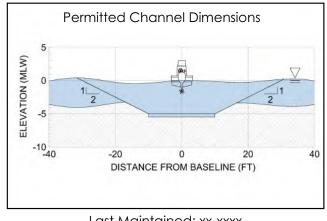
Permit Width: 20 FT

Placement Area: N/A

Existing Permits: USACE: 20000050

Permit Expiration: Needs Approval per Event

Length of Canal: 496 ft



Last Maintained: xx-xxxx

Navigation Score -

Canal Nav Score		
Max with Current Design	Current Score	
В	F	

Transiting: F - Not Navigable

Meeting/Overtaking: F - Not Navigable

Maneuvering/docking: F - Not Navigable

Marker Density: None

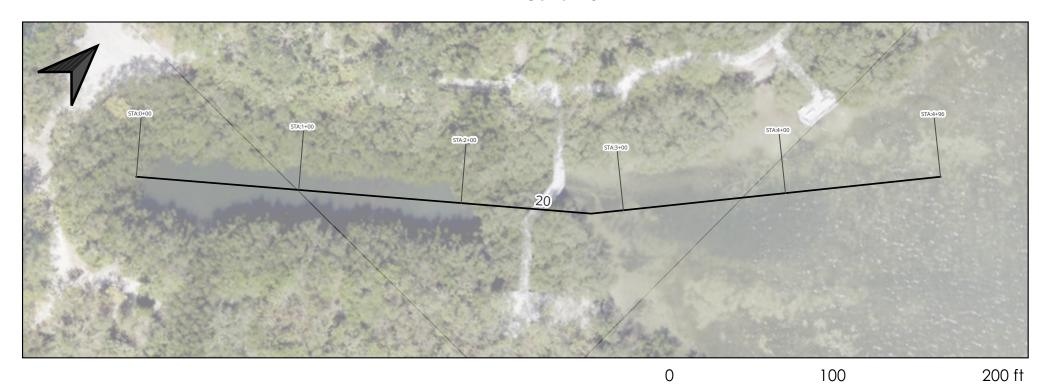
Survey Info

Survey Date	Volume	Survey Type
Mar 2024	779 cy	SB Profile
2019	90 cy	Est. from OPCC (Taylor)

*Volume presented represents total volume to permitted design. If no permitted design exists, volumes are based on maintenance plan below.

Limiting Depth at last Survey: -0.8 ft MLW at STA 4+82

Notes: Cannot access channel. Recommend removing from program



Maintenance Plan

Maintained Width: N/A

Maintained Depth: N/A

Monitoring Frenquency: N/A

Dredging Required: N/A

Min Dredge Target: N/A

Number of Segments: N/A

Dredge Length: N/A

Additional Work: Removed from the program

Nav. Score After

<u>Maintenance</u>

Current

Completed

F

N/A

Maintenance Goal

<u>Vessel</u>

<u>Iransiting</u>

Length: N/A ft

N/A

Beam: N/A ft

Draft: N/A ft

Meeting N/A

Maneuvering N/A

Work Status

Designed: Yes

Permitted: No

Mitigated: Not Confirmed

Funded: No

Anticipated Completion: TBD

canal 20A



Canal Group: 3 Subdivision: BAILEY-DOBSON

Funding Category: Red Cross Streets: Extension of 20 (open water canal) but Gulf Bay Rd.

Existing Conditions:

Primary Usage: Recreation, Transit

Density of Water Access: 0%

Noted Damage to Structures: No

Notable Exposures: Waves, Wind

Impediments: Seagrass, Shoal

Avg Vessel Beam: 7 - 10 ft

Avg Vessel Draft: 2 - 4 ft

Mapped Seagrass: None

Mapped

Date of Last Field Assessment: 14-Mar-24

<u>Design Parameters</u>

Existing Permit Info

Permit Depth: N/A


Permit Width: N/A

Placement Area: N/A

Existing Permits: No Permit History

Permit Expiration: N/A

Length of Canal: 1365 ft



Last Maintained: xx-xxxx

Navigation Score -

Canal Nav Score			
Max with Current Design Current Score			
B+	D-		

Transiting: F - Not Navigable

Meeting/Overtaking: F - Not Navigable

Maneuvering/docking: F - Not Navigable

Marker Density: None

Survey Info


Survey Date	Volume	Survey Type
Mar 2024	1,822 cy	SB Profile
2019	494 cy	Est. from OPCC (Taylor)

*Volume presented represents total volume to permitted design. If no permitted design exists, volumes are based on maintenance plan below.

Limiting Depth at last Survey: -0.6 ft MLW at STA 0+00

Notes: Recommend adding markers if canal will be maintained. Inaccessable at low tide

Canal 20A



Maintenance Plan

Maintained Width: N/A

Maintained Depth: N/A

Monitoring Frenquency: N/A

Dredging Required: N/A

Min Dredge Target: N/A

Number of Segments: N/A

Dredge Length: N/A

Additional Work: Removed from the program

Nav. Score After

<u>Maintenance</u>

Current

Completed

D-

>

N/A

Maintenance Goal

<u>Vessel</u>

<u>Iransiting</u>

Length: N/A ft

N/A

Beam: N/A ft Draft: N/A ft

Meeting N/A

. ,, . .

Maneuvering N/A

Work Status

Designed: No

Permitted: No

Mitigated: Not Confirmed

Funded: No

Anticipated Completion: TBD

<u>Canal</u>

20P



Canal Group: 3 Subdivision: SANDHAMN

Funding Category: Blue Cross Streets: Gulf Bay Rd. / SandHamn Pl.

Existing Conditions: -

Primary Usage: Recreation

Density of Water Access: 0%

Noted Damage to Structures: No

Notable Exposures: Waves, Wind

Impediments: Seagrass, Shoal

Avg Vessel Beam: <7 ft

Avg Vessel Draft: <2 ft

Mapped Seagrass: None

Mapped

Date of Last Field Assessment: 14-Mar-24

<u>Design Parameters</u>

Existing Permit Info

Permit Depth: -5 and -3 MLW

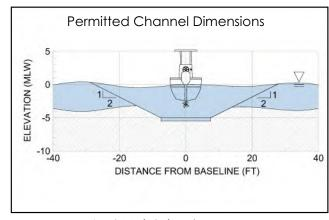
Permit Width: 15 FT and V Cut

Placement Area: N/A

Existing Permits: FDEP: 41-0380753-001-EI

Permit Expiration: 9/18/2025

Length of Canal: 1556 ft



Last Maintained: xx-xxxx

Navigation Score

Canal Nav Score			
Max with Current Design Current Score			
B+	С		

Transiting: C - local knowledge

Meeting/Overtaking: C - local knowledge

Maneuvering/docking: C - local knowledge

Marker Density: None

Notes: No notable channel


Survey Info

Survey Date	Volume	Survey Type
Mar 2024	4,131 cy	SB Profile
2019	650 cy	Est. from OPCC (Taylor)

*Volume presented represents total volume to permitted design. If no permitted design exists, volumes are based on maintenance plan below.

Limiting Depth at last Survey: -0.5 ft MLW at STA 0+40

Canal 20P



Maintenance Plan

Maintained Width: N/A

Maintained Depth: N/A

Monitoring Frenquency: N/A

Dredging Required: N/A

Min Dredge Target: N/A

Number of Segments: N/A

Dredge Length: N/A

Additional Work: Removed from the program

Nav. Score After

<u>Maintenance</u>

Current

Completed

C

 \Longrightarrow

N/A

Maintenance Goal

<u>Vessel</u>

<u>Iransiting</u>

Length: N/A ft

N/A

Beam: N/A ft

Draft: N/A ft

Meeting N/A

Maneuvering N/A

Work Status -

Designed: No

Permitted: Partially

Mitigated: Not Confirmed

Funded: No

Anticipated Completion: TBD

2



Canal Group: 3 Subdivision: SANDHAMN

Funding Category: Blue Cross Streets: Sandhamn Pl.

Existing Conditions: -

Primary Usage: Mooring/Dockage

Density of Water Access: 0%

Noted Damage to Structures:

Notable Exposures: None

Impediments: Overgrowth, Seagrass, Shoal

Avg Vessel Beam:

Avg Vessel Draft:

Mapped Seagrass: None

Mapped

Date of Last Field Assessment: 14-Mar-24

<u>Design Parameters</u>

Existing Permit Info

Permit Depth: -5 MLW

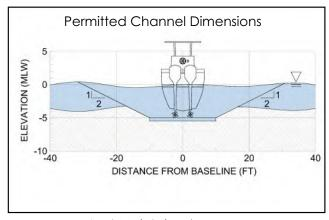
Permit Width: 20 FT

Placement Area: N/A

Existing Permits: USACE: 20000050

Permit Expiration: 7/20/2026

Length of Canal: 235 ft



Last Maintained: xx-xxxx

Navigation Score -

Consol Nov. Consus		
<u>Canal Nav Score</u>		
Max with Current Design Current Sco		
В	F	
	•	

Transiting: F - Not Navigable

Meeting/Overtaking: F - Not Navigable

Maneuvering/docking: F - Not Navigable

Marker Density: None

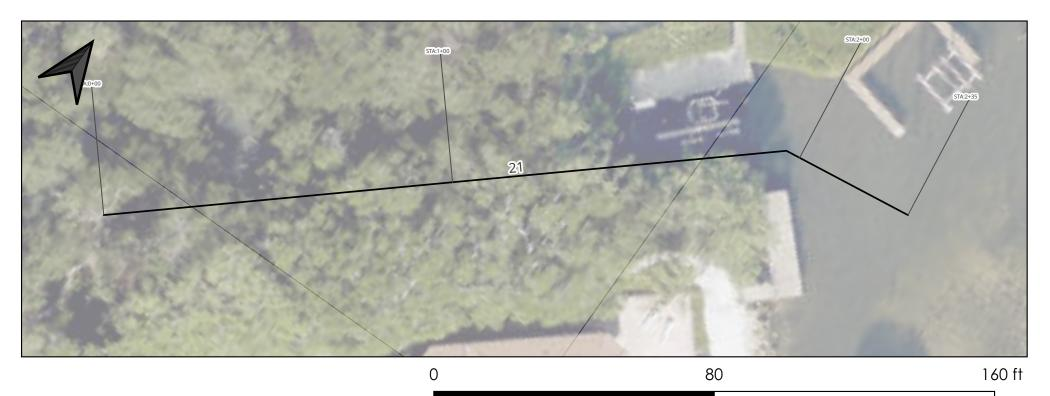
Notes: Inaccessible due to overgrowth and shoaling

Survey Info

Survey Date	Volume	Survey Type
Mar 2024	126 cy	SB Profile
2019	58 cy	Est. from OPCC (Taylor)

*Volume presented represents total volume to permitted design. If no permitted design exists, volumes are based on maintenance plan below.

Limiting Depth at last Survey: -1.2 ft MLW at STA 1+90



Maintenance Plan -

Maintained Width: N/A

Maintained Depth: N/A

Monitoring Frenquency: N/A

Dredging Required: N/A

Min Dredge Target: N/A

Number of Segments: N/A

Dredge Length: N/A

Additional Work: Removed from the program

Nav. Score After

<u>Maintenance</u>

Current

Completed

F

⇒

N/A

Maintenance Goal

Vessel

<u>Iransiting</u>

Length: N/A ft

N/A

Beam: N/A ft

Draft: N/A ft

Meeting

N/A

Maneuvering N/A

Work Status -

Designed: Yes

Permitted: No

Mitigated: Not Confirmed

Funded: No

Anticipated Completion: TBD

21A



Canal Group: 3 Subdivision: LONGBOAT LANDINGS CONDO / McCalls BEACH CASTLE

Funding Category: Red Cross Streets: Gulf of Mexico Dr. (No name for condo street)

Existing Conditions:

Primary Usage: Recreation, Transit

Density of Water Access: 0%

Noted Damage to Structures: No

Notable Exposures: Waves, Wind

Impediments: Seagrass, Shoal

Avg Vessel Beam: 7 - 10 ft

Avg Vessel Draft: 2 - 4 ft

Mapped Seagrass: Yes

Date of Last Field Assessment: 14-Mar-24

<u>Design Parameters</u>

Existing Permit Info

Permit Depth: -5 MLW

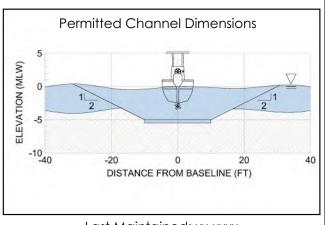
Permit Width: 20 FT

Placement Area: N/A

Existing Permits: FDEP: 58-01637883-001 / 41-0380753-001- El

Permit Expiration: 9/18/2025

Length of Canal: 1034 ft



Last Maintained: xx-xxxx

Navigation Score -

Canal Nav Score		
Max with Current Design Current Score		
В	С	

Transiting: B - As expected

Meeting/Overtaking: C - local knowledge

Maneuvering/docking: D - Conditionally Restricted

Marker Density: Dense

Notes: No signs on markers


Survey Info

Survey Date	Volume	Survey Type
Mar 2024	1,045 cy	SB Profile
2019	381 cy	Est. from OPCC (Taylor)

*Volume presented represents total volume to permitted design. If no permitted design exists, volumes are based on maintenance plan below.

Limiting Depth at last Survey: -3.2 ft MLW at STA 1+30

Canal 21A



Maintenance Plan

Maintained Width: 20 FT

Maintained Depth: -5.00 MLW

Monitoring Frenquency: 1 year

Dredging Required: Yes

Min Dredge Target: -4.75 MLW

Number of Segments: Determine during future

project

Dredge Length: Determine during future project

Additional Work: Consider offsetting level of

service with 22A

Nav. Score After

<u>Maintenance</u>

Current

Completed

С

=>

В

Maintenance Goal

Vessel

<u>Iransiting</u>

Length: 24 ft

A - Unrestricted

Beam: 9 ft

Draft: 3.5 ft

Meeting

B - As expected

Maneuvering
C - local knowledge

Work Status

Designed: Yes

Permitted: Partially

Mitigated: No

Funded: No

Anticipated Completion: TBD

21P



Canal Group: 3 Subdivision: BANYAN BAY CLUB / LONGBOAT KEY / PELTON PLACE / WHITE SANDS

OF LONGBOAT

Funding Category: Green Cross Streets: Gulf of Mexico Dr. Perimeter

Existing Conditions:

Primary Usage: Recreation, Transit

Avg Vessel Beam: 7 - 10 ft

Density of Water Access: 10% Avg Vessel Draft: 2 - 4 ft

Noted Damage to Structures: No Mapped Seagrass: Yes

Notable Exposures: Waves, Wind

Impediments: Oyster Bar, Seagrass, Shoal

Date of Last Field Assessment: 14-Mar-24

<u>Design Parameters</u>

Existing Permit Info

Permit Depth: -5 MLW

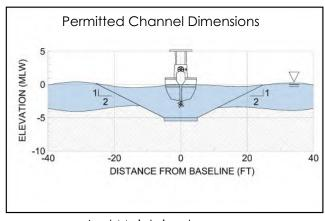
Permit Width: 10 FT and V Cut

Placement Area: N/A

Existing Permits: USACE: 20000050 /FDEP: 41-0380753-001-EI

Permit Expiration: 9/18/2025

Length of Canal: 3393 ft



Last Maintained: xx-xxxx

Navigation Score -

Canal Nav Score		
Max with Current Design Current Scor		
B	D-	

Transiting: F - Not Navigable

Meeting/Overtaking: F - Not Navigable

Maneuvering/docking: F - Not Navigable

Marker Density: None

Survey Info

Survey Date	Volume	Survey Type
Mar 2024	3,783 cy	SB Profile
2019	1,272 cy	Est. from OPCC (Taylor)

*Volume presented represents total volume to permitted design. If no permitted design exists, volumes are based on maintenance plan below.

Limiting Depth at last Survey: -1.1 ft MLW at STA 22+50

Notes: No apparent channel, appears to be seagrass throughout.

Canal 21P



Maintenance Plan

Maintained Width: 20 FT

Maintained Depth: -5.00 MLW

Monitoring Frenquency: 1 year

Dredging Required: Yes

Min Dredge Target: -4.75 MLW

Number of Segments: Determine during future

project

Dredge Length: Determine during future project

Additional Work: Evaluate alignment shift in the future with additional survey. Consider basin at

north end to accommodate 21

Nav. Score After

<u>Maintenance</u>

Current

Completed

D-

В

Maintenance Goal

<u>Vessel</u>

<u>Iransiting</u>

Length: 24 ft

A - Unrestricted

Beam: 9 ft

Draft: 3.5 ft

Meeting

B - As expected

Maneuvering
C - local knowledge

Work Status

Designed: Yes

Permitted: Partially

Mitigated: Not Confirmed

Funded: No

Anticipated Completion: TBD

22



Canal Group: 3 Subdivision: LONGBOAT KEY

Funding Category: Blue Cross Streets: Gulf of Mexico Dr. Perimeter

Existing Conditions: -

Primary Usage: Mooring/Dockage

Density of Water Access: 90%

Noted Damage to Structures: No

Notable Exposures: Waves, Wind

Impediments: None

Avg Vessel Beam: 7 - 10 ft

Avg Vessel Draft: 2 - 4 ft

Mapped Seagrass: None

Mapped

Date of Last Field Assessment: 14-Mar-24

<u>Design Parameters</u>

Existing Permit Info

Permit Depth: -5 MLW

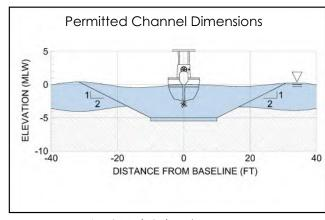
Permit Width: 20 FT

Placement Area: N/A

Existing Permits: FDEP: 58-01637883-001

Permit Expiration: 3/30/2005

Length of Canal: 206 ft



Last Maintained: xx-xxxx

Navigation Score

Canal Nav Score		
Max with Current Design Current Score		
В	C-	

Transiting: C - local knowledge

Meeting/Overtaking: C - local knowledge

Maneuvering/docking: D - Conditionally Restricted

Marker Density: None


Notes:

Survey Info

Survey Date	Volume	Survey Type
Mar 2024	131 cy	SB Profile
2019	89 cy	Est. from OPCC (Taylor)

*Volume presented represents total volume to permitted design. If no permitted design exists, volumes are based on maintenance plan below.

Limiting Depth at last Survey: -1.5 ft MLW at STA 0+35



Maintenance Plan

Maintained Width: 20 FT

Maintained Depth: -5.00 MLW

Monitoring Frenquency: 2 years

Dredging Required: Yes

Min Dredge Target: -4.75 MLW

Number of Segments: Determine during future

project

Dredge Length: Determine during future project

Additional Work: Stations 0+00 to 0+40 not

maintained by the Town

Nav. Score After

<u>Maintenance</u>

Current

Completed

C.

 \Longrightarrow

В

Maintenance Goal

Vessel

<u>Iransiting</u>

Length: 24 ft

A - Unrestricted

Beam: 9 ft

Draft: 3.5 ft

Meeting

B - As expected

Maneuvering
C - local knowledge

Work Status -

Designed: Yes

Permitted: No

Mitigated: Not Confirmed

Funded: No

Anticipated Completion: TBD

22A



Canal Group: 3 Subdivision: LONGBOAT KEY

Funding Category: Red Cross Streets: Deepwater Channel no real sidestreet but Gulf of Mexico Dr.

Existing Conditions:

Primary Usage: Recreation, Transit

Density of Water Access: 0%

Noted Damage to Structures: No

Notable Exposures: Waves, Wind

Impediments: Seagrass, Shoal

Avg Vessel Beam: 7 - 10 ft

Avg Vessel Draft: 2 - 4 ft

Mapped Seagrass: Yes

Date of Last Field Assessment: 14-Mar-24

<u>Design Parameters</u>

Existing Permit Info

Permit Depth: -5 MLW

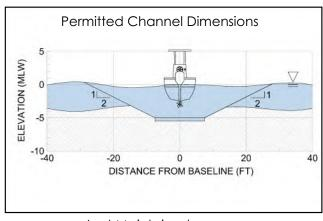
Permit Width: 15 FT

Placement Area: N/A

Existing Permits: USACE: 20000050 /FDEP: 41-0380753-001-EI

Permit Expiration: 9/18/2025

Length of Canal: 1407 ft



Last Maintained: xx-xxxx

Navigation Score

Canal Nav Score		
Max with Current Design Current Score		
B+	D-	

Transiting: F - Not Navigable

Meeting/Overtaking: F - Not Navigable

Maneuvering/docking: F - Not Navigable

Marker Density: Adequate

Survey Info


Survey Date	Volume	Survey Type
Mar 2024	2,083 cy	SB Profile
2019	1,032 cy	Est. from OPCC (Taylor)

*Volume presented represents total volume to permitted design. If no permitted design exists, volumes are based on maintenance plan below.

Limiting Depth at last Survey: -1.8 ft MLW at STA 12+00

Notes: Marker sign missing. Shallow at low tide. Dense seagrass

Canal 22A



Maintenance Plan

Maintained Width: 20 FT

Maintained Depth: -5.00 MLW

Monitoring Frenquency: 1 year

Dredging Required: Yes

Min Dredge Target: -4.75 MLW

Number of Segments: Determine during future

project

Dredge Length: Determine during future project

Additional Work: Consider offsetting level of

service with 21A

Nav. Score After

<u>Maintenance</u>

Current

Completed

D-

B+

Maintenance Goal

Vessel

<u>Transiting</u>

Length: 24 ft

A - Unrestricted

Beam: 9 ft

Draft: 3.5 ft

Meeting

A - Unrestricted

Maneuvering
B - As expected

Work Status

Designed: Yes

Permitted: Partially

Mitigated: Not Confirmed

Funded: No

Anticipated Completion: TBD

22P



Canal Group: 3 Subdivision: LONGBOAT KEY

Funding Category: Blue Cross Streets: Gulf of Mexico Dr. Perimeter

Existing Conditions: -

Primary Usage: Mooring/Dockage, Recreation, Transit

Density of Water Access: 30%

Noted Damage to Structures: No

Notable Exposures: Waves, Wind

Impediments: Seagrass, Shoal

Avg Vessel Beam: 7 - 10 ft

Avg Vessel Draft: 2 - 4 ft

Mapped Seagrass: None

Mapped

Date of Last Field Assessment: 14-Mar-24

<u>Design Parameters</u>

Existing Permit Info

Permit Depth: -5 MLW

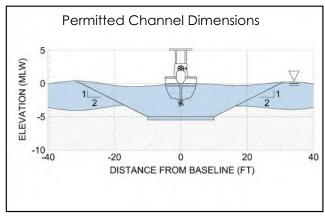
Permit Width: 20 FT

Placement Area: N/A

Existing Permits: FDEP: 58-01637883-001

Permit Expiration: 3/30/2005

Length of Canal: 0 ft



Last Maintained: xx-xxxx

Navigation Score

Canal Nav Score		
Max with Current Design Current Score		
B+	B+	

Transiting: A - Unrestricted

Meeting/Overtaking: A - Unrestricted

Maneuvering/docking: B - As expected

Marker Density: None

Survey Info


Survey Date	Volume	Survey Type
Mar 2024	171 cy	SB Profile
2019	322 cy	Est. from OPCC (Taylor)

*Volume presented represents total volume to permitted design. If no permitted design exists, volumes are based on maintenance plan below.

Limiting Depth at last Survey: -4 ft MLW at STA 2+70

Notes: Could combine with other perimeter canals (21P, 22P, 23P, 24P)

Canal 22P



Maintenance Plan

Maintained Width: N/A

Maintained Depth: N/A

Monitoring Frenquency: N/A

Dredging Required: N/A

Min Dredge Target: N/A

Number of Segments: N/A

Dredge Length: N/A

Additional Work: Added to 21P

Nav. Score After

Maintenance

Current

Completed

B+

B+

Maintenance Goal

Vessel

<u>Iransitina</u>

Length: 24 ft

A - Unrestricted

Beam: 9 ft

Draft: 3.5 ft

Meeting

A - Unrestricted

Maneuvering

B - As expected

Work Status

Designed: Yes

Permitted: No

Mitigated: Not Confirmed

Funded: No

Anticipated Completion: TBD

23



Canal Group: 3 Subdivision: LONGBOAT KEY / WINDWARD BAY

Funding Category: Blue Cross Streets: Gulf of Mexico Dr. Perimeter

Existing Conditions: -

Primary Usage: Mooring/Dockage

Density of Water Access: 60%

Noted Damage to Structures: No

Notable Exposures: Waves, Wind

Impediments: None

Avg Vessel Beam: 7 - 10 ft

Avg Vessel Draft: 2 - 4 ft

Mapped Seagrass: None

Mapped

Date of Last Field Assessment: 14-Mar-24

<u>Design Parameters</u>

Existing Permit Info

Permit Depth: -5 MLW

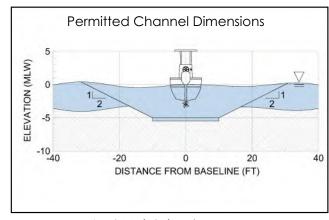
Permit Width: 20 FT

Placement Area: N/A

Existing Permits: FDEP: 58-01637883-001

Permit Expiration: 3/30/2005

Length of Canal: 250 ft



Last Maintained: xx-xxxx

Navigation Score -

Canal Nav Score			
Max with Current Design Current Score			
B+	B-		

Transiting: B - As expected

Meeting/Overtaking: B - As expected

Maneuvering/docking: C - local knowledge

Marker Density: None

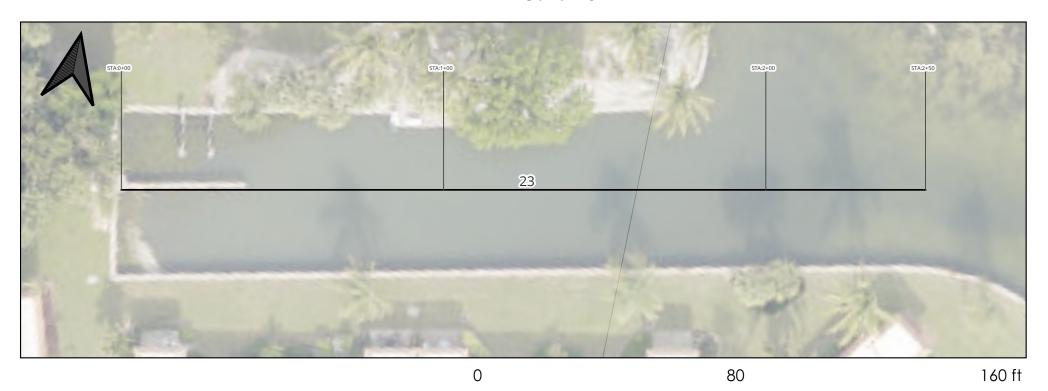
Notes: Seagrass present

Survey Info

Survey Date	Volume	Survey Type
Mar 2024	110 cy	SB Profile
2019	100 cy	Est. from OPCC (Taylor)

*Volume presented represents total volume to permitted design. If no permitted design exists, volumes are based on maintenance plan below.

Limiting Depth at last Survey: -3.4 ft MLW at STA 0+40



Maintenance Plan

Maintained Width: 20 FT

Maintained Depth: -5.00 MLW

Monitoring Frenquency: 2 years

Dredging Required: None

Min Dredge Target: -4.75 MLW

Number of Segments: 0

Dredge Length: 0 FT

Additional Work: Stations 0+00 to 0+55 not

maintained by the Town

Nav. Score After

<u>Maintenance</u>

Current

Completed

B-

=⇒

B+

Maintenance Goal

Vessel

Iransiting

Length: 24 ft

A - Unrestricted

Beam: 9 ft

Draft: 3.5 ft

Meeting

A - Unrestricted

Maneuvering
B - As expected

Work Status

Designed: Yes

Permitted: No

Mitigated: Not Confirmed

Funded: No

Anticipated Completion: TBD

23P



Canal Group: 3 Subdivision: WINDWARD BAY

Funding Category: Blue Cross Streets: Gulf of Mexico Dr. Perimeter

Existing Conditions: -

Primary Usage: Recreation, Transit

Density of Water Access: 0%

Noted Damage to Structures: No

Notable Exposures: Waves, Wind

Impediments: Seagrass, Shoal

Avg Vessel Beam: 7 - 10 ft

Avg Vessel Draft: 2 - 4 ft

Mapped Seagrass: None

Mapped

Date of Last Field Assessment: 14-Mar-24

<u>Design Parameters</u>

Existing Permit Info

Permit Depth: -5 MLW


Permit Width: 20 FT

Placement Area: N/A

Existing Permits: FDEP: 58-01637883-001

Permit Expiration: 3/30/2005

Length of Canal: 0 ft



Last Maintained: xx-xxxx

Navigation Score -

Canal Nav Score		
Max with Current Design Current Sco		
B+	B-	

Transiting: B - As expected

Meeting/Overtaking: B - As expected

Maneuvering/docking: C - local knowledge

Marker Density: None

Survey Info

Survey Date	Volume	Survey Type
Mar 2024	110 cy	SB Profile
2019	136 cy	Est. from OPCC (Taylor)

*Volume presented represents total volume to permitted design. If no permitted design exists, volumes are based on maintenance plan below.

Limiting Depth at last Survey: -3.4 ft MLW at STA 2+75

Notes: Could combine with other perimeter canals (21P, 22P, 23P, 24P)

Canal 23P



Maintenance Plan

Maintained Width: N/A

Maintained Depth: N/A

Monitoring Frenquency: N/A

Dredging Required: N/A

Min Dredge Target: N/A

Number of Segments: N/A

Dredge Length: N/A

Additional Work: Added to 21P

Nav. Score After

Maintenance

Current

Completed

B+

Maintenance Goal

Vessel

<u>Iransitina</u>

Length: 24 ft

A - Unrestricted

Beam: 9 ft

Draft: 3.5 ft

Meeting

A - Unrestricted

Maneuvering B - As expected

Work Status

Designed: Yes

Permitted: No

Mitigated: Not Confirmed

Funded: No

Anticipated Completion: TBD

24



Canal Group: 3 Subdivision: WINDWARD BAY

Funding Category: Blue Cross Streets: Gulf of Mexico Dr. Perimeter

Existing Conditions: -

Primary Usage: Mooring/Dockage

Density of Water Access: 90%

Noted Damage to Structures: No

Notable Exposures: Waves, Wind

Impediments: None

Avg Vessel Beam: 7 - 10 ft

Avg Vessel Draft: 2 - 4 ft

Mapped Seagrass: None

Mapped

Date of Last Field Assessment: 14-Mar-24

<u>Design Parameters</u>

Existing Permit Info

Permit Depth: -4 MLW

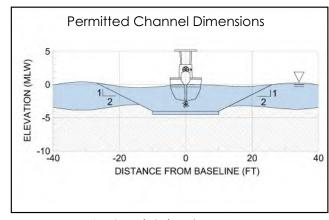
Permit Width: 20 FT

Placement Area: N/A

Existing Permits: FDEP: 58-01637883-003

Permit Expiration: 8/8/2007

Length of Canal: 188 ft



Last Maintained: xx-xxxx

Navigation Score

Canal Nav Score			
Max with Current Design Current Score			
В	С		

Transiting: C - local knowledge

Meeting/Overtaking: C - local knowledge

Maneuvering/docking: C - local knowledge

Marker Density: None


Notes:

Survey Info

Survey Date	Volume	Survey Type
Mar 2024	9 cy	SB Profile
2019	156 cy	Est. from OPCC (Taylor)

*Volume presented represents total volume to permitted design. If no permitted design exists, volumes are based on maintenance plan below.

Limiting Depth at last Survey: -3.4 ft MLW at STA 1+88



Maintenance Plan

Maintained Width: 20 FT

Maintained Depth: -4.00 MLW

Monitoring Frenquency: 2 year

Dredging Required: None

Min Dredge Target: -3.75 MLW

Number of Segments: 0

Dredge Length: 0 FT

Additional Work: Consider adding T for improved

level of service

Nav. Score After

<u>Maintenance</u>

Current

Completed

С

 \Rightarrow

В

Maintenance Goal

Vessel

<u>Iransiting</u>

Length: 24 ft

A - Unrestricted

Beam: 9 ft

Draft: 3.5 ft

Meeting

B - As expected

Maneuvering
C - local knowledge

Work Status

Designed: Yes

Permitted: No

Mitigated: Not Confirmed

Funded: No

Anticipated Completion: TBD

24P



Canal Group: 4 Subdivision: WINDWARD BAY / LONGBOAT HARBOUR

Funding Category: Green Cross Streets: Exeter Dr.

Existing Conditions: -

Primary Usage: Mooring/Dockage, Transit

Density of Water Access: 30%

Noted Damage to Structures: No

Notable Exposures: Waves, Wind

Impediments: Structure (revetment, Breakwater, etc)

Avg Vessel Beam: 7 - 10 ft

Avg Vessel Draft: 2 - 4 ft

Mapped Seagrass: None

Mapped

Date of Last Field Assessment: 14-Mar-24

<u>Design Parameters</u>

Existing Permit Info

Permit Depth: N/A


Permit Width: N/A

Placement Area: N/A

Existing Permits: No Permit History

Permit Expiration: N/A

Length of Canal: 0 ft



Last Maintained: xx-xxxx

Navigation Score -

Canal Nav Score		
Max with Current Design	Current Score	
C+	F	

Transiting: F - Not Navigable

Meeting/Overtaking: F - Not Navigable

Maneuvering/docking: F - Not Navigable

Marker Density: Dense

Survey Info

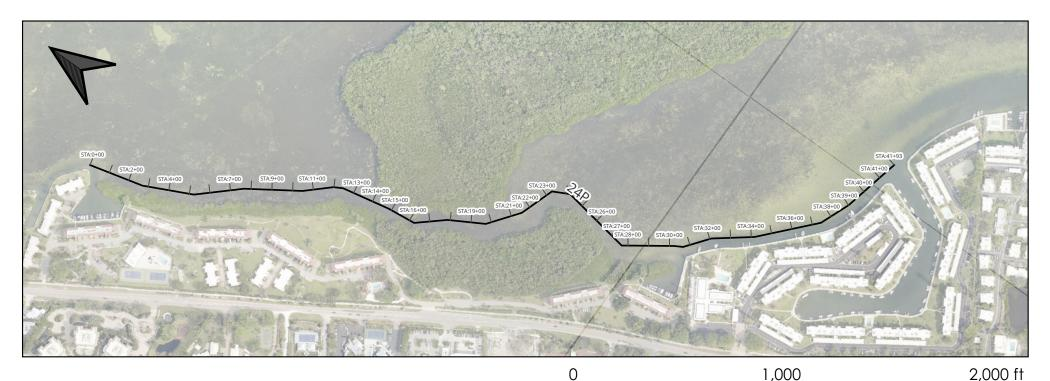
Survey Date	Volume	Survey Type
Mar 2024	1,265 cy	SB Profile
2019	1,024 cy	Est. from OPCC (Taylor)

*Volume presented represents total volume to permitted design. If no permitted design exists, volumes are based on maintenance plan below.

Limiting Depth at last Survey: -1 ft MLW at STA 1+00

Notes: Structure impediments are the channel markers. Only southern half was accessible. Seagrass at north end.

Canal 24P



Maintenance Plan

Maintained Width: N/A

Maintained Depth: N/A

Monitoring Frenquency: N/A

Dredging Required: N/A

Min Dredge Target: -3.75 MLW

Number of Segments: N/A

Dredge Length: N/A

Additional Work: Stations 0+00 through 30+50 removed from the program. Remaining stations

added to Canal 26P

Nav. Score After

<u>Maintenance</u>

Current

Completed

F

=>

N/A

Maintenance Goal

Vessel Iransiting angth: N/A ft N/A

Length: N/A ft Beam: N/A ft

eam: N/A II

Draft: N/A ft

Meeting N/A

Maneuvering N/A

Work Status

Designed: No

Permitted: No

Mitigated: Not Confirmed

Funded: No

Anticipated Completion: TBD

25



Canal Group: 3 Subdivision: WINDWARD BAY

Funding Category: Blue Cross Streets: Gulf of Mexico Dr. Perimeter

Existing Conditions: -

Primary Usage: Mooring/Dockage

Density of Water Access: 90%

Noted Damage to Structures: No

Notable Exposures: Wind

Impediments: None

Avg Vessel Beam: 7 - 10 ft

Avg Vessel Draft: 2 - 4 ft

Mapped Seagrass: None

Mapped

Date of Last Field Assessment: 14-Mar-24

<u>Design Parameters</u>

Existing Permit Info

Permit Depth: -4 MLW


Permit Width: 20 FT

Placement Area: N/A

Existing Permits: FDEP: 58-01637883-003

Permit Expiration: 8/8/2007

Length of Canal: 285 ft



Last Maintained: xx-xxxx

Navigation Score -

Canal Nav Score		
Max with Current Design Current Sco		
B+	B-	

Transiting: B - As expected

Meeting/Overtaking: B - As expected

Maneuvering/docking: C - local knowledge

Marker Density: None

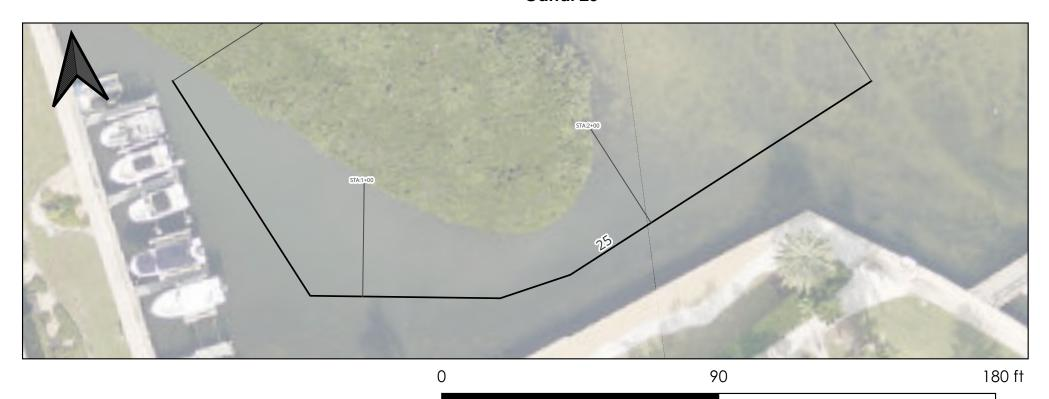
Notes:

Survey Info

Survey Date	Volume	Survey Type
Mar 2024	62 cy	SB Profile
2019	127 cy	Est. from OPCC (Taylor)

*Volume presented represents total volume to permitted design. If no permitted design exists, volumes are based on maintenance plan below.

Limiting Depth at last Survey: -3.1 ft MLW at STA 2+85



Maintenance Plan

Maintained Width: 20 FT

Maintained Depth: -4.00 MLW

Monitoring Frenquency: 1 year

Dredging Required: None

Min Dredge Target: -3.75 MLW

Number of Segments: 0

Dredge Length: 0 FT

Additonal Work: Add seagrass/shoal marker

Nav. Score After

<u>Maintenance</u>

Current

Completed

B-

B+

Maintenance Goal

Vessel

Iransitina

Length: 24 ft

A - Unrestricted

Beam: 9 ft

Draft: 3.5 ft

Meeting

B - As expected

Maneuvering

B - As expected

Work Status -

Designed: Yes

Permitted: No

Mitigated: Not Confirmed

Funded: No

Anticipated Completion: TBD

26



Canal Group: 4 Subdivision: LONGBOAT HARBOUR

Funding Category: Blue Cross Streets: Exeter Dr. / Chatham Dr. / Falmouth Dr.

Existing Conditions: -

Primary Usage: Mooring/Dockage

Density of Water Access: 90%

Noted Damage to Structures: No

Notable Exposures: Wind

Impediments: None

Avg Vessel Beam: 7 - 10 ft

Avg Vessel Draft: 2 - 4 ft

Mapped Seagrass: None

Mapped

Date of Last Field Assessment: 14-Mar-24

<u>Design Parameters</u>

Existing Permit Info

Permit Depth: -5 MLW


Permit Width: 20 FT

Placement Area: N/A

Existing Permits: USACE: 20000050

Permit Expiration: 7/20/2026

Length of Canal: 1252 ft



Last Maintained: xx-xxxx

Navigation Score -

<u>Canal Nav Score</u>			
Max with Current Design Current Score			
A-	A-		

Transiting: A - Unrestricted

Meeting/Overtaking: A - Unrestricted

Maneuvering/docking: B - As expected

Marker Density: None

Notes:

Survey Info

Survey Date	Volume	Survey Type
Mar 2024	0 cy	SB Profile
2019	806 cy	Est. from OPCC (Taylor)

*Volume presented represents total volume to permitted design. If no permitted design exists, volumes are based on maintenance plan below.

Limiting Depth at last Survey: -8 ft MLW at STA 9+64



Maintenance Plan

Maintained Width: 20 FT

Maintained Depth: -5.00 MLW

Monitoring Frenquency: 2 year

Dredging Required: None

Min Dredge Target: -4.75 MLW

Number of Segments: 0

Dredge Length: 0 FT

Additional Work: Consider expanding

maintenance width at turn during future project

Nav. Score After

<u>Maintenance</u>

Current

Completed

Α-

 \Longrightarrow

Α-

Maintenance Goal

<u>Vessel</u>

<u>Iransiting</u>

Length: 24 ft

A - Unrestricted

Beam: 9 ft

Draft: 3.5 ft

Meeting

A - Unrestricted

Maneuvering

B - As expected

Work Status -

Designed: Yes

Permitted: No

Mitigated: Not Confirmed

Funded: No

Anticipated Completion: TBD

26P



Canal Group: 4 Subdivision: LONGBOAT HARBOUR / SUTTON PLACE CONDO / PELICAN HARBOUR

& BEACH CLUB / LONGBOAT KEY MARK

Funding Category: Green Cross Streets: Perimeter - Gulf of Mexico Dr. / Falmouth Dr. / Sutton Pl

Existing Conditions: -

Primary Usage: Transit Avg Vessel Beam: 7 - 10 ft

Density of Water Access: 30% Avg Vessel Draft: 2 - 4 ft

Noted Damage to Structures: No Mapped Seagrass: None

Notable Exposures: Waves, Wind

Impediments: None

Date of Last Field Assessment: 14-Mar-24

<u>Design Parameters</u>

Existing Permit Info

Permit Depth: N/A

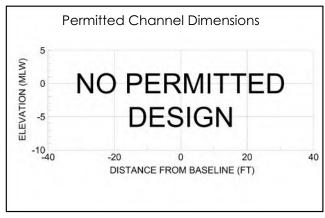
Permit Width: N/A

Placement Area: N/A

Existing Permits: No Permit History

Permit Expiration: N/A

Length of Canal: 6018 ft



Last Maintained: xx-xxxx

Navigation Score -

Canal Nav Score			
Max with Current Design Current Score			
B+	B+		

Transiting: A - Unrestricted

Meeting/Overtaking: A - Unrestricted

Maneuvering/docking: B - As expected

Marker Density: Adequate

Survey Info

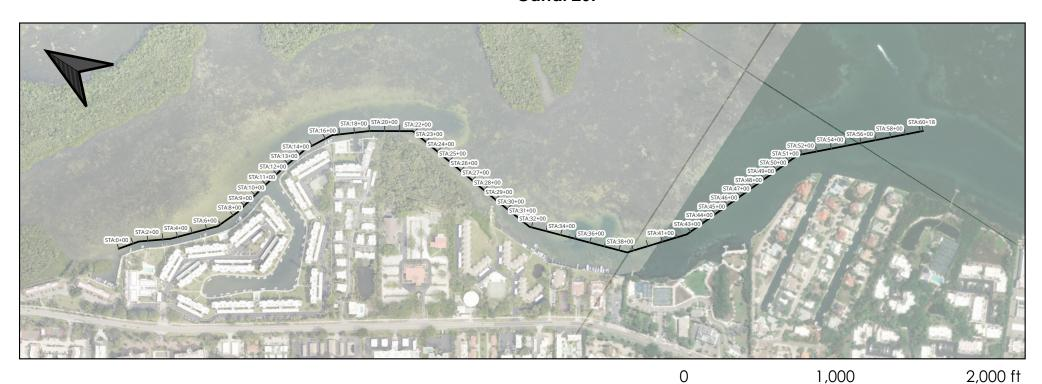
Survey Date	Volume	Survey Type
Mar 2024	12 cy	SB Profile
2019	7,002 cy	Est. from OPCC (Taylor)

*Volume presented represents total volume to permitted design. If no permitted design exists, volumes are based on maintenance plan below.

Limiting Depth at last Survey: -3.30 ft MLW at STA 0+00

Notes: Markers low to waterline. Marker pilings are old and damaged. Adjust south end alignment

Canal 26P



Maintenance Plan

Maintained Width: 20 FT

Maintained Depth: -5.00 MLW

Monitoring Frenquency: 2 years

Dredging Required: None

Min Dredge Target: -4.75 MLW

Number of Segments: 0

Dredge Length: 0 FT

Additional Work: Consider re-alignment at 45+00,

assess markers

Nav. Score After

Maintenance Completed

Current

B+ Α-

Maintenance Goal

<u>Iransitina</u> Vessel Length: 24 ft

A - Unrestricted

Beam: 9 ft Draft: 3.5 ft

Meeting

A - Unrestricted

Maneuvering B - As expected

Work Status

Designed: No

Permitted: No

Mitigated: Not Confirmed

Funded: No

Anticipated Completion: TBD

27



Canal Group: 4 Subdivision: Town of Longboat Key

Funding Category: Blue Cross Streets: Gulf of Mexico Dr.

Existing Conditions: -

Primary Usage: Other

Density of Water Access: 0%

Noted Damage to Structures: No

Notable Exposures: Waves, Wind

Impediments: Seagrass, Structure (revetment, Breakwater, etc)

Avg Vessel Beam:

Avg Vessel Draft:

Mapped Seagrass: None

Mapped

Date of Last Field Assessment: 14-Mar-24

<u>Design Parameters</u>

Existing Permit Info

Permit Depth: -3 MLW

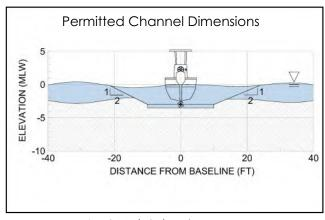
Permit Width: 20 FT

Placement Area: N/A

Existing Permits: FDEP: 58-01637883-002

Permit Expiration: 8/8/2007

Length of Canal: 355 ft



Last Maintained: xx-xxxx

Navigation Score -

<u>Canal Nav Score</u>			
Max with Current Design Current Score			
C+	D		

Transiting: D - Conditionally Restricted

Meeting/Overtaking: D - Conditionally Restricted

Maneuvering/docking: D - Conditionally Restricted

Marker Density: None


Notes: Only accessible until foot bridge.

Survey Info

Survey Date	Volume	Survey Type
Mar 2024	24 cy	SB Profile
2019	112 cy	Est. from OPCC (Taylor)

*Volume presented represents total volume to permitted design. If no permitted design exists, volumes are based on maintenance plan below.

Limiting Depth at last Survey: -2.2 ft MLW at STA 1+33



Maintenance Plan

Maintained Width: N/A

Maintained Depth: N/A

Monitoring Frenquency: N/A

Dredging Required: N/A

Min Dredge Target: N/A

Number of Segments: N/A

Dredge Length: N/A

Additional Work: Removed from the program

Nav. Score After

<u>Maintenance</u>

Current

Completed

D

>

N/A

Maintenance Goal

<u>Vessel</u>

<u>Iransiting</u>

Length: N/A ft

N/A

Beam: N/A ft

Draft: N/A ft

Meeting

Maneuvering N/A

N/A

Work Status -

Designed: Yes

Permitted: No

Mitigated: Not Confirmed

Funded: No

Anticipated Completion: TBD

28



Canal Group: 4 Subdivision: Town of Longboat Key

Funding Category: Blue Cross Streets: Gulf of Mexico Dr.

Existing Conditions: -

Primary Usage: Other

Density of Water Access: 0%

Noted Damage to Structures: No

Notable Exposures: Waves, Wind

Impediments: Seagrass

Avg Vessel Beam: 7 - 10 ft

Avg Vessel Draft: 2 - 4 ft

Mapped Seagrass: None

Mapped

Date of Last Field Assessment: 14-Mar-24

<u>Design Parameters</u>

Existing Permit Info

Permit Depth: -3 MLW

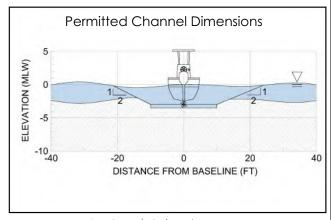
Permit Width: 20 FT

Placement Area: N/A

Existing Permits: FDEP: 58-01637883-001

Permit Expiration: 3/30/2005

Length of Canal: 384 ft



Last Maintained: xx-xxxx

Navigation Score -

Canal Nav Score		
Max with Current Design Current Sco		
C+	D	

Transiting: D - Conditionally Restricted

Meeting/Overtaking: D - Conditionally Restricted

Maneuvering/docking: D - Conditionally Restricted

Marker Density: None

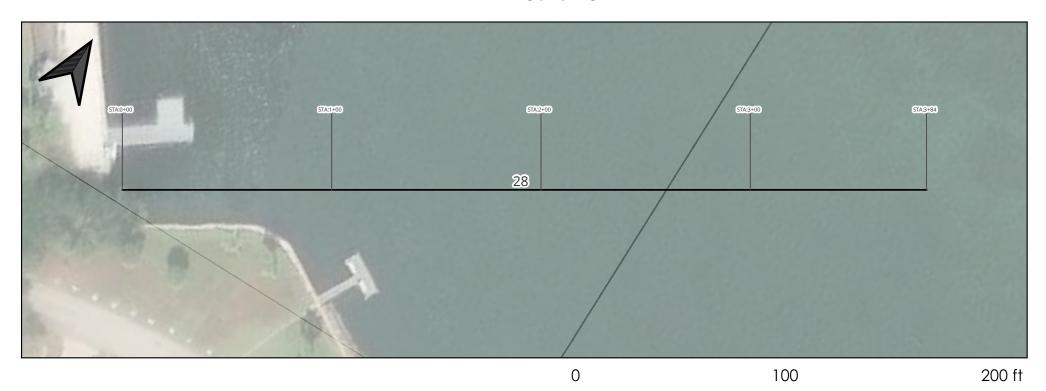
Notes: Only accessible until vegetation.

Survey Info

Survey Date	Volume	Survey Type
Mar 2024	16 cy	SB Profile
2019	92 cy	Est. from OPCC (Taylor)

*Volume presented represents total volume to permitted design. If no permitted design exists, volumes are based on maintenance plan below.

Limiting Depth at last Survey: -2.3 ft MLW at STA 0+10



Maintenance Plan

Maintained Width: N/A

Maintained Depth: N/A

Monitoring Frenquency: N/A

Dredging Required: N/A

Min Dredge Target: N/A

Number of Segments: N/A

Dredge Length: N/A

Additional Work: Removed from the program

Nav. Score After

Maintenance

Current

Completed

D

 \Longrightarrow

N/A

Maintenance Goal

Vessel Transiting

Length: N/A ft

Beam: N/A ft

Draft: N/A ft

Meeting N/A

N/A

Maneuvering N/A

Work Status -

Designed: Yes

Permitted: No

Mitigated: Not Confirmed

Funded: No

Anticipated Completion: TBD

29



Canal Group: 4 Subdivision: LONGBOAT KEY ESTATES

Funding Category: Blue Cross Streets: Jessmyth Dr. / Roundtree Dr.

Existing Conditions: -

Primary Usage: Mooring/Dockage

Density of Water Access: 90%

Noted Damage to Structures: No

Notable Exposures: Waves, Wind

Impediments: None

Avg Vessel Beam: 7 - 10 ft

Avg Vessel Draft: 2 - 4 ft

Mapped Seagrass: None

Mapped

Date of Last Field Assessment: 14-Mar-24

<u>Design Parameters</u>

Existing Permit Info

Permit Depth: -5 MLW

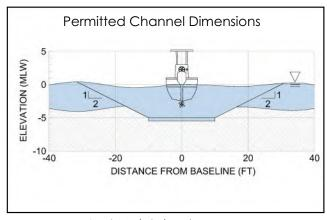
Permit Width: 20 FT

Placement Area: N/A

Existing Permits: FDEP: 58-01637883-002

Permit Expiration: 8/8/2007

Length of Canal: 1185 ft



Last Maintained: xx-xxxx

Navigation Score -

Canal Nav Score		
Max with Current Design Current Sco		
В	В	

Transiting: A - Unrestricted

Meeting/Overtaking: B - As expected

Maneuvering/docking: C - local knowledge

Marker Density: None

Notes:

Survey Info

Survey Date	Volume	Survey Type
Mar 2024	198 cy	SB Profile
2019	637 cy	Est. from OPCC (Taylor)

*Volume presented represents total volume to permitted design. If no permitted design exists, volumes are based on maintenance plan below.

Limiting Depth at last Survey: -4.2 ft MLW at STA 8+90



Maintenance Plan

Maintained Width: 20 FT

Maintained Depth: -5.00 MLW

Monitoring Frenquency: 2 years

Dredging Required: None

Min Dredge Target: -4.75 MLW

Number of Segments: 0

Dredge Length: 0 FT

Additonal Work:

Nav. Score After

<u>Maintenance</u>

Current Completed

Ė

 \Longrightarrow

В

Maintenance Goal

Vessel Transiting

Length: 24 ft A - Unrestricted

Beam: 9 ft

Draft: 3.5 ft

Meeting

B - As expected

Maneuvering
C - local knowledge

Work Status

Designed: Yes

Permitted: No

Mitigated: Not Confirmed

Funded: No

Anticipated Completion: TBD

30



Canal Group: 4 Subdivision: LONGBOAT KEY ESTATES

Funding Category: Blue Cross Streets: Roundtree Dr. / Kingfisher Ln.

Existing Conditions: -

Primary Usage: Mooring/Dockage

Density of Water Access: 90%

Noted Damage to Structures: No

Notable Exposures: Waves, Wind

Impediments: Dock/Lift

Avg Vessel Beam: 7 - 10 ft

Avg Vessel Draft: 2 - 4 ft

Mapped Seagrass: None

Mapped

Date of Last Field Assessment: 14-Mar-24

<u>Design Parameters</u>

Existing Permit Info

Permit Depth: -5 MLW

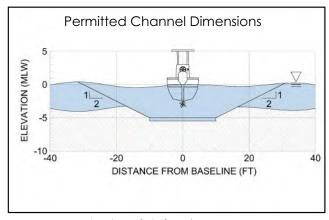
Permit Width: 20 FT

Placement Area: N/A

Existing Permits: FDEP: 58-01637883-002

Permit Expiration: 8/8/2007

Length of Canal: 1401 ft



Last Maintained: xx-xxxx

Navigation Score -

Canal Nav Score		
Max with Current Design Current Sco		
В	В	

Transiting: A - Unrestricted

Meeting/Overtaking: B - As expected

Maneuvering/docking: C - local knowledge

Marker Density: None


Notes: Could adjust entrance centerline

Survey Info

Survey Date	Volume	Survey Type
Mar 2024	86 cy	SB Profile
2019	785 cy	Est. from OPCC (Taylor)

*Volume presented represents total volume to permitted design. If no permitted design exists, volumes are based on maintenance plan below.

Limiting Depth at last Survey: -4.6 ft MLW at STA 11+35



Maintenance Plan

Maintained Width: 20 FT

Maintained Depth: -5.00 MLW

Monitoring Frenquency: 2 years

Dredging Required: None

Min Dredge Target: -4.75 MLW

Number of Segments: 0

Dredge Length: 0 FT

Additional Work:

Nav. Score After

<u>Maintenance</u>

Current Completed

В

 \Rightarrow

В

Maintenance Goal

Vessel

<u>Iransiting</u>

Length: 24 ft

A - Unrestricted

Beam: 9 ft

Draft: 3.5 ft

Meeting

B - As expected

Maneuvering
C - local knowledge

Work Status

Designed: Yes

Permitted: No

Mitigated: Not Confirmed

Funded: No

Anticipated Completion: TBD

31



Canal Group: 4 Subdivision: CRANES BAYOU

Funding Category: Blue Cross Streets: Perimeter Canal

Existing Conditions: -

Primary Usage: Transit

Density of Water Access: 5%

Noted Damage to Structures: No

Notable Exposures: Wind

Impediments: None

Avg Vessel Beam: 7 - 10 ft

Avg Vessel Draft: 2 - 4 ft

Mapped Seagrass: None

Mapped

Date of Last Field Assessment: 14-Mar-24

<u>Design Parameters</u>

Existing Permit Info

Permit Depth: -5 MLW

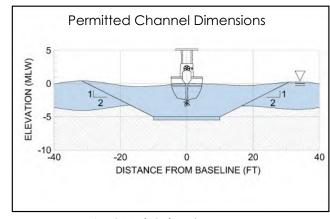
Permit Width: 20 FT

Placement Area: N/A

Existing Permits: USACE: 20000050

Permit Expiration: 7/20/2026

Length of Canal: 3166 ft



Last Maintained: xx-xxxx

Navigation Score -

<u>Canal Nav Score</u>			
Max with Current Design Current Score			
A-	A-		

Transiting: A - Unrestricted

Meeting/Overtaking: A - Unrestricted

Maneuvering/docking: B - As expected

Marker Density: Adequate

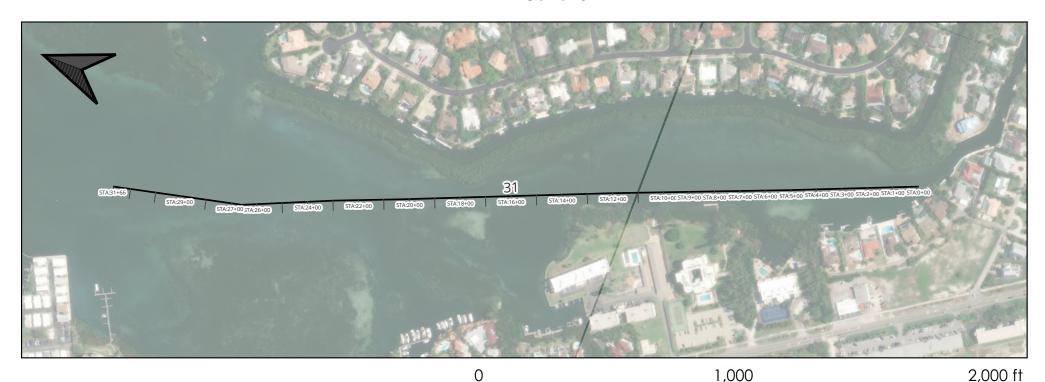
Notes:

Survey Info

Survey Date	Volume	Survey Type
Mar 2024	5 cy	SB Profile
2019	7,034 cy	Est. from OPCC (Taylor)

*Volume presented represents total volume to permitted design. If no permitted design exists, volumes are based on maintenance plan below.

Limiting Depth at last Survey: -5.4 ft MLW at STA 18+45



Maintenance Plan

Maintained Width: 20 FT

Maintained Depth: -5.00 MLW

Monitoring Frenquency: 2 years

Dredging Required: None

Min Dredge Target: -4.75 MLW

Number of Segments: 0

Dredge Length: 0 FT

Additonal Work:

Nav. Score After

Maintenance

Current

Completed

Α-

=>

Α-

Maintenance Goal

Vessel

Iransiting

Length: 24 ft

A - Unrestricted

Beam: 9 ft

Draft: 3.5 ft

Meeting

A - Unrestricted

Maneuvering
B - As expected

Work Status

Designed: Yes

Permitted: No

Mitigated: Not Confirmed

Funded: No

Anticipated Completion: TBD

31A



Canal Group: 4

Subdivision: LONGBOAT KEY ESTATES / BAYPORT BEACH/ BEACH HARBOR CLUB /

TWIN SHORES / GULFSHORE OF LONGBOAT KEY

Funding Category: Red

Cross Streets: Deepwater Canal / Perimeter Canal - Kingfisher Ln / Bayport Way /

Twin Shores Blvd / Main Street Dr.

Existing Conditions:

Primary Usage: Recreation, Transit

Density of Water Access: 0%

Noted Damage to Structures: No

Notable Exposures: Waves, Wind

Impediments: None

Avg Vessel Beam: 10+ ft

Avg Vessel Draft: 4+ ft

Mapped Seagrass: None

Mapped

Date of Last Field Assessment: 14-Mar-24

<u>Design Parameters</u>

Existing Permit Info

Permit Depth: N/A

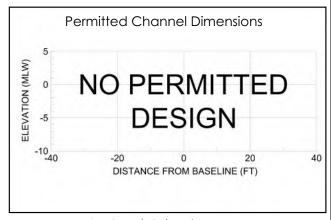
Permit Width: N/A

Placement Area: N/A

Existing Permits: WCIND: 62-341.490

Permit Expiration: Needs Approval per Event

Length of Canal: 7709 ft



Last Maintained: xx-xxxx

Navigation Score

Canal Nav Score		
Current Score		
D+		

Transiting: C - local knowledge

Meeting/Overtaking: C - local knowledge

Maneuvering/docking: D - Conditionally Restricted

Marker Density: Adequate

Notes:

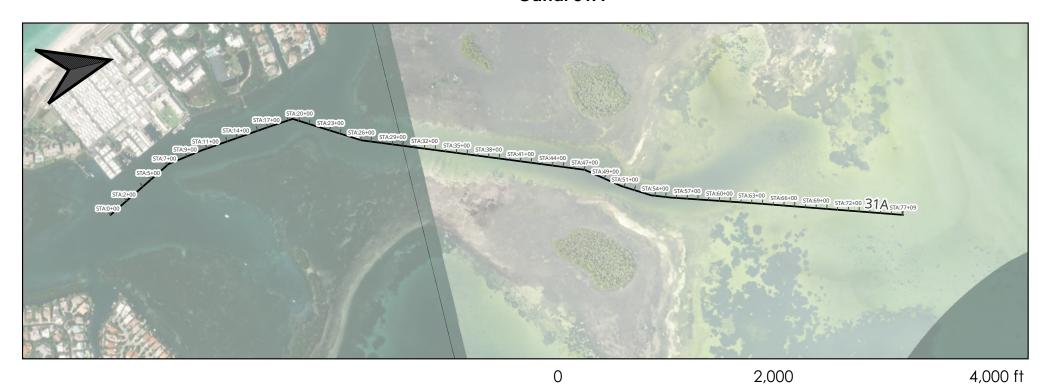
Survey Info

Survey Date	Volume	Survey Type
Mar 2024	0 cy	SB Profile
2019	15,190 cy	Est. from OPCC (Taylor)

*Volume presented represents total volume to permitted design. If no permitted design exists, volumes are based on maintenance plan below.

Limiting Depth at last Survey: -5.9 ft MLW at STA 63+00

Canal 31A



Maintenance Plan

Maintained Width: 40 FT

Maintained Depth: -5.00 MLW

Monitoring Frenquency: 2 years

Dredging Required: None

Min Dredge Target: -4.75 MLW

Number of Segments: 0

Dredge Length: 0 FT

Additional Work: Recommend increasing channel width and depth in the future. Consider

re-marking channel

Nav. Score After

<u>Maintenance</u>

Current

Completed

D+

> B

Maintenance Goal

Vessel

<u>Transiting</u>

Length: 35 ft

B - As expected

Beam: 14 ft

Draft: 5.5 ft

Meeting

C - local knowledge

Maneuvering

D - Conditionally Restricted

Work Status

Designed: Yes

Permitted: No

Mitigated: Not Confirmed

Funded: No

Anticipated Completion: TBD

31C



Canal Group: 4 Subdivision: CRANES BAYOU

Funding Category: Blue Cross Streets:

Existing Conditions: -

Primary Usage: Mooring/Dockage, Transit

Density of Water Access: 30%

Noted Damage to Structures: No

Notable Exposures: Waves, Wind

Impediments: Shoal

Avg Vessel Beam: 7 - 10 ft

Avg Vessel Draft: 2 - 4 ft

Mapped Seagrass: None

Mapped

Date of Last Field Assessment: 14-Mar-24

<u>Design Parameters</u>

Existing Permit Info

Permit Depth: N/A


Permit Width: N/A

Placement Area: N/A

Existing Permits: No Permit History

Permit Expiration: N/A

Length of Canal: 580 ft



Last Maintained: xx-xxxx

Navigation Score -

Canal Nav Score		
Max with Current Design	Current Score	
B+	С	

Transiting: C - local knowledge

Meeting/Overtaking: C - local knowledge

Maneuvering/docking: C - local knowledge

Marker Density: None

Notes: No apparent channel past dock


Survey Info

Survey Date	Volume	Survey Type
Mar 2024	87 cy	SB Profile
2019	2,300 cy	Est. from OPCC (Taylor)

*Volume presented represents total volume to permitted design. If no permitted design exists, volumes are based on maintenance plan below.

Limiting Depth at last Survey: -2.6 ft MLW at STA 0+15

Canal 31C



Maintenance Plan

Maintained Width: 20 FT

Maintained Depth: -5.00 MLW

Monitoring Frenquency: 2 years

Dredging Required: None

Min Dredge Target: -4.75 MLW

Number of Segments: 0

Dredge Length: 0 FT

Additional Work: Recommend realignment in the

future

Nav. Score After

Maintenance

Current

Completed

C

≕>

Α-

Maintenance Goal

Vessel

<u>Transiting</u>

Length: 24 ft

A - Unrestricted

Beam: 9 ft

Draft: 3.5 ft

Meeting

A - Unrestricted

Maneuvering
B - As expected

Work Status

Designed: No

Permitted: No

Mitigated: Not Confirmed

Funded: No

Anticipated Completion: TBD

31D



Canal Group: 4 Subdivision: CRANES BAYOU

Funding Category: Blue Cross Streets:

Existing Conditions: -

Primary Usage: Mooring/Dockage, Transit Avg Vessel Beam: 7 - 10 ft

Density of Water Access: 30% Avg Vessel Draft: 2 - 4 ft

Noted Damage to Structures: No Mapped Seagrass: Yes

Notable Exposures: Wind

Impediments: Shoal

Date of Last Field Assessment: 14-Mar-24

<u>Design Parameters</u>

Existing Permit Info

Permit Depth: N/A

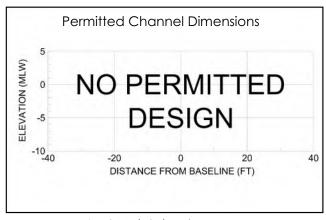
Permit Width: N/A

Placement Area: N/A

Existing Permits: No Permit History

Permit Expiration: N/A

Length of Canal: 1116ft



Last Maintained: xx-xxxx

Navigation Score -

Canal Nav Score		
Max with Current Design	Current Score	
A-	A-	

Transiting: A - Unrestricted

Meeting/Overtaking: A - Unrestricted

Maneuvering/docking: B - As expected

Marker Density: Dense

Survey Info

Survey Date	Volume	Survey Type
Mar 2024	14 cy	SB Profile
2019	645 cy	Est. from OPCC (Taylor)

*Volume presented represents total volume to permitted design. If no permitted design exists, volumes are based on maintenance plan below.

Limiting Depth at last Survey: -4.9 ft MLW at STA 7+00

Notes: Shoal at entrance marker 5. Markers slightly confusing without local knowledge

Canal 31D



Maintenance Plan

Maintained Width: 20 FT

Maintained Depth: -5.00 MLW

Monitoring Frenquency: 2 years

Dredging Required: None

Min Dredge Target: -4.75 MLW

Number of Segments: 0

Dredge Length: 0 FT

Additonal Work:

Nav. Score After

<u>Maintenance</u>

Current

Completed

Α-

 \Longrightarrow

Α-

Maintenance Goal

Vessel

 $\underline{\text{Iransiting}}$

Length: 24 ft

A - Unrestricted

Beam: 9 ft

Draft: 3.5 ft

Meeting

A - Unrestricted

<u>Maneuvering</u>

B - As expected

Work Status

Designed: No

Permitted: No

Mitigated: Not Confirmed

Funded: No

Anticipated Completion: TBD

31E



Canal Group: 4 Subdivision: CRANES BAYOU

Funding Category: Blue Cross Streets:

Existing Conditions: -

Primary Usage: Mooring/Dockage, Transit

Density of Water Access: 30% Avg Vessel Draft: 2 - 4 ft

Noted Damage to Structures: No Mapped Seagrass: None

Notable Exposures: Wind

Impediments: None

Date of Last Field Assessment: 14-Mar-24

<u>Design Parameters</u>

Existing Permit Info

Permit Depth: N/A

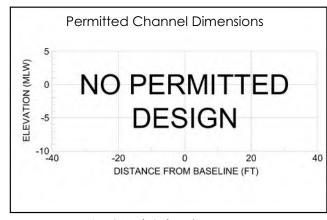
Permit Width: N/A

Placement Area: N/A

Existing Permits: No Permit History

Permit Expiration: N/A

Length of Canal: 657 ft



Avg Vessel Beam: 7 - 10 ft

Last Maintained: xx-xxxx

Navigation Score -

Canal Nav Score		
Max with Current Design	Current Score	
A-	C+	

Transiting: C - local knowledge

Meeting/Overtaking: C - local knowledge

Maneuvering/docking: C - local knowledge

Marker Density: None

Notes: Seagrass observed during March 2024 field visit

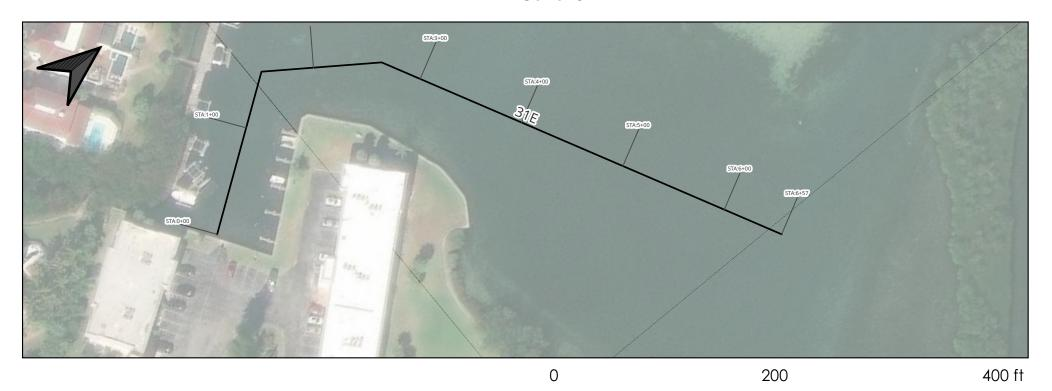
Survey Info

Survey Date	Volume	Survey Type
Mar 2024	263 cy	SB Profile
2019	644 cy	Est. from OPCC (Taylor)

*Volume presented represents total volume to permitted design. If no permitted design exists, volumes are based on maintenance plan below.

Limiting Depth at last Survey: -2.7 ft MLW at STA 2+18

Canal 31E



Maintenance Plan

Maintained Width: 20 FT

Maintained Depth: -5.00 MLW

Monitoring Frenquency: 2 years

Dredging Required: Yes

Min Dredge Target: -4.75 MLW

Number of Segments: Determine during future

project

Dredge Length: Determine during future project

Additonal Work:

Nav. Score After

Maintenance

Current

Completed

C+

≕>

Α

Maintenance Goal

Vessel

<u>Transiting</u>

Length: 24 ft

A - Unrestricted

Beam: 9 ft

Draft: 3.5 ft

Meeting

A - Unrestricted

Maneuvering
A - Unrestricted

Work Status

Designed: No

Permitted: No

Mitigated: Not Confirmed

Funded: No

Anticipated Completion: TBD

32



Canal Group: 4 Subdivision: LONGBOAT SHORES REV PLAT BLKS 1 2 3 5 & 10

Funding Category: Blue Cross Streets: Longview Dr. / Buttonwood Dr.

Existing Conditions: -

Primary Usage: Mooring/Dockage

Density of Water Access: 90%

Noted Damage to Structures: No

Notable Exposures: None

Impediments: Dock/Lift, Overgrowth

Avg Vessel Beam: 7 - 10 ft

Avg Vessel Draft: 2 - 4 ft

Mapped Seagrass: None

Mapped

Date of Last Field Assessment: 14-Mar-24

<u>Design Parameters</u>

Existing Permit Info

Permit Depth: -5 MLW


Permit Width: 20 FT

Placement Area: N/A

Existing Permits: FDEP: 58-01637883-001

Permit Expiration: 3/30/2005

Length of Canal: 1458 ft



Last Maintained: xx-xxxx

Navigation Score -

Canal Nav Score		
Max with Current Design	Current Score	
В	B-	

Transiting: B - As expected

Meeting/Overtaking: B - As expected

Maneuvering/docking: C - local knowledge

Marker Density: None

Notes:

Survey Info

Survey Date	Volume	Survey Type
Mar 2024	637 cy	SB Profile
2019	699 cy	Est. from OPCC (Taylor)

*Volume presented represents total volume to permitted design. If no permitted design exists, volumes are based on maintenance plan below.

Limiting Depth at last Survey: -3.6 ft MLW at STA 7+33



Maintenance Plan

Maintained Width: 20 FT

Maintained Depth: -5.00 MLW

Monitoring Frenquency: 1 year

Dredging Required: Yes

Min Dredge Target: -4.75 MLW

Number of Segments: Determine during future

project

Dredge Length: Determine during future project

Additional Work:

Nav. Score After

Maintenance

Completed Current B+

Maintenance Goal

<u>Iransitina</u> Vessel Length: 24 ft A - Unrestricted

Beam: 9 ft

Draft: 3.5 ft

Meeting

B - As expected

Maneuvering B - As expected

Work Status

Designed: Yes

Permitted: No

Mitigated: Not Confirmed

Funded: No

Anticipated Completion: TBD

32A



Canal Group: 5 Subdivision: LONGBOAT KEY CLUB MOORING

Funding Category: Red Cross Streets: Deepwater Canal

Existing Conditions: -

Primary Usage: Transit Avg Vessel Beam: 10+ ft

Density of Water Access: 0% Avg Vessel Draft: 4+ ft

Noted Damage to Structures: No Mapped Seagrass: None

Notable Exposures: Waves, Wind

Impediments: None

Date of Last Field Assessment: 14-Mar-24

<u>Design Parameters</u>

Existing Permit Info

Permit Depth: N/A


Permit Width: N/A

Placement Area: N/A

Existing Permits: WCIND: 62-341.490

Permit Expiration: Needs Approval per Event

Length of Canal: 1242 ft



Last Maintained: xx-xxxx

Navigation Score

Canal Nav Score		
Max with Current Design Current Score		
С	С	
_		

Transiting: B - As expected

Meeting/Overtaking: C - local knowledge

Maneuvering/docking: C - local knowledge

Marker Density: Dense

Notes: Channel marked excessively

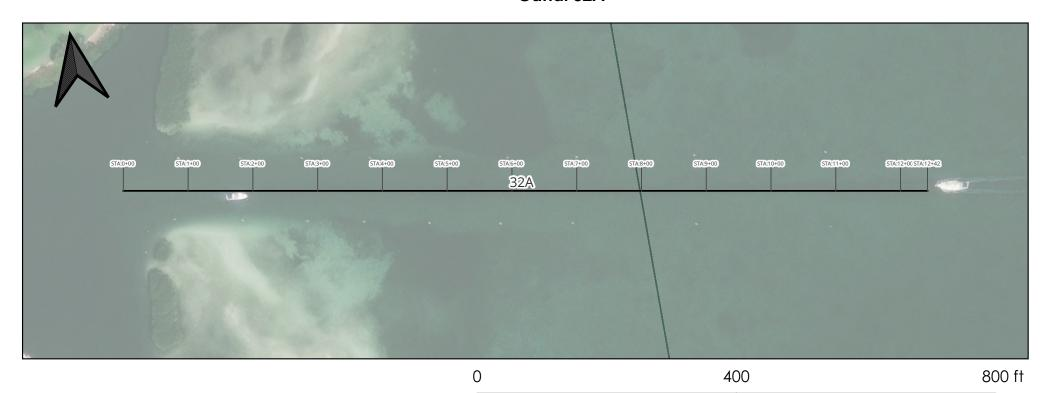
Survey Info

Survey Date	Volume	Survey Type
Mar 2024	0 cy	SB Profile
2019	1,459 cy	Est. from OPCC (Taylor)

*Volume presented represents total volume to permitted design. If no permitted design exists, volumes are based on maintenance plan below.

Limiting Depth at last Survey: -7.3 ft MLW at STA 5+30

Canal 32A



Maintenance Plan

Maintained Width: 40 FT

Maintained Depth: -6.00 MLW

Monitoring Frenquency: 2 year

Dredging Required: None

Min Dredge Target: -5.75 MLW

Number of Segments: 0

Dredge Length: 0 FT

Additonal Work:

Nav. Score After

Maintenance

Current

Completed

C

=>

B-

Maintenance Goal

Vessel

<u>Iransiting</u>

Length: 35 ft

B - As expected

Beam: 14 ft

Draft: 5.5 ft

Meeting

C - local knowledge

Maneuvering
C - local knowledge

Work Status -

Designed: Yes

Permitted: No

Mitigated: Not Confirmed

Funded: No

Anticipated Completion: TBD

32B



Canal Group: 5 Subdivision: BAY ISLES / MANCHESTER BAY

Funding Category: Green Cross Streets: Bayou Cir / Fair Oaks Ln

Existing Conditions: -

Primary Usage: Transit Avg Vessel Beam: 7 - 10 ft

Density of Water Access: 30% Avg Vessel Draft: 2 - 4 ft

Noted Damage to Structures: No Mapped Seagrass: None

Mapped

Notable Exposures: Wind

Impediments: None

Date of Last Field Assessment: 14-Mar-24

<u>Design Parameters</u>

Existing Permit Info

Permit Depth: N/A

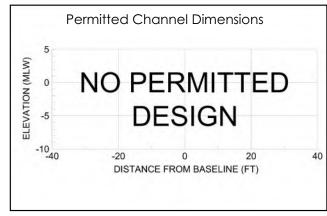
Permit Width: N/A

Placement Area: N/A

Existing Permits: No Permit History

Permit Expiration: N/A

Length of Canal: 1001 ft



Last Maintained: xx-xxxx

Navigation Score -

<u>Canal Nav Score</u>		
Max with Current Design Current Score		
A-	A-	

Transiting: A - Unrestricted

Meeting/Overtaking: A - Unrestricted

Maneuvering/docking: A - Unrestricted

Marker Density: None

Survey Info

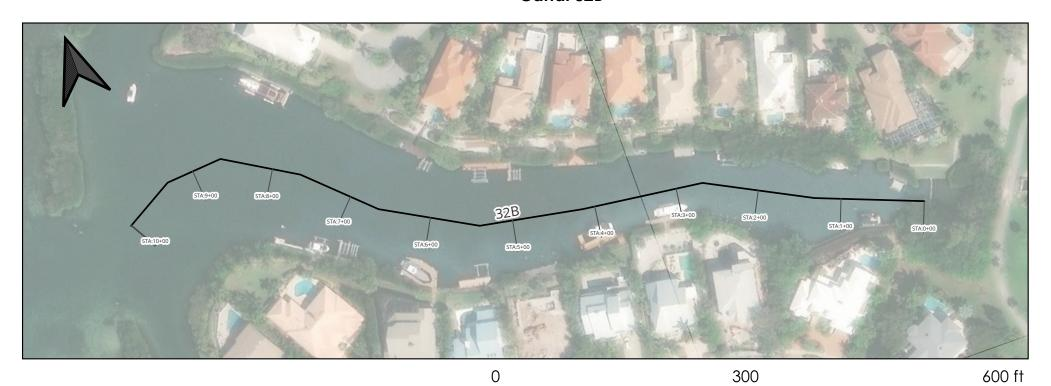
Survey Date	Volume	Survey Type
Mar 2024	0 cy	SB Profile
2019	755 cy	Est. from OPCC (Taylor)

*Volume presented represents total volume to permitted design. If no permitted design exists, volumes are based on maintenance plan below.

Limiting Depth at last Survey: -7.0 ft MLW at STA 1+30

Notes: Canal split into 32B and 32B-1 to accommodate different funding categories

Canal 32B



Maintenance Plan

Maintained Width: 20 FT

Maintained Depth: -5.00 MLW

Monitoring Frenquency: 2 years

Dredging Required: None

Min Dredge Target: -4.75 MLW

Number of Segments: 0

Dredge Length: 0 FT

Additonal Work:

Nav. Score After

<u>Maintenance</u>

Current

Completed

Α-

≕>

Α-

Maintenance Goal

Vessel

 $\underline{\text{Iransiting}}$

Length: 24 ft

A - Unrestricted

Beam: 9 ft

Draft: 3.5 ft

Meeting

A - Unrestricted

Maneuvering
A - Unrestricted

Work Status -

Designed: No

Permitted: No

Mitigated: Not Confirmed

Funded: No

Anticipated Completion: TBD

32B-1



Canal Group: 5 Subdivision: BAY ISLES / MANCHESTER BAY

Funding Category: Red Cross Streets:

Existing Conditions: -

Primary Usage: Transit Avg Vessel Beam: 7 - 10 ft

Density of Water Access: 0% Avg Vessel Draft: 2 - 4 ft

Noted Damage to Structures: No Mapped Seagrass: None

Mapped

Notable Exposures: Wind

Impediments: None

Date of Last Field Assessment: 14-Mar-24

<u>Design Parameters</u>

Existing Permit Info

Permit Depth: N/A


Permit Width: N/A

Placement Area: N/A

Existing Permits: No Permit History

Permit Expiration: N/A

Length of Canal: 459 ft



Last Maintained: xx-xxxx

Navigation Score -

Canal Nav Score		
Max with Current Design Current Scor		
B-	D+	

Transiting: A - Unrestricted

Meeting/Overtaking: A - Unrestricted

Maneuvering/docking: A - Unrestricted

Marker Density: None

Notes: Canal originally part of 32B.

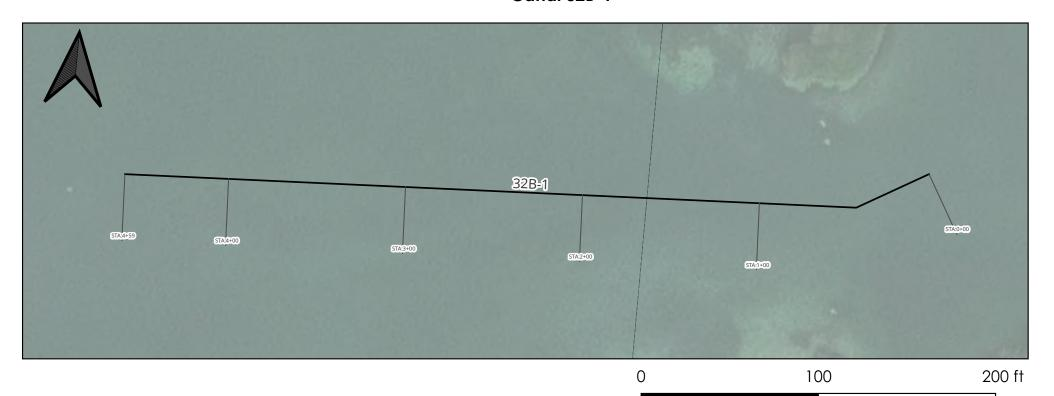
Survey Info

Survey Date	Volume	Survey Type
Mar 2024	0 cy	SB Profile
2019	390 cy	Est. from OPCC (Taylor)

*Volume presented represents total volume to permitted design. If no permitted design exists, volumes are based on maintenance plan below.

Limiting Depth at last Survey: -6.0 ft MLW at STA 1+70

Canal 32B-1



Maintenance Plan

Maintained Width: 20 FT

Maintained Depth: -5.00 MLW

Monitoring Frenquency: 2 years

Dredging Required: None

Min Dredge Target: -4.75 MLW

Number of Segments: 0

Dredge Length: 0 FT

Additonal Work:

Nav. Score After

<u>Maintenance</u>

Current

Completed

D+

 \Longrightarrow

B-

Maintenance Goal -

Vessel

<u>Iransitina</u>

Length: 24 ft

A - Unrestricted

Beam: 9 ft

Draft: 3.5 ft

Meeting

A - Unrestricted

Maneuvering
A - Unrestricted

Work Status

Designed: No

Permitted: No

Mitigated: Not Confirmed

Funded: No

Anticipated Completion: TBD

<u>Canal</u>



Canal Group: 5 Subdivision: MANCHESTER BAY / COREYS LANDING / BAY ISLES

Cross Streets: Perimieter Canal - Fair Oaks Ln. / Fair Oaks Pl. / Mistletoe Ln. / Grand Funding Category: Green

Bay blvd.

Existing Conditions: -

Primary Usage: Transit Avg Vessel Beam: 7 - 10 ft

Density of Water Access: 30% Avg Vessel Draft: 2 - 4 ft

Noted Damage to Structures: No Mapped Seagrass: Yes

Notable Exposures: Wind

Impediments: Overgrowth, Oyster Bar, Shoal

Date of Last Field Assessment: 14-Mar-24

<u>Design Parameters</u>

Existing Permit Info

Permit Depth: -5 MLW

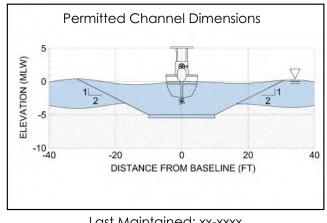
Permit Width: 20 FT

Placement Area: N/A

Existing Permits: FDEP: 41-0380753-001-EI

Permit Expiration: 9/18/2025

Length of Canal: 8161 ft



Last Maintained: xx-xxxx

Navigation Score

Canal Nav Score		
Max with Current Design Current Score		
В	С	

Transiting: C - local knowledge

Meeting/Overtaking: D - Conditionally Restricted

Maneuvering/docking: D - Conditionally Restricted

Marker Density: Adequate

Notes:

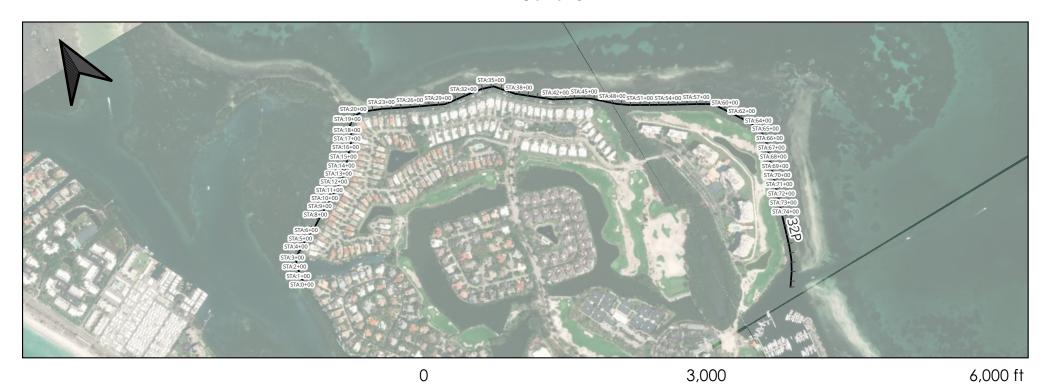
Survey Info

Survey Date	Volume	Survey Type
Mar 2024	5,398 cy	SB Profile
2019	3,437 cy	Est. from OPCC (Taylor)

*Volume presented represents total volume to permitted design. If no permitted design exists, volumes are based on maintenance plan below.

Limiting Depth at last Survey: -2.7 ft MLW at STA 33+40

Canal 32P



Maintenance Plan

Maintained Width: 20 FT

Maintained Depth: -5.00 MLW

Monitoring Frenquency: 1 year

Dredging Required: Yes

Min Dredge Target: -4.75 MLW

Number of Segments: Determine during future

project

Dredge Length: Determine during future project

Additional Work:

Nav. Score After

<u>Maintenance</u>

Current

Completed

С

=>

В

Maintenance Goal

Vessel

<u>Iransiting</u>

Length: 24 ft

A - Unrestricted

Beam: 9 ft

Draft: 3.5 ft

Meeting

B - As expected

Maneuvering C - local knowledge

Work Status

Designed: Yes

Permitted: Partially

Mitigated: Not Confirmed

Funded: No

Anticipated Completion: TBD

32P-1



Canal Group: 5 Subdivision: MANCHESTER BAY / COREYS LANDING / BAY ISLES

Funding Category: Blue Cross Streets:

Existing Conditions: -

Primary Usage: Transit Avg Vessel Beam: 7 - 10 ft

Density of Water Access: 50% Avg Vessel Draft: 2 - 4 ft

Noted Damage to Structures: No Mapped Seagrass: None

Mapped

Notable Exposures: None

Impediments: Shoal, Structure (revetment, Breakwater, etc)

Date of Last Field Assessment: 14-Mar-24

<u>Design Parameters</u>

Existing Permit Info

Permit Depth: N/A

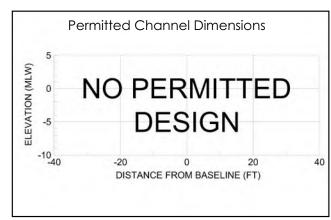
Permit Width: N/A

Placement Area: N/A

Existing Permits: N/A

Permit Expiration: N/A

Length of Canal: 4740 ft



Last Maintained: xx-xxxx

Navigation Score

Canal Nav Score		
Max with Current Design Current Score		
A	B-	

Transiting: B - As expected

Meeting/Overtaking: C - local knowledge

Maneuvering/docking: C - local knowledge

Marker Density: Adequate

Survey Info

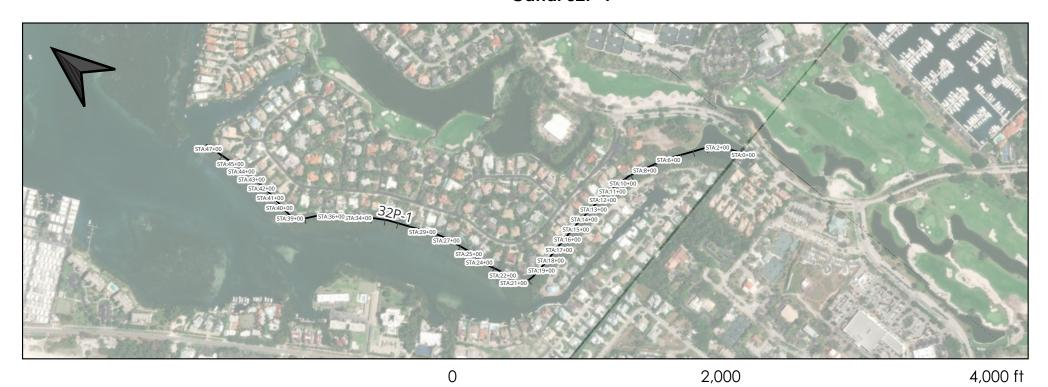
Survey Date	Volume	Survey Type
Mar 2024	443 cy	SB Profile
2019	2,032 cy	Est. from OPCC (Taylor)

*Volume presented represents total volume to permitted design. If no permitted design exists, volumes are based on maintenance plan below.

Limiting Depth at last Survey: -3.3 ft MLW at STA 43+00

Notes: Lots of manatees observed in canal. Bubbler at end of basin

Canal 32P-1



Maintenance Plan

Maintained Width: 20 FT

Maintained Depth: -5.00 MLW

Monitoring Frenquency: 1 year

Dredging Required: Yes

Min Dredge Target: -4.75 MLW

Number of Segments: Determine during future

project

Dredge Length: Determine during future project

Additional Work: Dredging required in north

stretch only

Nav. Score After

<u>Maintenance</u>

Current Completed

_

 \Rightarrow

Α

Maintenance Goal

Vessel Iransiting

Length: 24 ft A - Unrestricted

Beam: 9 ft Draft: 3.5 ft

Meeting
B - As expected

Maneuvering
C - local knowledge

Work Status

Designed: No

Permitted: No

Mitigated: Not Confirmed

Funded: No

Anticipated Completion: TBD

33



Canal Group: 5 Subdivision: BAY ISLES UNIT 01 / COUNTRY CLUB SHORES UNIT 5 SEC 4

Funding Category: Cross Streets: Harbor Cove Cir / Putter Ln

Green/Red

Existing Conditions: -

Primary Usage: Mooring/Dockage, Transit

Avg Vessel Beam: 7 - 10 ft

Density of Water Access: 60% Avg Vessel Draft: 2 - 4 ft

Noted Damage to Structures: No Mapped Seagrass: None

Notable Exposures: Waves, Wind

Impediments: None

Date of Last Field Assessment: 14-Mar-24

<u>Design Parameters</u>

Existing Permit Info

Permit Depth: -5 MLW

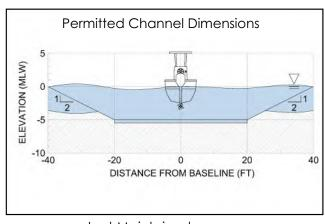
Permit Width: 40 FT

Placement Area: N/A

Existing Permits: FDEP: 58-01637883-001

Permit Expiration: 3/30/2005

Length of Canal: 1282 ft



Last Maintained: xx-xxxx

Navigation Score

Canal Nav Score		
Max with Current Design Current Score		
B+	B+	

Transiting: C - local knowledge

Meeting/Overtaking: B - As expected

Maneuvering/docking: B - As expected

Marker Density: Dense


Survey Info

Survey Date	Volume	Survey Type
Mar 2024	134 cy	SB Profile
2019	732 cy	Est. from OPCC (Taylor)

*Volume presented represents total volume to permitted design. If no permitted design exists, volumes are based on maintenance plan below.

Limiting Depth at last Survey: -2.2 ft MLW at STA 4+40

Notes: Split 33 at 33P and make west end 33-5. Seagrass observed on the north toe during March 2024 visit



Maintenance Plan

Maintained Width: 40 FT

Maintained Depth: -5.00 MLW

Monitoring Frenquency: 1 Year

Dredging Required: Yes

Min Dredge Target: -4.75 MLW

Number of Segments: Determine during future

project

Dredge Length: Determine during future project

Additional Work: Recommend shoal buoy until dredging can occur. Recommend marker adjustments once dredging is completed.

Nav. Score After

Maintenance

Current Completed $B+ \longrightarrow B+$

Maintenance Goal

<u>Vessel</u> <u>Iransiting</u> Length: 24 ft A - Unrestricted

Beam: 9 ft Draft: 3.5 ft

Meeting
A - Unrestricted

Maneuvering
A - Unrestricted

Work Status

Designed: Yes

Permitted: No

Mitigated: Not Confirmed

Funded: No

Anticipated Completion: TBD

33-1



Canal Group: 5 Subdivision: HARBOR COVE & PUTTER

Funding Category: Blue Cross Streets:

Existing Conditions: -

Primary Usage: Mooring/Dockage

Density of Water Access: 90%

Noted Damage to Structures: No

Notable Exposures: Wind

Impediments: None

Avg Vessel Beam: 7 - 10 ft

Avg Vessel Draft: 2 - 4 ft

Mapped Seagrass: None

Mapped

Date of Last Field Assessment: 14-Mar-24

<u>Design Parameters</u>

Existing Permit Info

Permit Depth: N/A


Permit Width: N/A

Placement Area: N/A

Existing Permits: No Permit History

Permit Expiration: N/A

Length of Canal: 1009 ft



Last Maintained: xx-xxxx

Navigation Score -

Canal Nav Score		
Max with Current Design Current Score		
B+	B+	

Transiting: A - Unrestricted

Meeting/Overtaking: B - As expected

Maneuvering/docking: B - As expected

Marker Density: None

Notes: Potential re-realignment

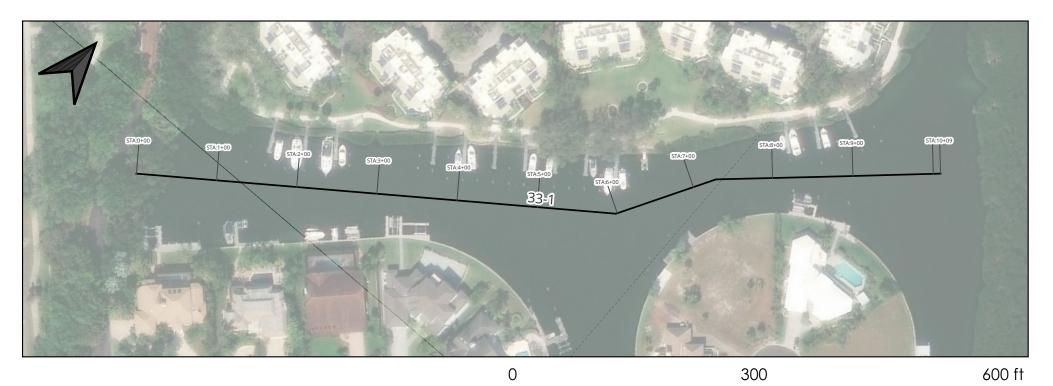
Survey Info

Survey Date	Volume	Survey Type
Mar 2024	0 cy	SB Profile
2019	678 cy	Est. from OPCC (Taylor)

*Volume presented represents total volume to permitted design. If no permitted design exists, volumes are based on maintenance plan below.

Limiting Depth at last Survey: -7.4 ft MLW at STA 10+00

Canal 33-1



Maintenance Plan

Maintained Width: 20 FT

Maintained Depth: -5.00 MLW

Monitoring Frenquency: 2 years

Dredging Required: None

Min Dredge Target: -4.75 MLW

Number of Segments: 0

Dredge Length: 0 FT

Additonal Work:

Nav. Score After

<u>Maintenance</u>

Current Completed

 $B+ \Longrightarrow B+$

Maintenance Goal

<u>Vessel</u> <u>Iransiting</u> Length: 24 ft A - Unrestricted

Beam: 9 ft

Draft: 3.5 ft

Meeting

B - As expected

Maneuvering
B - As expected

Work Status

Designed: No

Permitted: No

Mitigated: Not Confirmed

Funded: No

Anticipated Completion: TBD

33-2



Canal Group: 5 Subdivision: HARBOR COVE & PUTTER

Funding Category: Blue Cross Streets:

Existing Conditions: -

Primary Usage: Mooring/Dockage

Density of Water Access: 90%

Noted Damage to Structures: No

Notable Exposures: None

Impediments: None

Avg Vessel Beam: 7 - 10 ft

Avg Vessel Draft: 2 - 4 ft

Mapped Seagrass: None

Mapped

Date of Last Field Assessment: 14-Mar-24

<u>Design Parameters</u>

Existing Permit Info

Permit Depth: N/A

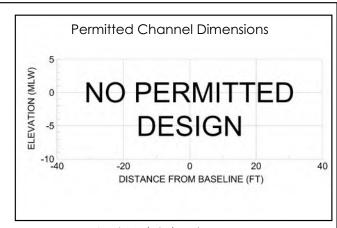
Permit Width: N/A

Placement Area: N/A

Existing Permits: No Permit History

Permit Expiration: N/A

Length of Canal: 916 ft



Last Maintained: xx-xxxx

Navigation Score -

Canal Nav Score		
Max with Current Design Current Score		
B+	B+	

Transiting: A - Unrestricted

Meeting/Overtaking: B - As expected

Maneuvering/docking: B - As expected

Marker Density: None

Notes:

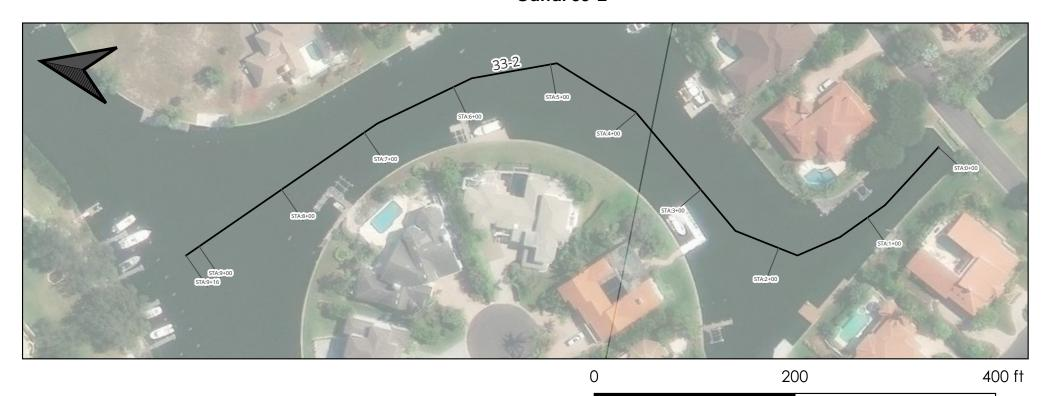
Survey Info

Survey Date	Volume	Survey Type
Mar 2024	23 cy	SB Profile
2019	678 cy	Est. from OPCC (Taylor)

*Volume presented represents total volume to permitted design. If no permitted design exists, volumes are based on maintenance plan below.

Limiting Depth at last Survey: -6.5 ft MLW at STA 1+00

Canal 33-2



Maintenance Plan

Maintained Width: 20 FT

Maintained Depth: -5.00 MLW

Monitoring Frenquency: 2 years

Dredging Required: None

Min Dredge Target: -4.75 MLW

Number of Segments: 0

Dredge Length: 0 FT

Additonal Work:

Nav. Score After

Maintenance

Current Completed

Maintenance Goal -

Vessel Iransiting
Length: 24 ft A - Unrestricted

Beam: 9 ft

Draft: 3.5 ft

Meeting

B+

B - As expected

Maneuvering
B - As expected

Work Status

Designed: No

Permitted: No

Mitigated: Not Confirmed

Funded: No

Anticipated Completion: TBD

33-3



Canal Group: 5 Subdivision: HARBOR COVE & PUTTER

Funding Category: Blue Cross Streets:

Existing Conditions: -

Primary Usage: Mooring/Dockage

Density of Water Access: 90% Avg Vessel Draft: 2 - 4 ft

Noted Damage to Structures: No Mapped Seagrass: None

Mapped

Notable Exposures: Wind

Impediments: None

Date of Last Field Assessment: 14-Mar-24

<u>Design Parameters</u>

Existing Permit Info

Permit Depth: N/A


Permit Width: N/A

Placement Area: N/A

Existing Permits: No Permit History

Permit Expiration: N/A

Length of Canal: 840 ft



Avg Vessel Beam: 7 - 10 ft

Last Maintained: xx-xxxx

Navigation Score -

<u>Canal Nav Score</u>		
Max with Current Design Current Scor		
B+	B+	

Transiting: A - Unrestricted

Meeting/Overtaking: B - As expected

Maneuvering/docking: B - As expected

Marker Density: None

Notes:

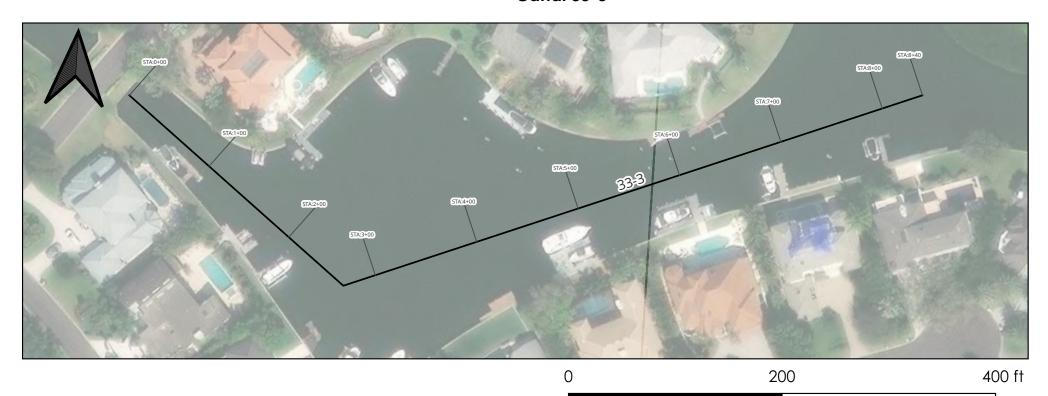
Survey Info

Survey Date	Volume	Survey Type
Mar 2024	71 cy	SB Profile
2019	678 cy	Est. from OPCC (Taylor)

*Volume presented represents total volume to permitted design. If no permitted design exists, volumes are based on maintenance plan below.

Limiting Depth at last Survey: -4.8 ft MLW at STA 1+00

Canal 33-3



Maintenance Plan

Maintained Width: 20 FT

Maintained Depth: -5.00 MLW

Monitoring Frenquency: 2 years

Dredging Required: None

Min Dredge Target: -4.75 MLW

Number of Segments: 0

Dredge Length: 0 FT

Additonal Work: Could maintain as a basin

Nav. Score After

Maintenance

Current

Completed

B+

B+

Maintenance Goal -

Vessel

<u>Iransiting</u>

Length: 24 ft

A - Unrestricted

Beam: 9 ft

Draft: 3.5 ft

Meeting

B - As expected

Maneuvering
B - As expected

Work Status -

Designed: No

Permitted: No

Mitigated: Not Confirmed

Funded: No

Anticipated Completion: TBD

33-4



Canal Group: 5 Subdivision: HARBOR COVE & PUTTER

Funding Category: Blue Cross Streets:

Existing Conditions: -

Primary Usage: Mooring/Dockage

Density of Water Access: 90%

Noted Damage to Structures: No

Notable Exposures: Wind

Impediments: None

Avg Vessel Beam: 7 - 10 ft

Avg Vessel Draft: 2 - 4 ft

Mapped Seagrass: None

Mapped

Date of Last Field Assessment: 14-Mar-24

<u>Design Parameters</u>

Existing Permit Info

Permit Depth: N/A

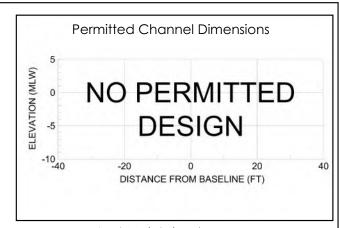
Permit Width: N/A

Placement Area: N/A

Existing Permits: No Permit History

Permit Expiration: N/A

Length of Canal: 577 ft



Last Maintained: xx-xxxx

Navigation Score -

Canal Nav Score		
Max with Current Design Current Score		
B+	B+	

Transiting: A - Unrestricted

Meeting/Overtaking: B - As expected

Maneuvering/docking: B - As expected

Marker Density: None

Notes:

Survey Info

Survey Date	Volume	Survey Type
Mar 2024	0 cy	SB Profile
2019	678 cy	Est. from OPCC (Taylor)

*Volume presented represents total volume to permitted design. If no permitted design exists, volumes are based on maintenance plan below.

Limiting Depth at last Survey: -7.7 ft MLW at STA 4+75

Canal 33-4



Maintenance Plan

Maintained Width: 20 FT

Maintained Depth: -5.00 MLW

Monitoring Frenquency: 2 years

Dredging Required: None

Min Dredge Target: -4.75 MLW

Number of Segments: 0

Dredge Length: 0 FT

Additonal Work:

Nav. Score After

<u>Maintenance</u>

Current

Completed

B+

B+

Maintenance Goal

Vessel

Iransitina

Length: 24 ft

A - Unrestricted

Beam: 9 ft

Draft: 3.5 ft

Meeting

B - As expected

Maneuvering

B - As expected

Work Status -

Designed: No

Permitted: No

Mitigated: Not Confirmed

Funded: No

Anticipated Completion: TBD

33-5



Canal Group: 5 Subdivision: HARBOR COVE & PUTTER

Funding Category: Blue Cross Streets:

Existing Conditions: -

Primary Usage: Mooring/Dockage

Density of Water Access: 90%

Noted Damage to Structures: No

Notable Exposures: Wind

Impediments: None

Avg Vessel Beam: 7 - 10 ft

Avg Vessel Draft: 2 - 4 ft

Mapped Seagrass: None

Mapped

Date of Last Field Assessment: 14-Mar-24

<u>Design Parameters</u>

Existing Permit Info

Permit Depth: N/A


Permit Width: N/A

Placement Area: N/A

Existing Permits: No Permit History

Permit Expiration:

Length of Canal: 775 ft



Last Maintained: xx-xxxx

Navigation Score -

Canal Nav Score		
<u>Cananta oc</u>	010	
Max with Current Design	Current Score	
\subset_{\perp}		
[C+	<u> </u>	

Transiting: A - Unrestricted

Meeting/Overtaking: B - As expected

Maneuvering/docking: B - As expected

Marker Density: None

Notes:

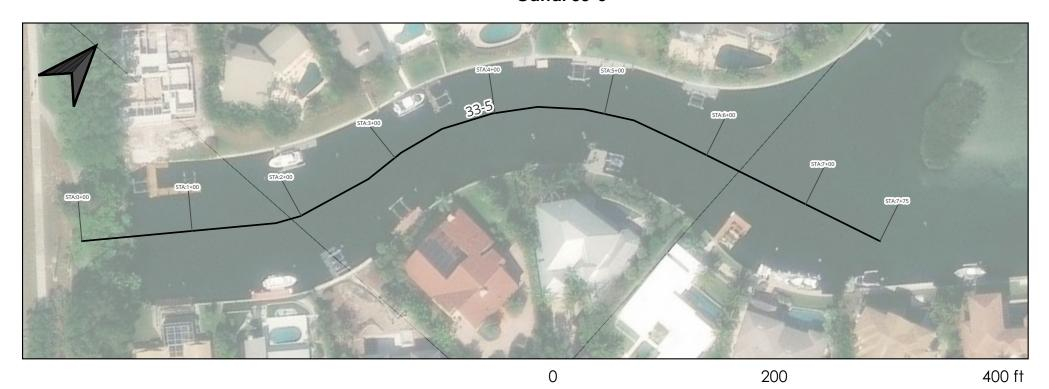
Survey Info

Survey Date	Volume	Survey Type
Mar 2024	4 cy	SB Profile
2019	468 cy	Est. from OPCC (Taylor)

*Volume presented represents total volume to permitted design. If no permitted design exists, volumes are based on maintenance plan below.

Limiting Depth at last Survey: -7.9 ft MLW at STA 1+00

Canal 33-5



Maintenance Plan

Maintained Width: 20 FT

Maintained Depth: -5.00 MLW

Monitoring Frenquency: 2 years

Dredging Required: None

Min Dredge Target: -4.75 MLW

Number of Segments: 0

Dredge Length: 0 FT

Additonal Work:

Nav. Score After

Maintenance

Current

Completed

C

 \Longrightarrow

В

Maintenance Goal

Vessel

Iransitina

Length: 24 ft

A - Unrestricted

Beam: 9 ft

Draft: 3.5 ft

Meeting

B - As expected

Maneuvering

B - As expected

Work Status

Designed: No

Permitted: No

Mitigated: Not Confirmed

Funded: No

Anticipated Completion: TBD

33A



Canal Group: 5 Subdivision: HARBOUR COURT

Funding Category: Red Cross Streets: Deepwater Canal

Existing Conditions: -

Primary Usage: Recreation, Transit

Density of Water Access: 0%

Noted Damage to Structures: No

Notable Exposures: Waves, Wind

Impediments: Seagrass, Shoal

Avg Vessel Beam: 7 - 10 ft

Avg Vessel Draft: 2 - 4 ft

Mapped Seagrass: None

Mapped

Date of Last Field Assessment: 14-Mar-24

<u>Design Parameters</u>

Existing Permit Info

Permit Depth: N/A


Permit Width: N/A

Placement Area: N/A

Existing Permits: No Permit History

Permit Expiration: N/A

Length of Canal: 0 ft



Last Maintained: xx-xxxx

Navigation Score -

Canal Nav Score			
Max with Current Design Current Score			
C+	C-		

Transiting: C - local knowledge

Meeting/Overtaking: C - local knowledge

Maneuvering/docking: D - Conditionally Restricted

Marker Density: None

Survey Info


Survey Date	Volume	Survey Type
Mar 2024	138 cy	SB Profile
2019	854 cy	Est. from OPCC (Taylor)

*Volume presented represents total volume to permitted design. If no permitted design exists, volumes are based on maintenance plan below.

Limiting Depth at last Survey: -3.7 ft MLW at STA 9+00

Notes: Shoals on both ends. Recommend marking with either PATONS or seagrass signs

Canal 33A



Maintenance Plan

Maintained Width: N/A

Maintained Depth: N/A

Monitoring Frenquency: N/A

Dredging Required: N/A

Min Dredge Target: N/A

Number of Segments: N/A

Dredge Length: N/A

Additional Work: Removed from the program

Nav. Score After

Maintenance

Current

Completed

N/A

Maintenance Goal

Vessel

Iransitina

Length: N/A ft

N/A

Beam: N/A ft

Draft: N/A ft

Meeting N/A

Maneuverina

N/A

Work Status

Designed: No

Permitted: No

Mitigated: Not Confirmed

Funded: No

Anticipated Completion: TBD

33B



Canal Group: 5 Subdivision: Harbourside to Harbor Cove

Funding Category: Green Cross Streets:

Existing Conditions: -

Primary Usage: Transit Avg Vessel Beam: 7 - 10 ft

Density of Water Access: 5% Avg Vessel Draft: 2 - 4 ft

Noted Damage to Structures: No Mapped Seagrass: None

Notable Exposures: Waves, Wind

Impediments: Oyster Bar

Date of Last Field Assessment: 14-Mar-24

<u>Design Parameters</u>

Existing Permit Info

Permit Depth: N/A

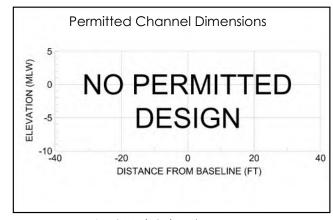
Permit Width: N/A

Placement Area: N/A

Existing Permits: No Permit History

Permit Expiration: N/A

Length of Canal: 6986 ft



Last Maintained: xx-xxxx

Navigation Score -

<u>Canal Nav Score</u>		
Max with Current Design Current Score		
B+	В	

Transiting: C - local knowledge

Meeting/Overtaking: C - local knowledge

Maneuvering/docking: D - Conditionally Restricted

Marker Density: Adequate

Notes:

Survey Info

Survey Date	Volume	Survey Type
Mar 2024	1,060 cy	SB Profile
2019	4,301 cy	Est. from OPCC (Taylor)

*Volume presented represents total volume to permitted design. If no permitted design exists, volumes are based on maintenance plan below.

Limiting Depth at last Survey: -3.5 ft MLW at STA 14+00

Canal 33B



Maintenance Plan

Maintained Width: 20 FT

Maintained Depth: -5.00 MLW

Monitoring Frenquency: 1 year

Dredging Required: Yes

Min Dredge Target: -4.75 MLW

Number of Segments: Determine during future

project

Dredge Length: Determine during future project

Additional Work: Spot dredging

Nav. Score After

Maintenance

Current Completed

B+

Maintenance Goal

<u>Vessel</u> <u>Iransiting</u>

Length: 24 ft A - Unrestricted

Beam: 9 ft

Draft: 3.5 ft

Meeting

B - As expected

Maneuvering

D - Conditionally Restricted

Work Status

Designed: No

Permitted: No

Mitigated: Not Confirmed

Funded: No

Anticipated Completion: TBD

33P



Canal Group: 5 Subdivision: FAIRWAY BAY 1 / BAY ISLES UNIT 01

Funding Category: Green Cross Streets: HARBOURSIDE Dr. / Harbor Cay Ln / Harbor Cay Dr. / Harbor Sound

Dr. / Harbor Point Rd. / Harbour Sound Dr. / Harnor Cove cir. / Putter Ln.

Existing Conditions:

Primary Usage: Mooring/Dockage, Transit

Density of Water Access: 60% Avg Vessel Draft: 2 - 4 ft

Noted Damage to Structures: No Mapped Seagrass: None

Mapped

Notable Exposures: Wind

Impediments: None

Date of Last Field Assessment: 14-Mar-24

<u>Design Parameters</u>

Existing Permit Info

Permit Depth: N/A

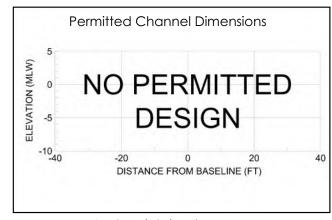
Permit Width: N/A

Placement Area: N/A

Existing Permits: No Permit History

Permit Expiration: N/A

Length of Canal: 2298 ft



Avg Vessel Beam: 7 - 10 ft

Last Maintained: xx-xxxx

Navigation Score

Canal Nav Score			
Max with Current Design Current Score			
В	С		

Transiting: A - Unrestricted

Meeting/Overtaking: B - As expected

Maneuvering/docking: C - local knowledge

Marker Density: None

Notes:

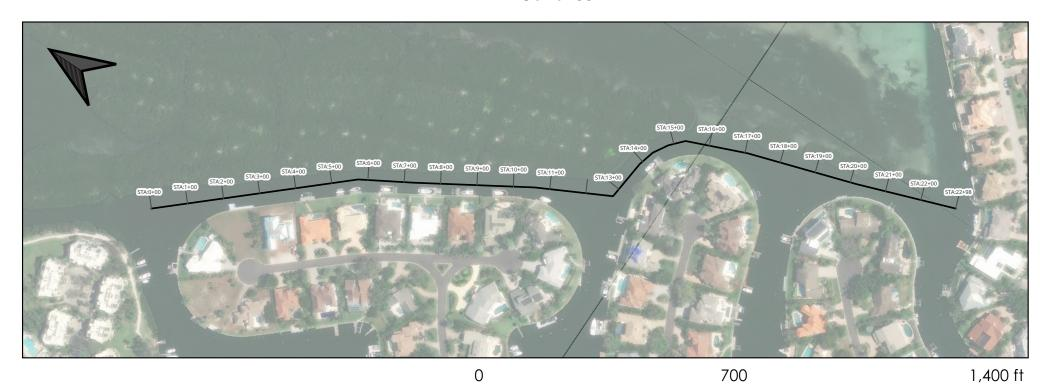
Survey Info

Survey Date	Volume	Survey Type
Mar 2024	0 cy	SB Profile
2019	1,418 cy	Est. from OPCC (Taylor)

*Volume presented represents total volume to permitted design. If no permitted design exists, volumes are based on maintenance plan below.

Limiting Depth at last Survey: -6.1 ft MLW at STA 17+10

Canal 33P



Maintenance Plan

Maintained Width: 20 FT

Maintained Depth: -5.00 MLW

Monitoring Frenquency: 2 years

Dredging Required: None

Min Dredge Target: -4.75 MLW

Number of Segments: 0

Dredge Length: 0 FT

Additional Work:

Nav. Score After

<u>Maintenance</u>

Current

Completed

C

 \Longrightarrow

В

Maintenance Goal

Vessel

Transiting

Length: 24 ft

A - Unrestricted

Beam: 9 ft

Draft: 3.5 ft

Meeting

B - As expected

Maneuvering

B - As expected

Work Status

Designed: No

Permitted: No

Mitigated: Not Confirmed

Funded: No

Anticipated Completion: TBD

34



Canal Group: 6 Subdivision: COUNTRY CLUB SHORES

Funding Category: Blue Cross Streets: Putter Ln / Golf Links Ln

Existing Conditions: -

Primary Usage: Mooring/Dockage

Density of Water Access: 90%

Noted Damage to Structures: No

Notable Exposures: Waves, Wind

Impediments: Dock/Lift

Avg Vessel Beam: 7 - 10 ft

Avg Vessel Draft: 2 - 4 ft

Mapped Seagrass: None

Mapped

Date of Last Field Assessment: 14-Mar-24

<u>Design Parameters</u>

Existing Permit Info

Permit Depth: -6 MLW

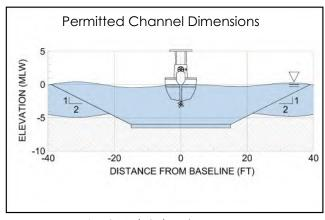
Permit Width: 30 FT

Placement Area: N/A

Existing Permits: FDEP: 58-01637883-001

Permit Expiration: 3/30/2005

Length of Canal: 1680 ft



Last Maintained: xx-xxxx

Navigation Score

Canal Nav Score			
Max with Current Design Current Score			
В	C+		

Transiting: B - As expected

Meeting/Overtaking: C - local knowledge

Maneuvering/docking: D - Conditionally Restricted

Marker Density: None


Notes: Local knowledge at entrance.

Survey Info

Survey Date	Volume	Survey Type
Mar 2024	904 cy	SB Profile
2019	919 cy	Est. from OPCC (Taylor)

*Volume presented represents total volume to permitted design. If no permitted design exists, volumes are based on maintenance plan below.

Limiting Depth at last Survey: -3 ft MLW at STA 10+91



Maintenance Plan

Maintained Width: 20 FT

Maintained Depth: -5.00 MLW

Monitoring Frenquency: 1 year

Dredging Required: Yes

Min Dredge Target: -4.75 MLW

Number of Segments: Determine during future

project

Dredge Length: Determine during future project

Additional Work: Maintain mouth to 6ft, interior to

5 ft

Nav. Score After

Maintenance

Current

Completed

C+

В

Maintenance Goal

Vessel

<u>Iransiting</u>

Length: 24 ft

A - Unrestricted

Beam: 9 ft

Draft: 3.5 ft

Meeting

B - As expected

Maneuvering C - local knowledge

Work Status

Designed: Yes

Permitted: No

Mitigated: Not Confirmed

Funded: No

Anticipated Completion: TBD

35



Canal Group: 6 Subdivision: COUNTRY CLUB SHORES

Funding Category: Blue Cross Streets: Golf Links Ln/ Chipping Ln

Existing Conditions: -

Primary Usage: Mooring/Dockage

Density of Water Access: 90%

Noted Damage to Structures: No

Notable Exposures: Waves, Wind

Impediments: Dock/Lift

Avg Vessel Beam: 7 - 10 ft

Avg Vessel Draft: 2 - 4 ft

Mapped Seagrass: None

Mapped

Date of Last Field Assessment: 14-Mar-24

<u>Design Parameters</u>

Existing Permit Info

Permit Depth: -6 MLW

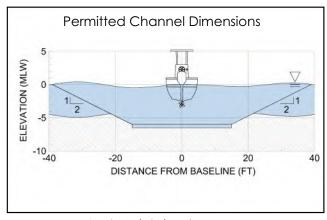
Permit Width: 30 FT

Placement Area: N/A

Existing Permits: FDEP: 58-01637883-001

Permit Expiration: 3/30/2005

Length of Canal: 1582 ft



Last Maintained: xx-xxxx

Navigation Score

Canal Nav Score			
Max with Current Design Current Score			
В	C+		

Transiting: B - As expected

Meeting/Overtaking: B - As expected

Maneuvering/docking: C - local knowledge

Marker Density: None

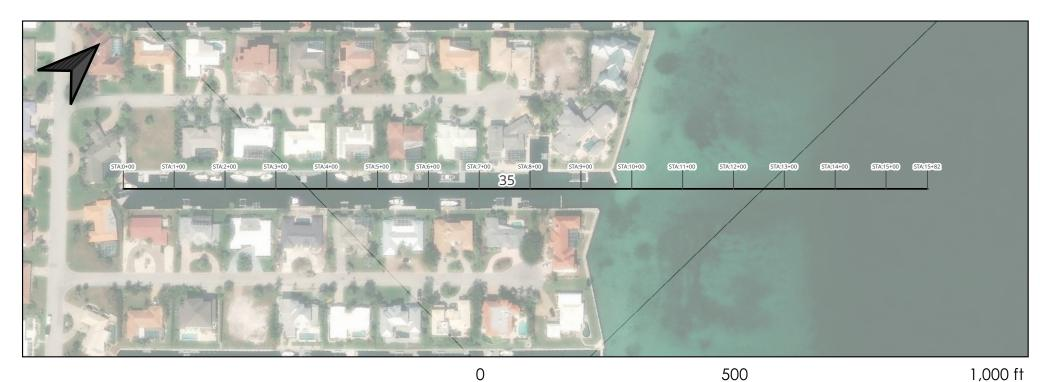
Notes:

Survey Info

Survey Date	Volume	Survey Type
Mar 2024	599 cy	SB Profile
2019	851 cy	Est. from OPCC (Taylor)

*Volume presented represents total volume to permitted design. If no permitted design exists, volumes are based on maintenance plan below.

Limiting Depth at last Survey: -3.7 ft MLW at STA 9+85



Maintenance Plan

Maintained Width: 20 FT

Maintained Depth: -5.00 MLW

Monitoring Frenquency: 1 year

Dredging Required: Yes

Min Dredge Target: -4.75 MLW

Number of Segments: Determine during future

project

Dredge Length: Determine during future project

Additional Work: Maintain mouth to 6ft, interior to

5 ft

Nav. Score After

Maintenance

Current

Completed

C+

=>

В

Maintenance Goal

Vessel

<u>Iransiting</u>

Length: 24 ft

A - Unrestricted

Beam: 9 ft

Draft: 3.5 ft

Meeting

B - As expected

Maneuvering C - local knowledge

Work Status

Designed: Yes

Permitted: No

Mitigated: Not Confirmed

Funded: No

Anticipated Completion: TBD

36



Canal Group: 6 Subdivision: COUNTRY CLUB SHORES

Funding Category: Blue Cross Streets: Chipping Ln / Wedge Ln

Existing Conditions: -

Primary Usage: Mooring/Dockage

Density of Water Access: 90%

Noted Damage to Structures: No

Notable Exposures: Waves, Wind

Impediments: Dock/Lift

Avg Vessel Beam: 7 - 10 ft

Avg Vessel Draft: 2 - 4 ft

Mapped Seagrass: None

Mapped

Date of Last Field Assessment: 14-Mar-24

<u>Design Parameters</u>

Existing Permit Info

Permit Depth: -6 MLW


Permit Width: 30 FT

Placement Area: N/A

Existing Permits: FDEP: 58-01637883-001

Permit Expiration: 3/30/2005

Length of Canal: 1615ft



Last Maintained: xx-xxxx

Navigation Score

Canal Nav Score			
Max with Current Design Current Score			
В	C+		

Transiting: B - As expected

Meeting/Overtaking: B - As expected

Maneuvering/docking: C - local knowledge

Marker Density: None


Notes: One large class vessel docked in canal

Survey Info

Survey Date	Volume	Survey Type
Mar 2024	800 cy	SB Profile
2019	884 cy	Est. from OPCC (Taylor)

*Volume presented represents total volume to permitted design. If no permitted design exists, volumes are based on maintenance plan below.

Limiting Depth at last Survey: -3.6 ft MLW at STA 9+80



Maintenance Plan

Maintained Width: 20 FT

Maintained Depth: -5.00 MLW

Monitoring Frenquency: 1 year

Dredging Required: Yes

Min Dredge Target: -4.75 MLW

Number of Segments: Determine during future

project

Dredge Length: Determine during future project

Additional Work: Maintain mouth to 6ft, interior to

5 ft

Nav. Score After

Maintenance

Current

Completed

C+

В

Maintenance Goal

<u>Vessel</u>

<u>Iransiting</u>

Length: 24 ft

A - Unrestricted

Beam: 9 ft

Draft: 3.5 ft

Meeting

B - As expected

Maneuvering C - local knowledge

Work Status

Designed: Yes

Permitted: No

Mitigated: Not Confirmed

Funded: No

Anticipated Completion: TBD

37



Canal Group: 6 Subdivision: COUNTRY CLUB SHORES

Funding Category: Blue Cross Streets: Wedge Ln / Birdie Ln

Existing Conditions: -

Primary Usage: Mooring/Dockage

Density of Water Access: 90%

Noted Damage to Structures: No

Notable Exposures: Waves, Wind

Impediments: Dock/Lift

Avg Vessel Beam: 7 - 10 ft

Avg Vessel Draft: 2 - 4 ft

Mapped Seagrass: None

Mapped

Date of Last Field Assessment: 14-Mar-24

<u>Design Parameters</u>

Existing Permit Info

Permit Depth: -6 MLW


Permit Width: 30 FT

Placement Area: N/A

Existing Permits: FDEP: 58-01637883-001

Permit Expiration: 3/30/2005

Length of Canal: 1676 ft



Last Maintained: xx-xxxx

Navigation Score -

Canal Nav Score		
Max with Current Design Current Scor		
В	В	

Transiting: B - As expected

Meeting/Overtaking: B - As expected

Maneuvering/docking: C - local knowledge

Marker Density: None

Notes:

Survey Info

Survey Date	Volume	Survey Type
Mar 2024	663 cy	SB Profile
2019	893 cy	Est. from OPCC (Taylor)

*Volume presented represents total volume to permitted design. If no permitted design exists, volumes are based on maintenance plan below.

Limiting Depth at last Survey: -3.5 ft MLW at STA 10+35



Maintenance Plan

Maintained Width: 20 FT

Maintained Depth: -5.00 MLW

Monitoring Frenquency: 1 year

Dredging Required: Yes

Min Dredge Target: -4.75 MLW

Number of Segments: Determine during future

project

Dredge Length: Determine during future project

Additional Work: Maintain mouth to 6ft, interior to

5 ft

Nav. Score After

Maintenance

Current

Completed

В

 \Longrightarrow

В

Maintenance Goal

Vessel

<u>Iransiting</u>

Length: 24 ft

A - Unrestricted

Beam: 9 ft

Draft: 3.5 ft

Meeting

B - As expected

Maneuvering
C - local knowledge

Work Status

Designed: Yes

Permitted: No

Mitigated: Not Confirmed

Funded: No

Anticipated Completion: TBD

38



Canal Group: 6 Subdivision: COUNTRY CLUB SHORES

Funding Category: Blue Cross Streets: Birdie Ln / Putting Green Ln

Existing Conditions: -

Primary Usage: Mooring/Dockage

Density of Water Access: 90%

Noted Damage to Structures: No

Notable Exposures: Waves, Wind

Impediments: Dock/Lift

Avg Vessel Beam: 7 - 10 ft

Avg Vessel Draft: 2 - 4 ft

Mapped Seagrass: None

Mapped

Date of Last Field Assessment: 14-Mar-24

<u>Design Parameters</u>

Existing Permit Info

Permit Depth: -6 MLW

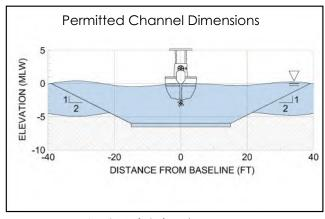
Permit Width: 30 FT

Placement Area: N/A

Existing Permits: FDEP: 58-01637883-001

Permit Expiration: 3/30/2005

Length of Canal: 1676 ft



Last Maintained: xx-xxxx

Navigation Score

Canal Nav Score			
Max with Current Design Current Scor			
В	C+		

Transiting: A - Unrestricted

Meeting/Overtaking: B - As expected

Maneuvering/docking: C - local knowledge

Marker Density: None

Notes:

Survey Info

Survey Date	Volume	Survey Type
Mar 2024	1,186 cy	SB Profile
2019	896 cy	Est. from OPCC (Taylor)

*Volume presented represents total volume to permitted design. If no permitted design exists, volumes are based on maintenance plan below.

Limiting Depth at last Survey: -4.1 ft MLW at STA 10+35



Maintenance Plan

Maintained Width: 20 FT

Maintained Depth: -5.00 MLW

Monitoring Frenquency: 1 year

Dredging Required: Yes

Min Dredge Target: -4.75 MLW

Number of Segments: Determine during future

project

Dredge Length: Determine during future project

Additional Work: Maintain mouth to 6ft, interior to

5 ft

Nav. Score After

Maintenance

Current

Completed

C+

 \Longrightarrow

В

Maintenance Goal

Vessel

<u>Iransiting</u>

Length: 24 ft

A - Unrestricted

Beam: 9 ft

Draft: 3.5 ft

Meeting

B - As expected

Maneuvering
C - local knowledge

Work Status

Designed: Yes

Permitted: No

Mitigated: Not Confirmed

Funded: No

Anticipated Completion: TBD



Canal Group: 6 Subdivision: COUNTRY CLUB SHORES

Cross Streets: Putting Green Ln / Yardarm Ln Funding Category: Blue

Existing Conditions: -

Primary Usage: Mooring/Dockage

Density of Water Access: 90%

Noted Damage to Structures: No

Notable Exposures: Waves, Wind

Impediments: Dock/Lift

Avg Vessel Beam: 7 - 10 ft

Avg Vessel Draft: 2 - 4 ft

Mapped Seagrass: None

Mapped

Date of Last Field Assessment: 14-Mar-24

<u>Design Parameters</u>

Existing Permit Info

Permit Depth: -5 MLW

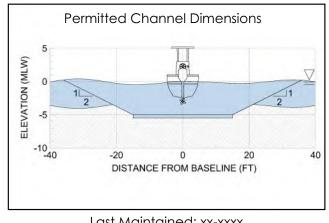
Permit Width: 30 FT

Placement Area: N/A

Existing Permits: FDEP: 58-01637883-001

Permit Expiration: 3/30/2005

Length of Canal: 1744 ft



Last Maintained: xx-xxxx

Navigation Score

Canal Nav Score		
Max with Current Design	Current Score	
В	C+	

Transiting: B - As expected

Meeting/Overtaking: B - As expected

Maneuvering/docking: C - local knowledge

Marker Density: None


Notes: Restricted equipment access

Survey Info

Survey Date	Volume	Survey Type
Mar 2024	200 cy	SB Profile
2019	901 cy	Est. from OPCC (Taylor)

*Volume presented represents total volume to permitted design. If no permitted design exists, volumes are based on maintenance plan below.

Limiting Depth at last Survey: -3.9 ft MLW at STA 10+50



Maintenance Plan

Maintained Width: 20 FT

Maintained Depth: -5.00 MLW

Monitoring Frenquency: 1 year

Dredging Required: None

Min Dredge Target: -4.75 MLW

Number of Segments: 0

Dredge Length: 0 FT

Additional Work:

Nav. Score After

<u>Maintenance</u>

Current

Completed

C+

 \Longrightarrow

В

Maintenance Goal

Vessel

<u>Iransiting</u>

Length: 24 ft

A - Unrestricted

Beam: 9 ft

Draft: 3.5 ft

Meeting

B - As expected

Maneuvering
C - local knowledge

Work Status

Designed: Yes

Permitted: No

Mitigated: Not Confirmed

Funded: No

Anticipated Completion: TBD

40



Canal Group: 6 Subdivision: COUNTRY CLUB SHORES

Funding Category: Blue Cross Streets: Yardarm Ln / Bowspirit Ln

Existing Conditions: -

Primary Usage: Mooring/Dockage

Density of Water Access: 90%

Noted Damage to Structures: No

Notable Exposures: Waves, Wind

Impediments: Dock/Lift

Avg Vessel Beam: 7 - 10 ft

Avg Vessel Draft: 2 - 4 ft

Mapped Seagrass: None

Mapped

Date of Last Field Assessment: 14-Mar-24

<u>Design Parameters</u>

Existing Permit Info

Permit Depth: -5 MLW

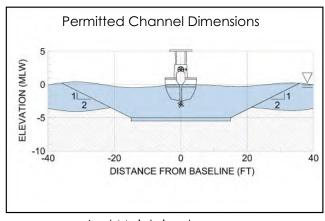
Permit Width: 30 FT

Placement Area: N/A

Existing Permits: FDEP: 58-01637883-001

Permit Expiration: 3/30/2005

Length of Canal: 1867 ft



Last Maintained: xx-xxxx

Navigation Score -

<u>Canal Nav Score</u>		
Max with Current Design	Current Score	
В	В	
В	В	

Transiting: B - As expected

Meeting/Overtaking: B - As expected

Maneuvering/docking: C - local knowledge

Marker Density: None

Notes: Restricted equipment access

Survey Info

Survey Date	Volume	Survey Type
Mar 2024	267 cy	SB Profile
2019	908 cy	Est. from OPCC (Taylor)

*Volume presented represents total volume to permitted design. If no permitted design exists, volumes are based on maintenance plan below.

Limiting Depth at last Survey: -3.7 ft MLW at STA 11+40



Maintenance Plan

Maintained Width: 20 FT

Maintained Depth: -5.00 MLW

Monitoring Frenquency: 1 year

Dredging Required: None

Min Dredge Target: -4.75 MLW

Number of Segments: 0

Dredge Length: 0 FT

Additonal Work:

Nav. Score After

Maintenance

Current

Completed

В

 \Rightarrow

В

Maintenance Goal

Vessel

<u>Transiting</u>

Length: 24 ft

A - Unrestricted

Beam: 9 ft

Draft: 3.5 ft

Meeting

B - As expected

Maneuvering
C - local knowledge

Work Status

Designed: Yes

Permitted: No

Mitigated: Not Confirmed

Funded: No

Anticipated Completion: TBD

41



Canal Group: 6 Subdivision: COUNTRY CLUB SHORES

Funding Category: Blue Cross Streets: Bowspirit / Ranger Ln

Existing Conditions: -

Primary Usage: Mooring/Dockage

Density of Water Access: 90%

Noted Damage to Structures: No

Notable Exposures: Waves, Wind

Impediments: Dock/Lift

Avg Vessel Beam: 7 - 10 ft

Avg Vessel Draft: 2 - 4 ft

Mapped Seagrass: None

Mapped

Date of Last Field Assessment: 14-Mar-24

<u>Design Parameters</u>

Existing Permit Info

Permit Depth: -5 MLW

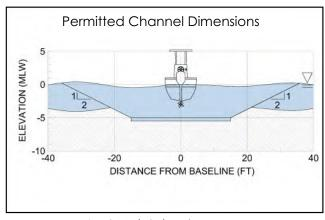
Permit Width: 30 FT

Placement Area: N/A

Existing Permits: FDEP: 58-01637883-001

Permit Expiration: 3/30/2005

Length of Canal: 1991 ft



Last Maintained: xx-xxxx

Navigation Score

Canal Nav Score		
Max with Current Design	Current Score	
В	C+	

Transiting: A - Unrestricted

Meeting/Overtaking: B - As expected

Maneuvering/docking: C - local knowledge

Marker Density: None

Notes: Restricted equipment access

Survey Info

Survey Date	Volume	Survey Type
Mar 2024	204 cy	SB Profile
2019	934 cy	Est. from OPCC (Taylor)

*Volume presented represents total volume to permitted design. If no permitted design exists, volumes are based on maintenance plan below.

Limiting Depth at last Survey: -4.1 ft MLW at STA 12+58



Maintenance Plan

Maintained Width: 20 FT

Maintained Depth: -5.00 MLW

Monitoring Frenquency: 1 year

Dredging Required: None

Min Dredge Target: -4.75 MLW

Number of Segments: 0

Dredge Length: 0 FT

Additional Work:

Nav. Score After

<u>Maintenance</u>

Current

Completed

C+

В

Maintenance Goal

Vessel

<u>Iransiting</u>

Length: 24 ft

A - Unrestricted

Beam: 9 ft

Draft: 3.5 ft

Meeting

B - As expected

Maneuvering
C - local knowledge

Work Status

Designed: Yes

Permitted: No

Mitigated: Not Confirmed

Funded: No

Anticipated Completion: TBD

42



Canal Group: 6 Subdivision: COUNTRY CLUB SHORES

Funding Category: Blue Cross Streets: Ranger Ln / Haylard Ln

Existing Conditions: -

Primary Usage: Mooring/Dockage

Density of Water Access: 90%

Noted Damage to Structures: No

Notable Exposures: Waves, Wind

Impediments: Dock/Lift

Avg Vessel Beam: 7 - 10 ft

Avg Vessel Draft: 2 - 4 ft

Mapped Seagrass: None

Mapped

Date of Last Field Assessment: 14-Mar-24

<u>Design Parameters</u>

Existing Permit Info

Permit Depth: -5 MLW

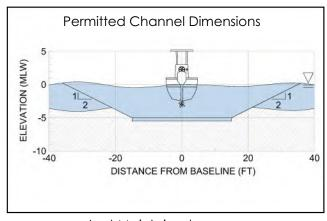
Permit Width: 30 FT

Placement Area: N/A

Existing Permits: FDEP: 58-01637883-001

Permit Expiration: 3/30/2005

Length of Canal: 2117 ft



Last Maintained: xx-xxxx

Navigation Score -

Canal Nav Score		
Current Score		
B+		

Transiting: B - As expected

Meeting/Overtaking: B - As expected

Maneuvering/docking: C - local knowledge

Marker Density: None

Notes: Restricted equipment access

Survey Info

Survey Date	Volume	Survey Type
Mar 2024	236 cy	SB Profile
2019	981 cy	Est. from OPCC (Taylor)

*Volume presented represents total volume to permitted design. If no permitted design exists, volumes are based on maintenance plan below.

Limiting Depth at last Survey: -3.8 ft MLW at STA 13+48



Maintenance Plan

Maintained Width: 20 FT

Maintained Depth: -5.00 MLW

Monitoring Frenquency: 1 year

Dredging Required: None

Min Dredge Target: -4.75 MLW

Number of Segments: 0

Dredge Length: 0 FT

Additional Work:

Nav. Score After

Maintenance

Current

Completed

B+

B+

Maintenance Goal

Vessel

<u>Iransiting</u>

Length: 24 ft

A - Unrestricted

Beam: 9 ft

Draft: 3.5 ft

Meeting

B - As expected

Maneuvering
C - local knowledge

Work Status

Designed: Yes

Permitted: No

Mitigated: Not Confirmed

Funded: No

Anticipated Completion: TBD

43



Canal Group: 6 Subdivision: COUNTRY CLUB SHORES

Funding Category: Blue Cross Streets: Haylard Ln / Spinnaker Ln

Existing Conditions: -

Primary Usage: Mooring/Dockage, Transit

Density of Water Access: 75%

Noted Damage to Structures: No

Notable Exposures: Waves, Wind

Impediments: None

Avg Vessel Beam: 7 - 10 ft

Avg Vessel Draft: 2 - 4 ft

Mapped Seagrass: None

Mapped

Date of Last Field Assessment: 14-Mar-24

<u>Design Parameters</u>

Existing Permit Info

Permit Depth: -5 MLW

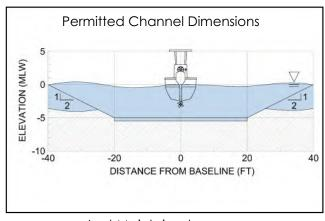
Permit Width: 40 FT

Placement Area: N/A

Existing Permits: FDEP: 58-01637883-001

Permit Expiration: 3/30/2005

Length of Canal: 1843 ft



Last Maintained: xx-xxxx

Navigation Score -

Canal Nav Score		
Max with Current Design	Current Score	
B+	B+	

Transiting: A - Unrestricted

Meeting/Overtaking: A - Unrestricted

Maneuvering/docking: B - As expected

Marker Density: Adequate

Notes:

Survey Info

Survey Date	Volume	Survey Type
Mar 2024	292 cy	SB Profile
2019	1,234 cy	Est. from OPCC (Taylor)

*Volume presented represents total volume to permitted design. If no permitted design exists, volumes are based on maintenance plan below.

Limiting Depth at last Survey: -4.5 ft MLW at STA 1+00



Maintenance Plan

Maintained Width: 40 FT

Maintained Depth: -5.00 MLW

Monitoring Frenquency: 1 year

Dredging Required: None

Min Dredge Target: -4.75 MLW

Number of Segments: 0

Dredge Length: 0 FT

Additional Work: Consider splitting in the future

Nav. Score After

<u>Maintenance</u>

Current Completed

B+ <u></u> ⇒

B+

Maintenance Goal

Vessel Transiting

Length: 24 ft A - Unrestricted

Beam: 9 ft

Draft: 3.5 ft

Meeting

A - Unrestricted

Maneuvering
B - As expected

Work Status

Designed: Yes

Permitted: No

Mitigated: Not Confirmed

Funded: No

Anticipated Completion: TBD

44



Canal Group: 6 Subdivision: COUNTRY CLUB SHORES

Funding Category: Blue Cross Streets: Spinnaker Ln / Hornblower Ln

Existing Conditions: -

Primary Usage: Mooring/Dockage

Density of Water Access: 90%

Noted Damage to Structures: No

Notable Exposures: Waves, Wind

Impediments: Dock/Lift

Avg Vessel Beam: 7 - 10 ft

Avg Vessel Draft: 2 - 4 ft

Mapped Seagrass: None

Mapped

Date of Last Field Assessment: 14-Mar-24

<u>Design Parameters</u>

Existing Permit Info

Permit Depth: -5 MLW

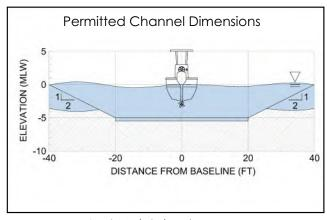
Permit Width: 40 FT

Placement Area: N/A

Existing Permits: FDEP: 58-01637883-001

Permit Expiration: 3/30/2005

Length of Canal: 967 ft



Last Maintained: xx-xxxx

Navigation Score -

Score
١.

Transiting: A - Unrestricted

Meeting/Overtaking: A - Unrestricted

Maneuvering/docking: B - As expected

Marker Density: None

Notes:

Survey Info

Survey Date	Volume	Survey Type
Mar 2024	307 cy	SB Profile
2019	592 cy	Est. from OPCC (Taylor)

*Volume presented represents total volume to permitted design. If no permitted design exists, volumes are based on maintenance plan below.

Limiting Depth at last Survey: -4.4 ft MLW at STA 7+25



Maintenance Plan

Maintained Width: 20 FT

Maintained Depth: -5.00 MLW

Monitoring Frenquency: 2 years

Dredging Required: None

Min Dredge Target: -4.75 MLW

Number of Segments: 0

Dredge Length: 0 FT

Additonal Work:

Nav. Score After

Maintenance

Current

Completed

Α

=>

Α

Maintenance Goal

Vessel

<u>Iransiting</u>

Length: 24 ft

A - Unrestricted

Beam: 9 ft

Draft: 3.5 ft

Meeting

A - Unrestricted

Maneuvering
B - As expected

Work Status -

Designed: Yes

Permitted: No

Mitigated: Not Confirmed

Funded: No

Anticipated Completion: TBD

45



Canal Group: 6 Subdivision: COUNTRY CLUB SHORES

Funding Category: Blue Cross Streets: Hornblower Ln / Gunwale Ln

Existing Conditions: -

Primary Usage: Mooring/Dockage

Density of Water Access: 90%

Noted Damage to Structures: No

Notable Exposures: Waves, Wind

Impediments: None

Avg Vessel Beam: 7 - 10 ft

Avg Vessel Draft: 2 - 4 ft

Mapped Seagrass: None

Mapped

Date of Last Field Assessment: 14-Mar-24

<u>Design Parameters</u>

Existing Permit Info

Permit Depth: -5 MLW

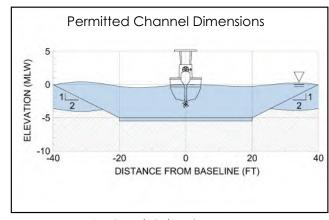
Permit Width: 40 FT

Placement Area: N/A

Existing Permits: FDEP: 58-01637883-001

Permit Expiration: 3/30/2005

Length of Canal: 980 ft



Last Maintained: xx-xxxx

Navigation Score -

<u>Canal Nav Score</u>		
Max with Current Design	Current Score	
Α	Α	

Transiting: A - Unrestricted

Meeting/Overtaking: A - Unrestricted

Maneuvering/docking: A - Unrestricted

Marker Density: None

Notes:

Survey Info

Survey Date	Volume	Survey Type
Mar 2024	123 cy	SB Profile
2019	607 cy	Est. from OPCC (Taylor)

*Volume presented represents total volume to permitted design. If no permitted design exists, volumes are based on maintenance plan below.

Limiting Depth at last Survey: -5 ft MLW at STA 7+65



Maintenance Plan

Maintained Width: 20 FT

Maintained Depth: -5.00 MLW

Monitoring Frenquency: 2 years

Dredging Required: None

Min Dredge Target: -4.75 MLW

Number of Segments: 0

Dredge Length: 0 FT

Additonal Work:

Nav. Score After

<u>Maintenance</u>

Current

Completed

Α



Α

Maintenance Goal

Vessel

<u>Iransiting</u>

Length: 24 ft

A - Unrestricted

Beam: 9 ft

Draft: 3.5 ft

Meeting

A - Unrestricted

Maneuvering
A - Unrestricted

Work Status -

Designed: Yes

Permitted: No

Mitigated: Not Confirmed

Funded: No

Anticipated Completion: TBD

46



Canal Group: 6 Subdivision: COUNTRY CLUB SHORES

Funding Category: Blue Cross Streets: Gunwale Ln/ Outrigger Ln

Existing Conditions: -

Primary Usage: Mooring/Dockage

Density of Water Access: 90%

Noted Damage to Structures: No

Notable Exposures: Waves, Wind

Impediments: None

Avg Vessel Beam: 7 - 10 ft

Avg Vessel Draft: 2 - 4 ft

Mapped Seagrass: None

Mapped

Date of Last Field Assessment: 14-Mar-24

<u>Design Parameters</u>

Existing Permit Info

Permit Depth: -5 MLW

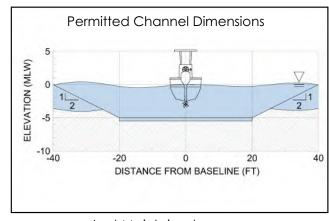
Permit Width: 40 FT

Placement Area: N/A

Existing Permits: FDEP: 58-01637883-001

Permit Expiration: 3/30/2005

Length of Canal: 1031 ft



Last Maintained: xx-xxxx

Navigation Score -

Canal Nav Score		
Max with Current Design	Current Score	
Α	Α	

Transiting: A - Unrestricted

Meeting/Overtaking: A - Unrestricted

Maneuvering/docking: A - Unrestricted

Marker Density: None

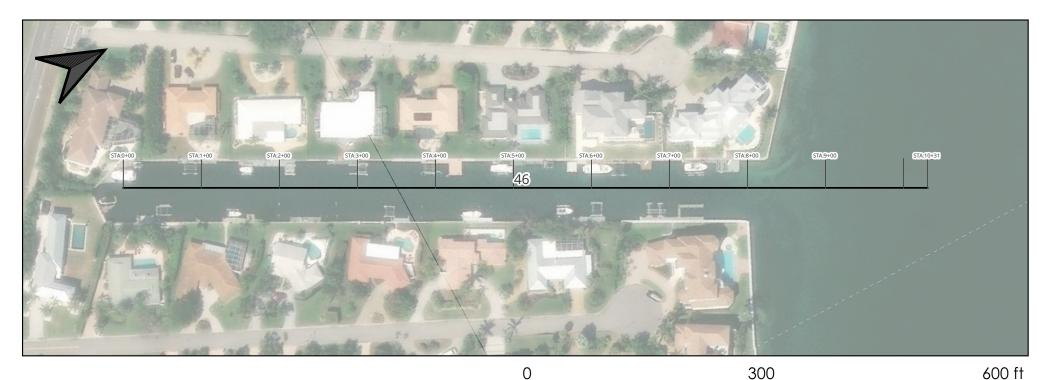
Notes:

Survey Info

Survey Date	Volume	Survey Type
Mar 2024	94 cy	SB Profile
2019	672 cy	Est. from OPCC (Taylor)

*Volume presented represents total volume to permitted design. If no permitted design exists, volumes are based on maintenance plan below.

Limiting Depth at last Survey: -4.5 ft MLW at STA 8+20



Maintenance Plan

Maintained Width: 20 FT

Maintained Depth: -5.00 MLW

Monitoring Frenquency: 2 years

Dredging Required: None

Min Dredge Target: -4.75 MLW

Number of Segments: 0

Dredge Length: 0 FT

Additonal Work:

Nav. Score After

<u>Maintenance</u>

Current

Completed

Α

=>

Α

Maintenance Goal

Vessel

Iransiting

Length: 24 ft

A - Unrestricted

Beam: 9 ft

Draft: 3.5 ft

Meeting

A - Unrestricted

Maneuvering
A - Unrestricted

Work Status

Designed: Yes

Permitted: No

Mitigated: Not Confirmed

Funded: No

Anticipated Completion: TBD

47



Canal Group: 6 Subdivision: COUNTRY CLUB SHORES

Funding Category: Blue Cross Streets: Outrigger Ln / Cutter Ln

Existing Conditions: -

Primary Usage: Mooring/Dockage

Density of Water Access: 90%

Noted Damage to Structures: No

Notable Exposures: Waves, Wind

Impediments: None

Avg Vessel Beam: 7 - 10 ft

Avg Vessel Draft: 2 - 4 ft

Mapped Seagrass: None

Mapped

Date of Last Field Assessment: 14-Mar-24

<u>Design Parameters</u>

Existing Permit Info

Permit Depth: -5 MLW

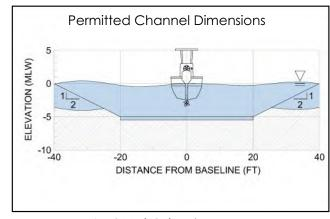
Permit Width: 40 FT

Placement Area: N/A

Existing Permits: FDEP: 58-01637883-001

Permit Expiration: 3/30/2005

Length of Canal: 1093 ft



Last Maintained: xx-xxxx

Navigation Score -

Canal Nav Score		
Current Score		
Α		

Transiting: A - Unrestricted

Meeting/Overtaking: A - Unrestricted

Maneuvering/docking: A - Unrestricted

Marker Density: None

Notes:

Survey Info

Survey Date	Volume	Survey Type
Mar 2024	143 cy	SB Profile
2019	766 cy	Est. from OPCC (Taylor)

*Volume presented represents total volume to permitted design. If no permitted design exists, volumes are based on maintenance plan below.

Limiting Depth at last Survey: -4.6 ft MLW at STA 5+00



Maintenance Plan

Maintained Width: 20 FT

Maintained Depth: -5.00 MLW

Monitoring Frenquency: 2 years

Dredging Required: None

Min Dredge Target: -4.75 MLW

Number of Segments: 0

Dredge Length: 0 FT

Additonal Work:

Nav. Score After

Maintenance

Current

Completed

Α



Α

Maintenance Goal

Vessel

<u>Iransiting</u>

Length: 24 ft

A - Unrestricted

Beam: 9 ft

Draft: 3.5 ft

Meeting

A - Unrestricted

Maneuvering
A - Unrestricted

Work Status

Designed: Yes

Permitted: No

Mitigated: Not Confirmed

Funded: No

Anticipated Completion: TBD

48



Canal Group: 6 Subdivision: COUNTRY CLUB SHORES

Funding Category: Blue Cross Streets: Cutter Ln / Yawl Ln

Existing Conditions: -

Primary Usage: Mooring/Dockage

Density of Water Access: 90%

Noted Damage to Structures: No

Notable Exposures: Waves, Wind

Impediments: None

Avg Vessel Beam: 7 - 10 ft

Avg Vessel Draft: 2 - 4 ft

Mapped Seagrass: None

Mapped

Date of Last Field Assessment: 14-Mar-24

<u>Design Parameters</u>

Existing Permit Info

Permit Depth: -5 MLW


Permit Width: 40 FT

Placement Area: N/A

Existing Permits: FDEP: 58-01637883-001

Permit Expiration: 3/30/2005

Length of Canal: 1066 ft



Last Maintained: xx-xxxx

Navigation Score -

<u>Canal Nav Score</u>		
Max with Current Design	Current Score	
В	С	

Transiting: A - Unrestricted

Meeting/Overtaking: A - Unrestricted

Maneuvering/docking: A - Unrestricted

Marker Density: None

Notes:

Survey Info

Survey Date	Volume	Survey Type
Mar 2024	258 cy	SB Profile
2019	649 cy	Est. from OPCC (Taylor)

*Volume presented represents total volume to permitted design. If no permitted design exists, volumes are based on maintenance plan below.

Limiting Depth at last Survey: -4.1 ft MLW at STA 9+10



Maintenance Plan

Maintained Width: 20 FT

Maintained Depth: -5.00 MLW

Monitoring Frenquency: 2 years

Dredging Required: None

Min Dredge Target: -4.75 MLW

Number of Segments: 0

Dredge Length: 0 FT

Additional Work:

Nav. Score After

<u>Maintenance</u>

Current Completed

C

 \Longrightarrow

В

Maintenance Goal

Vessel Iransiting

Length: 24 ft A - Unrestricted

Beam: 9 ft

Draft: 3.5 ft

Meeting

A - Unrestricted

Maneuvering
A - Unrestricted

Work Status

Designed: Yes

Permitted: No

Mitigated: Not Confirmed

Funded: No

Anticipated Completion: TBD

49



Canal Group: 6 Subdivision: COUNTRY CLUB SHORES

Funding Category: Blue Cross Streets: Yawl Ln / Ketch Ln

Existing Conditions: -

Primary Usage: Mooring/Dockage

Density of Water Access: 90%

Noted Damage to Structures: No

Notable Exposures: Waves, Wind

Impediments: None

Avg Vessel Beam: 7 - 10 ft

Avg Vessel Draft: 2 - 4 ft

Mapped Seagrass: None

Mapped

Date of Last Field Assessment: 14-Mar-24

<u>Design Parameters</u>

Existing Permit Info

Permit Depth: -5 MLW

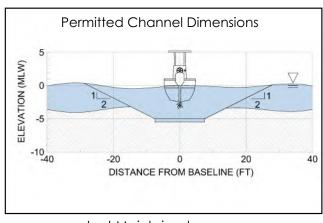
Permit Width: 15 FT

Placement Area: N/A

Existing Permits: FDEP: 58-01637883-001 / 41-0380753-001- El

Permit Expiration: 9/18/2025

Length of Canal: 893 ft



Last Maintained: xx-xxxx

Navigation Score -

<u>Canal Nav Score</u>		
Max with Current Design	Current Score	
A	Α	

Transiting: B - As expected

Meeting/Overtaking: C - local knowledge

Maneuvering/docking: D - Conditionally Restricted

Marker Density: None

Notes:

Survey Info

Survey Date	Volume	Survey Type
Mar 2024	386 cy	SB Profile
2019	681 cy	Est. from OPCC (Taylor)

*Volume presented represents total volume to permitted design. If no permitted design exists, volumes are based on maintenance plan below.

Limiting Depth at last Survey: -3.2 ft MLW at STA 7+50



Maintenance Plan

Maintained Width: 20 FT

Maintained Depth: -5.00 MLW

Monitoring Frenquency: 2 years

Dredging Required: None

Min Dredge Target: -4.75 MLW

Number of Segments: 0

Dredge Length: 0 FT

Additional Work:

Nav. Score After

Maintenance

Current

Completed

Α



Α

Maintenance Goal

Vessel

<u>Iransiting</u>

Length: 24 ft

A - Unrestricted

Beam: 9 ft

Draft: 3.5 ft

Meeting

B - As expected

Maneuvering
C - local knowledge

Work Status -

Designed: Yes

Permitted: Partially

Mitigated: Not Confirmed

Funded: No

Anticipated Completion: TBD

50



Canal Group: 6 Subdivision: COUNTRY CLUB SHORES

Funding Category: Blue Cross Streets: Ketch Ln / Schooner Ln

Existing Conditions: -

Primary Usage: Mooring/Dockage

Density of Water Access: 90%

Noted Damage to Structures: No

Notable Exposures: Waves, Wind

Impediments: None

Avg Vessel Beam: 7 - 10 ft

Avg Vessel Draft: 2 - 4 ft

Mapped Seagrass: None

Mapped

Date of Last Field Assessment: 14-Mar-24

<u>Design Parameters</u>

Existing Permit Info

Permit Depth: -5 MLW

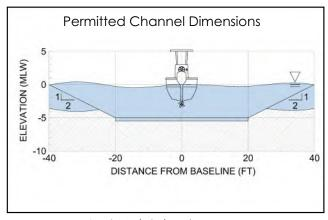
Permit Width: 40 FT

Placement Area: N/A

Existing Permits: FDEP: 58-01637883-002

Permit Expiration: 8/8/2007

Length of Canal: 829 ft



Last Maintained: xx-xxxx

Navigation Score -

Score
١.

Transiting: A - Unrestricted

Meeting/Overtaking: A - Unrestricted

Maneuvering/docking: A - Unrestricted

Marker Density: None

Notes:

Survey Info

Survey Date	Volume	Survey Type
Mar 2024	103 cy	SB Profile
2019	520 cy	Est. from OPCC (Taylor)

*Volume presented represents total volume to permitted design. If no permitted design exists, volumes are based on maintenance plan below.

Limiting Depth at last Survey: -4.6 ft MLW at STA 6+75



Maintenance Plan

Maintained Width: 20 FT

Maintained Depth: -5.00 MLW

Monitoring Frenquency: 2 years

Dredging Required: None

Min Dredge Target: -4.75 MLW

Number of Segments: 0

Dredge Length: 0 FT

Additonal Work:

Nav. Score After

<u>Maintenance</u>

Current

Completed

Α



Α

Maintenance Goal

Vessel

<u>Iransiting</u>

Length: 24 ft

A - Unrestricted

Beam: 9 ft

Draft: 3.5 ft

Meeting

A - Unrestricted

Maneuvering
A - Unrestricted

Work Status

Designed: Yes

Permitted: No

Mitigated: Not Confirmed

Funded: No

Anticipated Completion: TBD

5



Canal Group: 6 Subdivision: COUNTRY CLUB SHORES

Funding Category: Blue Cross Streets: Sloop Ln / Ketch Ln

Existing Conditions: -

Primary Usage: Mooring/Dockage

Density of Water Access: 90%

Noted Damage to Structures: No

Notable Exposures: Waves, Wind

Impediments: None

Avg Vessel Beam: 7 - 10 ft

Avg Vessel Draft: 2 - 4 ft

Mapped Seagrass: None

Mapped

Date of Last Field Assessment: 14-Mar-24

<u>Design Parameters</u>

Existing Permit Info

Permit Depth: -5 MLW


Permit Width: 40 FT

Placement Area: N/A

Existing Permits: FDEP: 58-01637883-001

Permit Expiration: 3/30/2005

Length of Canal: 728 ft



Last Maintained: xx-xxxx

Navigation Score -

Score
١.

Transiting: A - Unrestricted

Meeting/Overtaking: A - Unrestricted

Maneuvering/docking: A - Unrestricted

Marker Density: None

Notes:

Survey Info

Survey Date	Volume	Survey Type
Mar 2024	193 cy	SB Profile
2019	460 cy	Est. from OPCC (Taylor)

*Volume presented represents total volume to permitted design. If no permitted design exists, volumes are based on maintenance plan below.

Limiting Depth at last Survey: -4.4 ft MLW at STA 5+31



Maintenance Plan

Maintained Width: 20 FT

Maintained Depth: -5.00 MLW

Monitoring Frenquency: 2 years

Dredging Required: None

Min Dredge Target: -4.75 MLW

Number of Segments: 0

Dredge Length: 0 FT

Additional Work:

Nav. Score After

Maintenance

Current

Completed

Α

=>

Α

Maintenance Goal

Vessel

Iransiting

Length: 24 ft

A - Unrestricted

Beam: 9 ft

Draft: 3.5 ft

Meeting

A - Unrestricted

Maneuvering
A - Unrestricted

Work Status

Designed: Yes

Permitted: No

Mitigated: Not Confirmed

Funded: No

Anticipated Completion: TBD

52



Canal Group: 6 Subdivision: BAY HARBOUR APTS

Funding Category: Blue Cross Streets: Channel Lane

Existing Conditions: -

Primary Usage: Mooring/Dockage

Density of Water Access: 90%

Noted Damage to Structures: No

Notable Exposures: Waves, Wind

Impediments: None

Avg Vessel Beam: 7 - 10 ft

Avg Vessel Draft: 2 - 4 ft

Mapped Seagrass: None

Mapped

Date of Last Field Assessment: 14-Mar-24

<u>Design Parameters</u>

Existing Permit Info

Permit Depth: -5 MLW

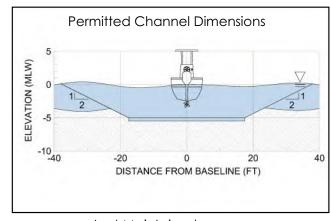
Permit Width: 35 FT

Placement Area: N/A

Existing Permits: USACE: 20000050

Permit Expiration: 7/20/2026

Length of Canal: 449 ft



Last Maintained: xx-xxxx

Navigation Score

<u>Canal Nav Score</u>		
Max with Current Design	Current Score	
В	C+	

Transiting: A - Unrestricted

Meeting/Overtaking: A - Unrestricted

Maneuvering/docking: A - Unrestricted

Marker Density: None


Notes:

Survey Info

Survey Date	Volume	Survey Type
Mar 2024	71 cy	SB Profile
2019	248 cy	Est. from OPCC (Taylor)

*Volume presented represents total volume to permitted design. If no permitted design exists, volumes are based on maintenance plan below.

Limiting Depth at last Survey: -6.3 ft MLW at STA 2+75



Maintenance Plan

Maintained Width: 35 FT

Maintained Depth: -5.00 MLW

Monitoring Frenquency: 2 years

Dredging Required: None

Min Dredge Target: -4.75 MLW

Number of Segments: 0

Dredge Length: 0 FT

Additonal Work:

Nav. Score After

<u>Maintenance</u>

Current

Completed

C+

=>

В

Maintenance Goal

<u>Vessel</u>

<u>Transiting</u>

Length: 24 ft

A - Unrestricted

Beam: 9 ft

Draft: 3.5 ft

Meeting

A - Unrestricted

Maneuvering
A - Unrestricted

Work Status

Designed: Yes

Permitted: No

Mitigated: Not Confirmed

Funded: No

Anticipated Completion: TBD

53



Canal Group: 6 Subdivision: BOATHOUSE ON LONGBOAT - Marina Slip

Funding Category: Blue Cross Streets: Sloop Ln / Channel Ln

Existing Conditions: -

Primary Usage: Mooring/Dockage

Density of Water Access: 90%

Noted Damage to Structures:

Notable Exposures: None

Impediments: None

Avg Vessel Beam: 7 - 10 ft

Avg Vessel Draft: 2 - 4 ft

Mapped Seagrass: None

Mapped

Date of Last Field Assessment: 14-Mar-24

<u>Design Parameters</u>

Existing Permit Info

Permit Depth: -5 MLW

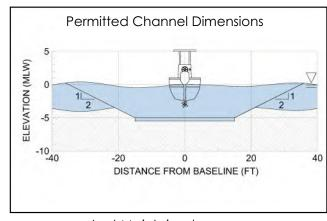
Permit Width: 30 FT

Placement Area: N/A

Existing Permits: USACE: 20000050

Permit Expiration: 7/20/2026

Length of Canal: 201 ft



Last Maintained: xx-xxxx

Navigation Score

<u>Canal Nav Score</u>		
Max with Current Design Current Scor		
C+	A-	

Transiting: B - As expected

Meeting/Overtaking: B - As expected

Maneuvering/docking: C - local knowledge

Marker Density:


Notes: Haul out slip for marina.

Survey Info

Survey Date	Volume	Survey Type
Mar 2024	19 cy	SB Profile
2019	71 cy	Est. from OPCC (Taylor)

*Volume presented represents total volume to permitted design. If no permitted design exists, volumes are based on maintenance plan below.

Limiting Depth at last Survey: -3.8 ft MLW at STA 0+10



Maintenance Plan

Maintained Width: 30 FT

Maintained Depth: -5.00 MLW

Monitoring Frenquency: 2 years

Dredging Required: None

Min Dredge Target: -4.75 MLW

Number of Segments: 0

Dredge Length: 0 FT

Additonal Work:

Nav. Score After

Maintenance

Current

Completed

Α-

 \Longrightarrow

Α

Maintenance Goal

Vessel

<u>Iransiting</u>

Length: 24 ft

A - Unrestricted

Beam: 9 ft

Draft: 3.5 ft

Meeting

B - As expected

Maneuvering
C - local knowledge

Work Status

Designed: Yes

Permitted: No

Mitigated: Not Confirmed

Funded: No

Anticipated Completion: TBD

54



Canal Group: 6 Subdivision: Halyard South to Sarasota Bay

Funding Category: Red Cross Streets:

Existing Conditions: -

Primary Usage: Mooring/Dockage, Transit

Density of Water Access: 10% Avg Vessel Draft: 4+ ft

Noted Damage to Structures: No Mapped Seagrass: None

Notable Exposures: Waves, Wind

Impediments: None

Date of Last Field Assessment: 14-Mar-24

<u>Design Parameters</u>

Existing Permit Info

Permit Depth: N/A

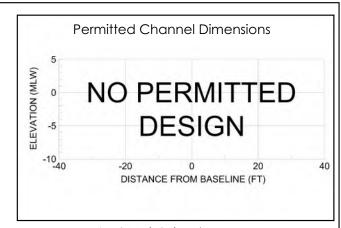
Permit Width: N/A

Placement Area: N/A

Existing Permits: No Permit History

Permit Expiration: N/A

Length of Canal: 6056 ft



Avg Vessel Beam: 10+ ft

Last Maintained: xx-xxxx

Navigation Score -

Canal Nav Score		
Max with Current Design Current Sco		
C+	D-	

Transiting: B - As expected

Meeting/Overtaking: C - local knowledge

Maneuvering/docking: D - Conditionally Restricted

Marker Density: Dense

Survey Info

Survey Date	Volume	Survey Type
Mar 2024	0 cy	SB Profile
2019	12,081 cy	Est. from OPCC (Taylor)

*Volume presented represents total volume to permitted design. If no permitted design exists, volumes are based on maintenance plan below.

Limiting Depth at last Survey: -7.6 ft MLW at STA 58+60

Notes: Channel baseline appears to end prior to federal channel



Maintenance Plan

Maintained Width: 40 FT

Maintained Depth: -6.00 MLW

Monitoring Frenquency: 2 years

Dredging Required: None

Min Dredge Target: -5.75 MLW

Number of Segments: 0

Dredge Length: 0 FT

Additional Work: Recommend extending maintained channel 300 ft to the south during

future project

Nav. Score After

Maintenance

Current

Completed

D-

 \Longrightarrow

C+

Maintenance Goal

Vessel

<u>Iransiting</u>

Length: 35 ft

B - As expected

Beam: 14 ft

Draft: 5.5 ft

Meeting

C - local knowledge

Maneuvering

D - Conditionally Restricted

Work Status

Designed: No

Permitted: No

Mitigated: Not Confirmed

Funded: No

Anticipated Completion: TBD

55



Canal Group: 7 Subdivision: LIGHTHOUSE POINT

Funding Category: Cross Streets: Lighthouse Point Drive

Blue/Red

Existing Conditions: -

Primary Usage: Mooring/Dockage, Recreation, Transit

Avg Vessel Beam: 7 - 10 ft

Density of Water Access: 30% Avg Vessel Draft: 2 - 4 ft

Noted Damage to Structures: No Mapped Seagrass: Yes

Notable Exposures: Current, Obstacle, Waves, Wind

Impediments: Seagrass, Shoal

Date of Last Field Assessment: 14-Mar-24

<u>Design Parameters</u>

Existing Permit Info

Permit Depth: -5 MLW

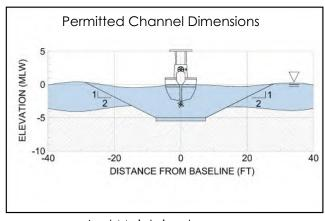
Permit Width: 15 FT

Placement Area: N/A

Existing Permits: FDEP: 41-0380753-001-EI

Permit Expiration: 9/18/2025

Length of Canal: 2329 ft



Last Maintained: xx-xxxx

Navigation Score

<u>Canal Nav Score</u>		
Max with Current Design Current Scor		
C+	D-	

Transiting: C - local knowledge

Meeting/Overtaking: D - Conditionally Restricted

Maneuvering/docking: F - Not Navigable

Marker Density: None

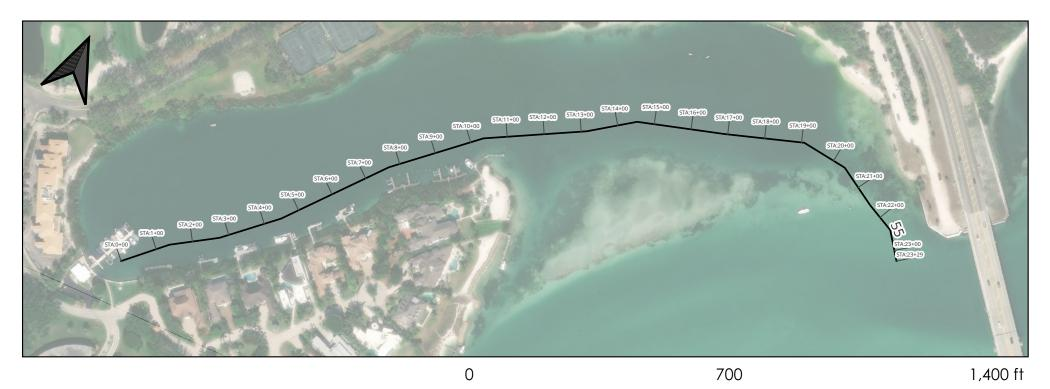
Notes: Significant seagrass observed

Survey Info

Survey Date	Volume	Survey Type
Mar 2024	176 cy	SB Profile
2019	5,814 cy	Est. from OPCC (Taylor)

*Volume presented represents total volume to permitted design. If no permitted design exists, volumes are based on maintenance plan below.

Limiting Depth at last Survey: -2.9 ft MLW at STA 21+34



Maintenance Plan

Maintained Width: 15 FT

Maintained Depth: -5.00 MLW

Monitoring Frenquency: 1 year

Dredging Required: Yes

Min Dredge Target: -4.75 MLW

Number of Segments: Determine during future

project

Dredge Length: Determine during future project

Additional Work: Recommend adding

navigational markers

Nav. Score After

Maintenance

Current

Completed

D-

 \Longrightarrow

C+

Maintenance Goal

Vessel

Iransiting

Length: 24 ft

B - As expected

Beam: 9 ft

Draft: 3.5 ft

Meeting

C - local knowledge

Maneuvering

D - Conditionally Restricted

Work Status

Designed: Yes

Permitted: Partially

Mitigated: Not Confirmed

Funded: No

Anticipated Completion: TBD

55A



Canal Group: 7 Subdivision: LIGHTHOUSE POINT

Funding Category: Green Cross Streets: Lighthouse Point Drive

Existing Conditions: -

Primary Usage: Mooring/Dockage, Recreation, Transit

Density of Water Access: 50%

Noted Damage to Structures: No

Notable Exposures: Current, Obstacle, Waves, Wind

Impediments: Seagrass, Shoal

Avg Vessel Beam: 7 - 10 ft

Avg Vessel Draft: 2 - 4 ft

Mapped Seagrass: Yes

Date of Last Field Assessment: 14-Mar-24

<u>Design Parameters</u>

Existing Permit Info

Permit Depth: -5 MLW

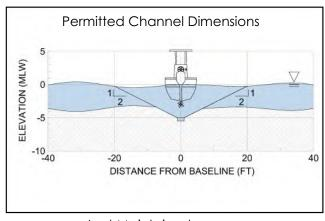
Permit Width: 2 FT

Placement Area: N/A

Existing Permits: FDEP: 41-0380753-001-EI

Permit Expiration: 9/18/2025

Length of Canal: 779 ft



Last Maintained: xx-xxxx

Navigation Score -

Canal Nav Score		
Max with Current Design	Current Score	
C+	D-	

Transiting: C - local knowledge

Meeting/Overtaking: D - Conditionally Restricted

Maneuvering/docking: D - Conditionally Restricted

Marker Density: Adequate

Notes:


Survey Info

Survey Date	Volume	Survey Type
Mar 2024	165 cy	SB Profile
2019	645 cy	Est. from OPCC (Taylor)

*Volume presented represents total volume to permitted design. If no permitted design exists, volumes are based on maintenance plan below.

Limiting Depth at last Survey: -1.2 ft MLW at STA 3+00

Canal 55A



Maintenance Plan

Maintained Width: 2 FT

Maintained Depth: -5.00 MLW

Monitoring Frenquency: 1 year

Dredging Required: Yes

Min Dredge Target: -4.75 MLW

Number of Segments: Determine during future

project

Dredge Length: Determine during future project

Additional Work: Look at alignment in the future,

possible widening

Nav. Score After

<u>Maintenance</u>

Current

Completed

D-

 \Longrightarrow

C+

Maintenance Goal

Vessel

<u>Iransiting</u>

Length: 24 ft

B - As expected

Beam: 9 ft

Draft: 3.5 ft

Meeting

C - local knowledge

Maneuvering

D - Conditionally Restricted

Work Status

Designed: Yes

Permitted: Partially

Mitigated: Not Confirmed

Funded: No

Anticipated Completion: TBD